INFORMATION TO USERS

This reproduction was made from a copy of a document sent to us for microfilming. While the most advanced technology has been used to photograph and reproduce this document, the quality of the reproduction is heavily dependent upon the quality of the material submitted.

The following explanation of techniques is provided to help clarify markings or notations which may appear on this reproduction.

- 1. The sign or "target" for pages apparently lacking from the document photographed is "Missing Page(s)". If it was possible to obtain the missing page(s) or section, they are spliced into the film along with adjacent pages. This may have necessitated cutting through an image and duplicating adjacent pages to assure complete continuity.
- 2. When an image on the film is obliterated with a round black mark, it is an indication of either blurred copy because of movement during exposure, duplicate copy, or copyrighted materials that should not have been filmed. For blurred pages, a good image of the page can be found in the adjacent frame. If copyrighted materials were deleted, a target note will appear listing the pages in the adjacent frame.
- 3. When a map, drawing or chart, etc., is part of the material being photographed, a definite method of "sectioning" the material has been followed. It is customary to begin filming at the upper left hand corner of a large sheet and to continue from left to right in equal sections with small overlaps. If necessary, sectioning is continued again-beginning below the first row and continuing on until complete.
- 4. For illustrations that cannot be satisfactorily reproduced by xerographic means, photographic prints can be purchased at additional cost and inserted into your xerographic copy. These prints are available upon request from the Dissertations Customer Services Department.
- 5. Some pages in any document may have indistinct print. In all cases the best available copy has been filmed.

University Microfilms International 300 N. Zeeb Road Ann Arbor, MI 48106

٠

•··

Order Number 1330213

Chattanooga's street-names: A reflection of the city's history

Larson, Georgina Spencer, M.A. Middle Tennessee State University, 1987

Copyright ©1987 by Larson, Georgina Spencer. All rights reserved.



PLEASE NOTE:

In all cases this material has been filmed in the best possible way from the available copy. Problems encountered with this document have been identified here with a check mark $_ \sqrt{}$.

- 1. Glossy photographs or pages _____
- 2. Colored illustrations, paper or print
- 3. Photographs with dark background _____
- 4. Illustrations are poor copy _____
- 5. Pages with black marks, not original copy _____
- 6. Print shows through as there is text on both sides of page_____
- 7. Indistinct, broken or small print on several pages
- 8. Print exceeds margin requirements
- 9. Tightly bound copy with print lost in spine
- 10. Computer printout pages with indistinct print
- 11. Page(s) ______ lacking when material received, and not available from school or author.
- 12. Page(s) ______ seem to be missing in numbering only as text follows.
- 13. Two pages numbered _____. Text follows.
- 14. Curling and wrinkled pages _____
- 15. Dissertation contains pages with print at a slant, filmed as received
- 16. Other_____

University Microfilms International

•

CHATTANOOGA'S STREET-NAMES: A REFLECTION OF THE CITY'S HISTORY

Georgina Spencer Larson

A thesis presented to the Graduate Faculty of Middle Tennessee State University in partial fulfillment of the requirements for the degree of Master of Arts

May 9, 1987

CHATTANOOGA'S STREET-NAMES:

A REFLECTION OF THE CITY'S HISTORY

APPROVED:

Graduate Committee:

Rajor Professor Professor Reader

Chairman of the Department of English

Dean of the Graduate School

Copyright by Georgina Spencer Larson All rights reserved May, 1987

ABSTRACT

CHATTANOOGA'S STREET-NAMES: A REFLECTION OF THE CITY'S HISTORY

by Georgina Spencer Larson

Chattanooga was settled primarily by legislators, lawyers, judges, and businessmen and not by backwoodsmen and adventurers. For this reason, the streets were given conservative rather than fanciful or extraordinary names. The landowners gave commemorative and possessive names to most of the city's streets. These street-names are a roster of the city's leading citizens, and a study of the origins of the few shift, incident, descriptive, and euphemistic names given to streets reveals information about businesses and residential areas in the city.

This study details the origins of a select group of Chattanooga's street-names and suggests reasons those names were chosen. A brief history of the city is given to put into perspective the great body of information an investigation of the street-names reveals. A succinct survey of the place-names in five areas in the United States is included to show that place-names reflect the flavor of the region and the individuality of the namers. This study

Georgina Spencer Larson

concludes with a lexicon that lists alphabetically a select group of Chattanooga's street-names and their origins and significance.

CONTENTS

				Page
LIST OF A	PPENDICES			iii
INTRODUCT	ION		•••••	· 1
Chapter				
I	INTRODUCTORY SUR OF PLACE-NAME SI TIVE AREAS OF TH	GNIFICANCE	IN FIVE REPI	RESENTA-
II	CHATTANOOGA'S ST OF THE CITY'S HI			
III	DICTIONARY OF A IN CHATTANOOGA			
APPENDICES	S			109
WORKS CIT	ED		•••••	114

LIST OF APPENDICES

Map	Pa	ıge
Α.	Present-day Map of Chattanooga1	.09
В.	839 Plat Map 1	10
с.	.871 Map of Chattanooga 1	11
D.	.885 Map of Chattanooga 1	12
E.	.928 Plat Map 1	13

•

.

INTRODUCTION

When my small daughter goes on trips with our family, she often asks "What is the name of this place?" She cannot give a definition of place, but unconsciously she understands the concept of place. In <u>Names on the Globe</u>, Stewart conceptualizes the term place, perhaps as my daughter feels but cannot express:

> A sense of place is older than man. A place . . is any area which an observing consciousness whether human or animal distinguishes or separates, by whatever means, from other areas. The boundaries may be precise or vague; they may be physical and concrete or mental and imaginary. A place may be a natural feature or a human construction. It may be a forking of streams, a grove of trees, a lake, a grave (3-4).

While my daughter may be too young to realize the significance of her question, the fact that she asks is significant in itself. Human beings have names for places because they have language. Names are part of language. As Stewart says, "though a place may be conceived as existing

· 1

in itself or standing in the consciousness of an animal, a place-name exists only with men, being a part of language... No tribe has ever been discovered so primitive as to be without names, both for people and for places" (<u>Names on the Globe</u> 4-5).

Man has named places since the Garden of Eden and continues with indefatigable zeal as Charlton Laird notes: "Adam's propensity for giving names to things continues" (<u>Miracle of Language</u> 84). One of the reasons that names fascinate man is that like the child he thinks he "knows" the place and feels, perhaps, he belongs there when he knows the name of the place or gives it a name. When the first settlers arrived in North America, they saw many nameless rivers, valleys, and mountains. To make the land their own, they named each body of water and natural formation. Then the settlers carved towns out of forests and named these towns. In the towns, the citizens gave streets and even buildings names which were significant to them.

The basic term for the study of place-names is onomastics. Onomastics offers many opportunities for students of place-names because the array of place-names is almost inexhaustible and namers are still zealously at work. In choosing a subject from the nearly unlimited supply of topics, students of onomastics may very well confine their investigations to an area which interests them. Many onomasticians begin a particular work because the place-names of an area fascinate them. According to Stewart, that is reason enough: "By and large, the justification of the study of place-names lies in itself--that is, in the satisfaction of our own curiosity about the names and the process of naming" (<u>Names on the</u> Globe 370).

The Greek term onomastic was used in literature as early as 1609. At that time it referred to a lexicographer or vocabularist. In his <u>Dictionary</u>, Samuel Johnson described the laboring lexicographer as a "harmless drudge that busies himself in tracing the original and detailing the significance of words." Not until 1716 did the term onomastic refer broadly in literature to names and naming. In the last two hundred and seventy years, it has become a recognized field of study with the sub-category toponymy referring specifically to place-names.

In this study, I confine myself to the street-names in my hometown, Chattanooga, Tennessee. I begin my study with a brief discussion of the place-names in the various regions of the United States, in particular the street-names, to show that in each one, the namers chose names significant and appropriate to them. In the secon chapter, I examine the origins of the street-names in Chattanooga, showing that they, too, bear appropriate names which reflect and refer to the city's past and its influential citizens. The third chapter is a dictionary which

Chapter I

INTRODUCTORY SURVEY OF ONOMASTICS AND SYNOPSIS OF PLACE-NAME SIGNIFICANCE IN FIVE REPRESENTATIVE AREAS OF THE UNITED STATES

I. Introduction

A significant fact that the student of onomastics gleans from studying and researching is that each county, borough, or city (and sometimes each portion of a city) has its own unique set of place-names. Whether its place-names are the personal names of settlers and influential citizens or names sparked by events in the area or by its topography, they reflect the individuality and flavor of the area which gave birth to them.

II. Survey of an Introduction to Onomastics

European scholars who studied place-names in the early part of the twentieth century had an advantage over American students of onomastics because the European studies had long traditions behind them. At that time American onomastics was in its infancy. A few works of onomastics were written in the United States in the nineteenth century.

Dr. J. Hammond Trumbull published <u>Composition of Indian</u> <u>Geographical Names</u> in 1870, and William H. Whitmore published <u>On the Origin of the Names in Massachusetts</u> in 1873 (Stewart, <u>Names on the Land</u> 333). However, America did not have a journal devoted to place-name study until 1951 when <u>Names</u>, the publication of the American Name Society was begun (Bryant). Between the time of the nineteenth-century publications and the beginning of the scholarship of the American Name Society, American onomasticians were gathering data and collecting place-names. Probably the scholar who collected and studied the greatest body of information in this period was George R. Stewart. In 1946, he published the scholarly, thoroughly researched book, <u>Names on the</u> <u>Land</u>, in which he analyzed naming patterns in the United States.

In 1954, Stewart proposed a set of categories for classifying place-names that has been used and adapted by many scholars since (Stewart "A Classification"). Although a few scholars coin new terms in their discussions of placenames, most American onomasticians adopt the nine classes of place-names which Stewart postulated. Because I have used Stewart's terms (usually considered the standard classifications) in my discussion of Chattanooga's street-names, an explanation of his classification is included. His nine classes of names are descriptive, possessive, incident, commemorative, euphemistic, manufactured, shift, folk, and mistakes.

Descriptive names. A place-name in this category 1. is one "that originates from some permanent or semi-permanent quality of the place itself" (Stewart, "A Classification" 2). Someone who sees this place for the first time is able to recognize the reason the name was In most instances, that reason is based on a chosen. characteristic of the place recognizable by one of the senses, most often sight. Two streets in Chattanooga given descriptive names are <u>Hill</u> Street and <u>River</u> Street. The reason these names were chosen are easily recognizable. Hill Street is on the side of Cameron Hill and River Street is close to the Tennessee River. Frequently, however, the recognizable characteristic is apparent only part of the time or at only one point. For example, Market Street in Chattanooga was probably named because it led to the wharf where farmers and traders once marketed their goods. Another example is the Rio Grande which is neither wide nor "grand" during much of its course. As Stewart notes, the river's not-so-true description is not a false one; rather it probably originated before anyone explored the entire course of the river.

Because descriptive names comprise such a large class, they are divided into three categories: pure descriptive, associative descriptive, and relative descriptive. Name: which are classified as pure descriptive are, as the name of the category indicates, the most obviously descriptive. They specify a characteristic inextricably linked to the

object named. Long Island, Stone Mountain, and Echo Rock are three examples. Place-names categorized as associative descriptive originate from a trait only loosely linked with the object named. A place may be named Onion Bottom, for example, because of the abundance of wild onions growing in the area. Associative descriptive names can become inappropriate when the area changes and the object or quality for which the place was named no longer exists. A body of water named Bridge Creek would become a misnomer if the bridge decayed and fell down or was destroyed. The third sub-category of descriptive names contains place-names which are termed relative descriptive. As the category's name suggests, place-names which fall into this category identify the relationship of the place to something else. For example, the name Lake Superior indicates that some quality of the lake has been compared to a similar quality of another body of water. The name Igou Ferry Road indicates that the road leads to a ferry either owned or operated by someone named Igou. Stewart suggests that although relative desciptive names can be misnomers, they should still be classified as a subcatergory of descriptive names because they are usually considered descriptive even if the object for which they were named no longer exists.

2. Possessive names. Stewart notes that the place-names categorized in this class have been given "because of the feeling that some person or group of persons owned that particular place" (Stewart, "A Classification"

4). The "ownership," he notes, might be the "mere residence of a squatter" or even the "mere right of discovery" (Stewart, "A Classification" 4). Most possessive names are personal names distinguished by the possessive case such as Culp's Hill or <u>Bird's Mill</u> Road; some possessive names such as <u>Lupton</u> Drive or <u>Ruohs</u> Street are not written in the possessive case. Many possessive names are ethnic names such as <u>Mohawk</u> River or <u>Shawnee</u> Trail.

3. Incident names. Unlike descriptive names which record a permanent, easily identifiable quality of a place, incident names refer to a temporary characteristic of a place. Many places with animal names such as Possum Hollow or Lizard Lick are included in this category. Although the name might indicate that the particular animal is plentiful, it often only refers to an instance when the animal was encountered there. Some incident names lend themselves to tall tales and folklore. Stewart notes, for example, that a "certain Mad River . . . is a comparatively gentle stream; it was so named because a man once lost his temper there" (Stewart, "A Classification" 5). Many names such as Hat Creek where a man may have lost his hat or Moonlight Ridge where a young couple may have strolled in the moonlight suggest the incidents which gave them their names. A few incident names record the particular day that an event happened. Independence Rock, Stewart notes, "was named because some early travelers celebrated the Fourth of July there" (Stewart, "A Classification" 5).

4. Commemorative names. Place-names in this category often honor famous men whether actual, legendary, or mythological. Presidents of the United States are honored repeatedly in America in the names of states (Washington), cities (Lincoln, Nebraska; Washington, D. C.); and in streets in those cities. The streets in a city may also be named for men who have had a profound effect upon the city. Legendary and mythological names are also common in the United States. Americans admire classical Greece and have named places for Lysander and for Athens. They have also frequently used the names of legendary characters such as Hector and Ulysses and of mythological places such as the Elysian Fields. As a result, commemorative names constitute a large portion of the place-names in the United States.

The simple use of an old name in a new place does not necessarily make the name commemorative, however. A body of water in Vermont, for example, was not named in commemoration of the Caspian Sea but because "its outline resembles that of the Caspian Sea" (Stewart, "A Classification" 6). The name is descriptive, not commemorative. In Chattanooga, <u>Harrison</u> Street, bore the name of Hamilton County's original county seat, Harrison, Tennessee. However, the street did not commemorate the county seat. The street was named <u>Harrison</u> because it led to the city of Harrison. Thus, the street name is descriptive, not commemorative. In other instances, a place-name is simply transferred from one place to another and is considered a transfer name, not a

commemorative name. The name of <u>Elyria</u> Street in Chattanooga is a transfer name. It was named by the owner of the property, a man from Elyria, Ohio. Stewart notes that the name Cambridge was used repeatedly in the United States. It was transferred from England to Maryland to Ohio. A transfer name can be commemorative but it does not have to be.

Euphemistic names. Only a few places in America 5. have euphemistic names. These names do not describe a characteristic of a place that is present when the place is Rather, they describe a quality that the namer hopes named. is present at some future time. As Stewart notes, the namer of Homeland may have bestowed the name before "anyone established a home there" (Stewart, "A Classification" 8). The name may represent a wish or a plan the namer has for the place. A real estate developer, for example, may choose a commercially appealing name such as Paradise for a residential area because he wants the name to imbue a quality or an ideal which he hopes the development will someday attain. Even a name like Athens, Stewart indicates, can be chosen for "the idealistic or symbolic quality that is . . . associated with euphemistic naming" (Stewart, "A Classification" 8). The namer could have bestowed the name Athens on an infant town, hoping it would become a center of education like its namesake.

6. Manufactured names. A small class of place-names, manufactured names are formed from names which are

reconstructed to form new words. Sometimes sounds or letters are recombined to make a new name. <u>Saybrook</u>, Connecticut, for example, was formed from the combination of the names of Lord Say and Lord Brook. <u>Somerange</u> came from the two-word name <u>Summer Range</u>. The very interesting name <u>Michillinda</u> came from the abbreviations for the states of Michigan, Illinois, and Indiana with an extra <u>a</u> at the end. Occasionally, names are spelled backwards to form a new name such as <u>Tesnus</u> from Sunset. The names classified in this category comprise only a small number of place-names in the United States.

7. Shift names. Unlike transfer names which are wholly borrowed from another place, shift names involve the shifting of one specific such as <u>White</u> from one generic such as mountain to one or more generics. (In onomastics the terms specific and generic refer to the parts of a place-name. For example, in a street named <u>McCallie</u> Avenue, <u>McCallie</u> would be the specific, and Avenue would be the generic.) Thus, from <u>White</u> Mountain may come <u>White</u> Lake, <u>White</u> River, or <u>Whiteville</u>, even though none of them are actually white.

8. Folk etymologies. Stewart notes that names classified in this category are non-English names which have been transformed into recognizable English forms. The names often look completely new. For example, <u>Purgatoire</u> becomes <u>Picketwire</u> and <u>Cayo Hueso</u> becomes <u>Key West</u>. Sometimes, as Stewart suggests, folk etymology can also be a

kind of "punning or verbal play" (Stewart, "A Classification" 10). He argues that in numerous instances the changing of the name is done with a humorous motive. Two instances he notes are the changing of <u>Ypres</u> to <u>Wipers</u> and the changing of <u>L'eau Froide</u> to <u>Low Freight</u>. Stewart attests that these two are "eye-pun[s]" and "may well have been the work of a wholly conscious humorist" (Stewart, "A Classification" 10). Most of the time, however, names which have undergone folk etymologies are simply changed to a more recognizable English form.

9. Mistake names. A small class, mistake names are place-names which have undergone spelling changes. The change may be a simple omission of a letter in a name such as <u>Plaski</u>, Texas instead of the longer Pu<u>laski</u>. The mistake may also be the substitution of a letter such as Tolo, Oregon instead of Yolo. The mistake can make a much greater difference, however. For example, LaMoille River in Vermont was originally named La Mouette, but was changed when a map maker forgot to cross his t's. Again, Stewart notes that if a mistranslation of a name from one language to another results in a name with an entirely new meaning, then the new name must be considered just that -- a new name -- and not a mistake name. He concludes, though, that most mistake names lead the careful researcher back to the original name and are not complete mistranslations.

Sometimes place-names involve more than one of the categories. A name such as <u>Rattlesnake</u> Lake can be

classified as a descriptive-incident name. The name may have been given originally because a man killed a rattlesnake there. Yet, the name may be descriptive because it is the location of a den of rattlesnakes. A name may also be termed incident-possessive. Stewart notes that these types of names were frequently given in frontier times. For example, if a man lives beside a nameless stream and then is killed by Indians, his companions might give the body of water his name. Whether the name should be termed an incident or a possessive name is often difficult to determine in such cases. Stewart notes that this kind of border-line case can be found between most of the classes of place-names.

This brief survey of Stewart's classifications of place-names will acquaint the reader with the basic terms of onomastics. I have placed the street-names in Chattanooga into the categories which Stewart has outlined and described.

III. Sample Analysis

While places in many towns have possessive names such as <u>Williams</u> Island or descriptive names such as <u>Market</u> or <u>Hill</u> Street, the method of inclusion in each town makes these names linguistically significant. A rudimentary and perhaps inchoate examination of a representative area from each general region of the county will show that the place-

names of areas reflect the interest and priority of its settlers. Therefore, representative areas from five regions of the country--(northern, southern, central, eastern, and western)--are included. The information used in the brief discussion of each area comes from journal articles published in <u>Names</u> and <u>American Speech</u>.

A. Philadelphia, Pennsylvania, was the first American city to have numerical and arboreal street-names. In 1682, William Penn gave numerical names to the streets running east and west between the Delaware and Schuylkill Rivers. He named the north and south cross-streets for trees native to the area. The first arboreal names he chose were <u>Cedar</u>, <u>Pine</u>, <u>Spruce</u>, <u>Walnut</u>, <u>Chestnut</u>, <u>Mulberry</u>, and <u>Sassafras</u> (Schawacker 42; Pillsbury 217). Philadelphia's simple system of street-names was copied by developers of cities all over the United States, including Chattanooga.

B. Athens, Georgia, the site of the University of Georgia, is located in the northeastern part of the state. The original 46 streets in the town were named by a committee appointed by the city council; they were not named at random, as streets in many cities were. A number of the street-names commemorate early settlers. <u>Mitchell</u> and <u>Newton</u> were named for the early businessmen, William Mitchell and Elizur Newton. Because the University's history and that of the city are closely linked, several street-names memorialize people associated with the school. For example, a street was named for Abraham Baldwin, the

first president of the University of Georgia. Another street named <u>Billups</u> commemorated Billups Tavern, where a committee met in 1801 to select a site for the University. Even one of the first graduates of the University, Augustine Clayton, is commemorated in <u>Clayton</u> Street (Algeo 80-95). Because the names selected by the committee were those of influential persons associated with either the town or university, each of the original street-names is inextricably linked to the history of the city.

The street-names of Denver, Colorado, reflect С. Denver's individuality. Although some of the streets follow Philadelphia's pattern and are numbered, the intersecting streets are uniquely Denver's. Instead of being named for trees like Philadelphia's cross-streets, the cross-streets in the older part of Denver were given directional, descriptive, and commerorative names. Ferry, extending to the site of an old ferry, is directional and Cherry, beside Cherry Creek, on whose banks wild cherry trees grow, is descriptive. Two of the city's streets given commemorative names on the original town plat are Cheyenne and Arapahoe. They are named for the Indian tribes which at one time claimed the title to the land of the town site. Each of the cross-streets, in the older portion of Denver, reflects some aspect of the city's history (Davidson 46-50).

D. In New England, the place-names reflect the area's colonial past, reflecting the region's close ties with

England and its involvement in the American Revolution. New England settlers, most of whom left beloved homes in England, transferred many names of British towns to In fact, thirty-five percent of the New England America. place-names given before 1860 were transfer names from Eng-Directly under the rule of Britain, provincial govland. ernors in New England towns used honorific names to flatter kings and noblemen in London. The name Charlestown was used in Rhode Island, New Hampshire, Maine, and Vermont. Jamestown was used in Rhode Island and Georgetown was used in Maine. The nobility were also honored in the names of early New England towns. Walpole, Massachusetts, for example, commemorated Sir Robert Walpole. Two noblemen, Lord Say and Lord Brook, are commemorated in the name of Saybrook, Connecticut. After the American Revolution, heroes of the war were frequently honored in the names of New England towns. As early as 1776, John Hancock and George Washington were commemorated in the names of Hancock, Massachusetts and Washington, New Hampshire. After the Revolution, placenames became increasingly "American"; towns were named frequently for prominent local or national citizens (Leighly 155-166).

E. Another city whose place-names reflect the life and culture of the area is Palo Alto, California, the home of Stanford University. It street-names are, for the most part, not commonly-used names. Of the 127 streets, almost one-fourth bear the names of literary figures such as

Addison, Bryant, Kingsley, Lowell, and Poe. Even some of the streets given arboreal names are less common names such as <u>Olive</u>, <u>Palm</u>, and <u>Sequoia</u>. In addition, 17 streets are named for other colleges and universities, including Amherst, Cornell, Harvard, and Oxford. The street-names of Palo-Alto reflect the academic climate of the home of the respected Stanford University (Jones 273-276).

The survey of onomastics in this chapter acquaints the reader with the basic terms of onomastics used in the main chapter. Even a cursory glance at the place-names in various regions of the country indicates that each area has its own unique set of place-names. Whether the place-names of an area commemorate its citizens, describe its terrain, or reflect its early ties to England, they spring from the experiences and priorites of the namers. As the main chapter will show, this fact has proven true in the study of street-names in Chattanooga.

CHAPTER II

CHATTANOOGA'S STREET-NAMES:

THE "WHO'S WHO" OF THE CITY'S HISTORY

A cursory look at a map of Chattanooga reveals that the streets west of Missionary Ridge are not as winding and haphazard as those east of the Ridge. Although some of the streets in the downtown area are crooked and many do not form symmetrical blocks, they do appear to follow a pattern. Upon closer scrutiny, it is obvious that a section comprised of only nineteen streets, lies at an angle to the remainder of the city. Juxtaposed to the asymmetrical blocks and sometimes crooked streets of most of the downtown area, this neatly laid-out section next to the river at the north end of town seems peculiar. Indeed, on an early map of the city this section with its uniform First through Ninth Streets and its evenly-spaced cross streets named primarily for trees looks out of place. This well-ordered parcel formed the major part of the city until the Civil War. Although about a dozen other streets existed, most were very short residential ones, containing only one or two houses. Unfortunately, the reason the original town was laid out at an angle different from that of the rest of the city could

not be determined conclusively. Apparently, though, the surveyor Joseph Patty, whom the city hired in 1838 to lay out the streets, used the wharf at the end of what became <u>Market</u> Street as a point of reference (<u>History of Tennessee</u> 856). He must have then laid out the other streets either parallel or perpendicular to <u>Market</u>. Apparently, later surveyors and land developers laid out the other city streets according to the township and section lines on the maps authorized by the State of Tennessee for the Ocoee Land District, of which Chattanooga was a part.

About twenty years after the founding of the city, a decade before the Civil War, the boundaries were extended to what is now <u>Twenty Third</u> Street on the south and <u>Baldwin</u> on the east. After the war the town grew so quickly that in 1869 the city council extended the city limits to include the land from the Tennessee River on the north to the present-day <u>Twenty-Eighth</u> Street on the south and from the middle of the Tennessee River on the west to what is now <u>Central</u> Avenue on the east (Hooke).

As the streets in the expanded city were laid out, the developers largely ignored not only the angle of the streets in the original town but also the previous system of naming. Although a few of the new north and south streets were given arboreal names and several extensions of the east and west streets were known by numerical names, most of the new streets were given commemorative and possessive names. This naming process was not new to the area, however,

because the dozen or so streets which were laid out outside the original town before the Civil War were, for the most part, named for the owner of the property or one of his relatives. The post-war namers merely continued the trend begun in the early days of the town's history. Even though streets outside the turn-of-the-century city limits bear the names of some of Chattanooga's most influential citizens, a study of the personal names given to the streets within those limits reveals a significant roster of many of the people who established Chattanooga and of those who resettled the city after the war. There are, as a result, more commemorative and possessive names within the early city limits than there are transfer, incident, descriptive, and euphemistic names.

The study and discussion of these names are hampered, however, because the city officials have renamed scores of the city's streets through the years. By-and-large, they sought to make the street-names conform to the pattern of those in the original town. For example, the first street to the south of the original town, which was first named <u>Leonard</u>, was later renamed <u>Tenth</u>. Such streets as <u>Louisa</u> and <u>Catherine</u> were renamed <u>Sixteenth</u> and <u>Seventeenth</u> Streets respectively. In addition, officials changed the commemorative and possessive names of the eastern extensions of <u>Third</u> through <u>Ninth</u> Streets to numerical names. To make matters even more complicated, some of the older Chattanooga streets such as <u>A</u>, <u>B</u>, <u>C</u>, <u>D</u>, and <u>E</u> were later given commemorative names. <u>A</u> Street became an extension of the already existing <u>Lindsay</u> Street, and <u>B</u> and <u>C</u> Streets became <u>Houston and Douglas</u> (see dictionary for details).

To put into perspective the information which an investigaion of Chattanooga's street-names reveals, a preliminary word about the history of the city is included.

The organization of the town was authorized by the State of Tennessee in 1837. The townspeople voted to name their new town Chattanooga in the summer of 1838 (Govan and Livingood, <u>The Chattanooga</u> 105, 108). Chattanooga is an Indian name which means "Rock-rising-to-a-point" (Stewart, American Place-Names 88). That the citizens chose an Indian name seems appropriate, because before the Cherokee Removal began in the area in March of 1837, much of the land of the future city was owned by the Cherokee nation. The Indians farmed and lived in log cabins; the affluent owned pianos and violins. The Indian women washed clothes beside the white women who lived near them at Ross's Landing as the area was known. John Ross, who established the landing as a trading post, was an intelligent, well-educated man. He was one-quarter Cherokee and became a highly respected Cherokee Chief. He fought the Cherokee Removal in Washington, D. C., but finally acquiesced, and in 1838 he went with the last party to leave the landing he had established. Not long before he left, the name of the embryonic town was changed from <u>Ross's Landing</u> to <u>Chattanooga</u> (Wilson 15-18).

Only one street in the city bears the name of a Cherokee, <u>Cowart</u> Street. Now in one of the run-down districts, <u>Cowart</u> was named for Thomas Cowart, a member of the Cherokee National Council. Although little is known about Thomas Cowart, we do know that his mother was Cherokee and his father, John Cowart, was a well-respected man who was elected to the legislature. Thomas Cowart served as one of the representatives for the Cherokees in Washington, D. C., in the 1880's (Brown "These Men").

During the Cherokee Removal, the land which would become <u>Chattanooga</u> and its suburbs was surveyed and mapped as part of the Ocoee Land District. After the occupants of the land registered their property, the remaining area was sold to the public. Several streets bear the names of people who bought land during the early days of the city; these people were among those who established the infant town out of a wilderness.

Lindsay Street, the first street to the east of the original town, was named for Colonel William Lindsay, an officer of the Cherokee Removal, who purchased the property which the street crosses. Lindsay died within two months after buying the 104 acres of land in January of 1839 (Deed <u>Book D</u> 36), but he and his wife had lived in Chattanooga prior to making the purchase (Wilson 16). Although Lindsay is not noted in local histories as a founding father of the town, he certainly could have been. Because he moved to the Landing in May of 1837--a full year before the town was

named Chattanooga--he may have attended some of the early town meetings which were held periodically in a log schoolhouse near Georgia Avenue (Govan and Livingood, The Chattanooga 107). Records do not clearly indicate that Lindsay left Ross's Landing when he was relieved of his command of the soldiers involved in the Removal in May of 1838. Therefore, he might have attended the community meeting in the summer of 1838 when the name was chosen for the town. Another indication of his importance is that Mellish Motte, one of his sons, is memorialized in a street. Motte was the original name of East Fourth Street. The final e was later dropped and the name spelled Mott, probably by a spelling error. The date the street was named is not known. That it was named by 1856 is certain, however, because it is mentioned in the Deed Books in a document discussing the division of Colonel Lindsay's property among his heirs (Deed Book 11: 431).

Another street mentioned in <u>Deed Book</u> 11 is <u>Caroline</u>. The relatives and descendents of Caroline Lenoir Ramsey, whom <u>Caroline</u> Street was named for, have had an enormous impact on Chattanooga. Caroline's brother was Albert Lenoir who named the street for her during the period he exercised the power of attorney over the Lindsay estate. <u>Caroline</u> was the southern border of the property. Besides overseeing the deceased Colonel Lindsay's land, Lenoir owned property in Chattanooga. He is most widely remembered, though, for surveying the tiny town in 1839 and drawing the first plat of its streets. He also served as one of the first commissioners of the newly created city in the late 1830's. One of his fellow commissioners was Reynolds Ramsey, Caroline's husband. Caroline Lenoir Ramsey's great neice was Sarah Avery Key who married Zeboim Cartter Patten (Wilson 307). The Patten family's influence in Chattanooga has been extensive especially through their companies, two of which are Chattanooga Medicine (now Chattem) and the Volunteer State Life Insurance Company.

Only one early resident has seven streets named for members of his family, Captain John G. Glass. Records indicate the family suffered several tragedies during the Civil War (see dictionary for further details). Although an obscure founder of the city, Glass must certainly be included in the roster of founders because he moved to the area even before John P. Long and Isaac Baldwin, who are usually considered among the first white settlers at Ross's Landing. Captain Glass, his wife, and their four-year-old daughter Sidney arrived at the Landing in 1835 ("In Ye Good Olden Time"). When the Cherokee lands were sold after the Removal, Glass bought large tracts in what became South and East Chattanooga. The seven streets named for members of his family--Louise, Catherine, Henry, John, Aiken, Ann, Sidney--cross the South Chattanooga property; Glass Street in East Chattanooga also commemorates the early settler ("Death of a Pioneer").

Another of the city's founders, John P. Long, was one of the best known settlers at Ross's Landing, although he was not the first settler there. Long Street, which commemorates him, is one of the few streets which have not been renamed. Long moved to Ross's Landing in 1836 from Rhea County. He opened a general store, a portion of which he later used as the first post office at the landing. He became Chattanooga's first postmaster. Long was also chosen as a commissioner to represent the occupants of the Landing when they purchased the land they had been living on when the Chattanooga area became part of the Ocoee Land District. After registering the claims of the town's new citizens, Long and the other commissioners served as a temporary city They hired the surveyors and later the workmen council. needed to clear property near the Landing to make a town. Long became a highly respected citizen who diligently sought to nurture Chattanooga's growth. He and other influential men worked hard to get the Western and Atlantic Railroad into Chattanooga (Govan and Livingood, The Chattanooga 100, 103-04, 110, 127).

An early physician and landowner in the city, Dr. Joseph Strong Gillespie, is commemorated in <u>Gillespie</u> Street which was later renamed <u>Eleventh</u> Street (Hale and Merritt 8: 2336, 2341) (see dictionary for further information). After Dr. Gillespie moved to Chattanooga from Kentucky, he became the partner of the city's first physician Dr. Milo Smith (the man who had suggested the arboreal theme for the streets in the original town) (Livingood, <u>A History</u> 108). In addition to being an admired physician, Gillespie became even more intrinsically involved in the town when he married Penelope Porter Whiteside, a daughter of Colonel James A. Whiteside, who was a wealthy landowner. One of Dr. Gillespie's daughters, Anna Penelope, married John A. Hooke, a member of the locally famous Hooke family.

Of the people who settled in Chattanooga soon after it officially became a city, the Montgomery, McCallie, and Hooke families became the best remembered. All three had streets named for them. Benjamin Rush Montgomery, a successful lawyer from Pikeville, Tennessee, was enthusiastic about the future he foresaw for his adopted hometown. Local historians often refer to him as the most avid supporter of Chattanooga's commerical potential. The writer of the city's first directory claims that Montgomery frequently and publicly proclaimed Chattanooga "the funnel of the universe" (Parham 6). The early settler thought that the new town was destined to be the trade center not only for the United States but also for the world. He based his supposition on Chattanooga's being the passageway through which people and products would have to travel between the surrounding mountains. The Montgomerys owned a successful boarding house. Interestingly, local historians note that Mrs. Montgomery's cooking was so outstanding that her guests

referred to the street in front of the establishment as <u>Montgomery</u> (Wiltse, <u>History II</u>: 28, 40).

Named in a similar way, McCallie Avenue memorializes another well-known family, whose descendents are still much involved in the affairs of the city. According to local historians, travellers from the Brainerd Mission who used what is now McCallie Avenue named it because the McCallie's large frame house, sitting on twenty-five acres of land, was an impressive sight (Wilson 29). The McCallie family has been an inextricable and influential element of Chattanooga's society since Thomas and Mary Hooke McCallie arrived in the city in 1841. Their son, the Reverend Thomas H. McCallie, pastored what is now First Presbyterian Church. He married the daughter of Spencer Jarnigan, who served as a United States Senator while James K. Polk was in office ("In Ye Good Olden Time"). Mrs. McCallie (mother of the Reverend McCallie) was the sister of John and Robert Hooke. who became wealthy and powerful Chattanoogans before the Civil War. At the opposite end of McCallie Avenue, from where the original family home was located, stands the McCallie School, which has been a respected college preparatory school for many years. The McCallie descendents still oversee the school.

In addition to the Montgomery and McCallie families, the Hookes became important citizens of this fast-growing settlement. Two brothers, Robert McGinley and John A. Hooke, moved to Chattanooga in the late 1830's (Allen,

"Leaves . . . Hooke"). Both brothers were involved in the Cherokee Removal. Robert Hooke later became a justice of the peace and served as the city's first treasurer (Wilson 57). His brother John, an attorney, set up a law firm and later became a judge as well as a wealthy landowner and a major stockholder in the Nashville and Chattanooga Railroad (Wilson 56). An interesting fact about this family is that during the Civil War, Judge Hooke's household fled Chattanooga and lived on a railroad car for over a year (Diary 7, 14). Besides being prominent citizens in their own right, the Hookes became relatives by marriage to the notable Whiteside and Johnson families. They also had ties to the Cleage, Van Dyke, and Ochs families; the latter still control The Chattanooga Times and The New York Times (see dictionary for more information).

Few men who purchased property when land in the Ocoee Distric was first offered for sale had as much collective and individual influence on the future of the city as Ker Boyce, Farish Carter, Tomlinson Fort, Samuel Williams, James A. Whiteside, and Zachariah B. Hargrove. These men formed land syndicates in order to purchase vast tracts of the former Cherokee lands. All six of these men except Hargrove were memorialized in street-names. Hargrove was not as involved in the affairs in Chattanooga as the other men because he was in ill health (Hargrove).

<u>Williams</u> Street, which is now in a run-down part of the city, was named for Samuel Williams. The colorful Williams'

family became influential figures in the city's history. Samuel Williams came to Hamilton County in the 1820's with his father and three brothers (Govan and Livingood, The Chattanooga 110). He purchased an enormous amount of property around Chattanooga. Besides owning an island a short distance from the city, he owned property at the foot of Signal Mountain as well as large tracts of land around the town. Mrs. Williams became well-known for walking five miles to the headquarters of General Wilder to ask for some rations for her family during the Federal occupation of Chattanooga (Wilson 98). The Williamses lost a great deal of land after the war until Mrs. Williams travelled to Washington, D. C. and persuaded President Andrew Johnson to give her a letter stating that anyone seizing the family's property would be held accountable to the president himself (Heiner IV: 80). The other member of the early land syndicates who lived in Chattanooga was James A. Whiteside. South Broad Street was named Whiteside until 1926 and commemorated the landowner and railroad promoter. Like Benjamin Rush Montgomery, Whiteside was an attorney from Pikeville, Tennessee. Unlike Montgomery, who owned moderate acreage in the city, Whiteside purchased an astounding amount of land. He owned property in the city as well as many acres on Lookout Mountain, including the entire point which is now some of the most expensive real estate on the mountain. In addition, he owned much of Cameron Hill. In

fact, Cameron Hill is named for James Cameron, the artist to whom Whiteside gave a major portion of the hill (see dictionary for details). Three streets in the city which crossed some of the Whiteside's holdings were named for his daughters, <u>Florence</u>, <u>Helen</u>, and <u>Penelope</u>. These streets located southwest of the original town memorialized the women they were named for and their family for many years.

Colonel Whiteside developed and sold only a few tracts of his land. The construction of the Lookout Mountain Hotel, which opened in the summer of 1857, was one of his most impressive developments. The buildings of the summer resort included a grand main building surrounded by cottages. He and the other incorporators of the hotel had also built a toll road up the mountain four years earlier (Govan and Livingood, The Chattanooga 155). One of the few tracts that Colonel Whiteside sold included property southeast of the original town. That area was purchased by the East Tennessee Iron Manufacturing Company (Deed Book 13:382). Interestingly, Colonel Whiteside was one of the incorporators of the company and became president of the local division. Two of the incorporators were men Colonel Whiteside had been partners with a decade earlier in land speculation: Ker Boyce and Farish Carter. Two of the others, George Crawford, a former governor of Georgia, and John P. King, a bank president and United States Senator, were influential Georgians (Govan and Livingood, The Chattanooga 164-65, Acts of Tennessee 1847-8, 49).

Three members of the land syndicates were not from Chattanooga. In fact, they were not from Tennessee. Ker Boyce lived in South Carolina, and Farish Carter and Tomlinson Fort lived in Georgia. Nevertheless, streets in Chattanooga were named for all three of them. Boyce, for whom Boyce Street (now South Chestnut) was named, was one of the wealthiest men in South Carolina. He was a merchant and an advocate and planner of the railroad which ran between Charleston and Hamburg, South Carolina. During the late 1840's, he became one of the incorporators of the East Tennessee Iron Manufacturing Company along with James A. Whiteside (Govan and Livingood, The Chattanooga 164-65). Although Boyce apparently never lived in Chattanooga, he did visit the city; and he may have owned a hotel in town. On one of his visits he must have stayed at the Hill's Hotel which was in business in the 1850's, because his signature is on the register. That Boyce may have owned the hotel before it became known as Hill's seems likely because on each page of the register the name Hill's is pasted over the name Boyce's Hotel. Whether or not he spent any time in Chattanooga involved in the management of the hotel, he certainly was an integral part of the city simply because he owned such a vast quantity of land in and around the town.

Both of the extremely wealthy speculators from Georgia, Farish Carter and Tomlinson Fort, were powerful leading citizens in their home state. Carter, for whom <u>Carter</u> Street was named, controlled a staggering amount of land.

In addition to owning an estate near Milledgeville, Georgia, he owned a plantation of 15,000 acres near the Coosawater and Conasauga Rivers. Carter was reputedly the largest slaveholder and wealthiest man in Georgia (Govan and Livingood, <u>The Chattanooga</u> 112).

A decade after purchasing land around Chattanooga, Farish Carter became involved in another venture in the city. He joined the impressive list of incorporators of the East Tennessee Iron Manufacturing Company which built its plant in Chattanooga.

The other Georgia speculator, Tomlinson Fort, is commemorated in <u>Fort</u> Street. A medical doctor, Fort was also involved in banking and politics as well as real estate. He was president of the state bank--the Central Bank of Georgia at Milledgeville--in 1836 when the Georgia legislature began discussing the Western and Atlantic Railroad. He was a member of Congress during the Cherokee Removal in Georgia.

The land speculators in Chattanooga, Williams, Whiteside, Boyce, Carter, Fort, and Hargrove, made a great deal of money on their real estate investment because Chattanooga developed and the land became more valuable than it was when the speculators first purchased it. On the surface, their venture seemed to be a gamble. Certainly, two occurrences in particular made that "gamble" turn into a large profitable venture: the termination of the Western and Atlantic Railroad in the city and the locating of the plant for the East Tennessee Iron Manufacturing Company. Closer scrutiny reveals that the fortunate investment was actually less luck and more planning. Two of the men who helped the plans materialize have been memorialized in streets named for them, Gilmer and King.

Gilmer Street was named for George Rockingham Gilmer, a congressman, governor, and author. The street was named by Tomlinson Fort for the help his friend Gilmer gave when Chattanooga was chosen as the terminus for the Western and Atlantic Railroad (Milton). Gilmer was the governor of Georgia when the decision concerning the Railroad's terminus was made (Dictionary of American Biography IV). In fact, he made the second public announcement of the decision in December of 1839. The first had been made in February of that year in the newspaper, the Hiwassee Patriot. However. Colonel Fort and another of the speculators, Hargrove, knew where the railroad would end only months after they purchased land in Chattanooga, eleven months before Gilmer's official announcement and two months before the newspaper's statement. The date they received the information is not recorded; however, they knew about it by December of 1838 because Hargrove confidently tells Fort in a letter that the investment in Chattanooga will prosper because the railroad will end there:

> It is impossible for me to send you in detail a statement of our Tennessee speculations--not having one myself [sic] I have a letter from

the Messrs Williams however in which they say that our investment will pay from one to three hundred percent and much more should the Road terminate at the Landing--this is now to be regarded as settled--the resson [sic] I have no doubt of our making a considerable sum of money--

Upon the whole this is a speculation to which attention cannot be too closely given--for its relut [sic] cannot now fail to be considerable--(Hargrove).

That Gilmer informed Fort and Hargrove cannot be determined and, perhaps, should not be debated here. The Forts and Gilmers were friends; in fact, Tomlinson Fort and his wife named one of their daughters Frances Gilmer Fort. She was born in 1849, the year the railroad track was completed in Chattanooga.

John P. King, an attorney, industrialist, and United States Senator from Georgia, is the namesake for <u>King</u> Street. Peculiar as the choice of the name might seem, it was logical because King was one of the investors in the iron company whose property the street originally crossed. The company, The East Tennessee Iron Manufacturing Company, which was organized by an act of the Tennessee General Assembly on November 27, 1847, was incorporated by a group of prominent Southern businessmen including John P. King. The other influential men were Ker Boyce, Farish Carter, George Crawford (a former Georgia governor), and six Chattanoogans headed by James A. Whiteside. When <u>King</u> Street was first laid out, it was much shorter than it is today, extending only from <u>Tenth</u> Street south to the Western and Atlantic Railroad tracks. When this first portion was named, the foundry owned the property it crossed. The company had purchased it in the 1850's from Benjamin Rush Montgomery and one of the incorporators, James A. Whiteside (<u>Deed Book</u> 8: 209; 13: 382) (see dictionary for more details).

That John P. King was worthy of the honor of having a street in a neighboring state named for him is supported by many circumstantial facts. He was an attorney whose fortune and business interests became so extensive that he gave up his law practice. At age thirty-four he became a Senator. From 1841 until 1878, he served as president of the Georgia Railroad and Banking Company which he kept solvent with his own fortune. An extremely wealthy man, he lost \$3,000,000 in damages during Sherman's march to the sea, but he still remained powerful. According to the <u>Dictionary of American</u> <u>Biography</u>, King became "one of the constructive industrial leaders in the ante-bellum South" (V: 395).

Although the railroad was profitable and industries like the East Tennessee Iron Manufacturing Company located in Chattanooga, the city did not grow very quickly. By the Civil War, Chattanooga was a town of approximately 5,000 people with only 990 men over the age of twenty (McGehee Interview). Its streets, though bearing impressive names of

some of the South's most influential people, were muddy, hard-to-travel roads.

After the war, the town was considered little more than a "mudhole." Very few trees were left standing. Geese, dogs, chickens, and goats ran loose in the streets. It was unsafe to be out at night unarmed ("In Ye Good Olden Time"). Very few members of the pre-war population remained in the city. In fact, of the 990 men over the age of twenty who had lived in Chattanooga before the war, only 142 remained That remnant constituted only 7% of post-war in the city. Chattanooga's population of 2260 men over twenty years of age (McGehee, "Wake" 204). The men who rose to power in the desecrated town were not the antebellum elite. Instead, they were officers who remained in Chattanooga after the war. Many of them became incredibly wealthy iron industrialists; some became bankers; some began enormously successful businesses. A list of the streets given commemorative and possessive names after the war is a register of many of the bankers, lawyers, businessmen, and industrialists who created a new economy for Chattanooga.

Even men like Thomas Webster, for whom <u>Webster</u> Street was named, returned not to his thriving foundry of the pre-war years but to a demolished one. The foundry he had begun in 1858 was destroyed during the war ("Chattanooga: The Future"). Webster's daughters married men who became very prominent, local businessmen (Wilson 82).

One of Webster's daughters, Katherine, married Charles E. (C. E.) James for whom James Street (now Leavitt Street) was probably named. James was reputedly Chattanooga's first millionaire (Wilson 185). Although James lived in Chattanooga before the war, he was a child at that time. He started his first businesses after the war. He was involved in mining ventures on Lookout Mountain and at Soddy. In addition, he owned the Belt Railway in the city, the James Supply Company, and the James Building which is still located on Broad Street. Furthermore, he was involved in the construction of the Hale's Bar Dam near Chattanooga. James is also remembered for founding the town of Signal Mountain, Tennessee, in 1912 on 4,400 acres he purchased around Signal Point (Govan and Livingood, The Chattanooga 348, 358, 445; Patten, <u>Signal Mountain</u> 41, 47).

Johnson Street commemorates Abraham Malone Johnson, another man who lived in Chattanooga before the Civil War, but who became a wealthy businessman after the war. Johnson moved to Chattanooga in 1851 as a tinner. He eloped with Thankful Anderson Whiteside, the daughter of James A. Whiteside. After Whiteside forgave his daugher and Johnson for eloping, Johnson worked with his father-in-law on the Nashville and Chattanooga Railroad. The young Johnson became the superintendent of the Wills Valley Railroad Project. During the Civil War he fought for the Confederacy. After the war he rebuilt his home at the corner of <u>Boyce (South Chestnut</u>) and <u>Hooke</u> (<u>Thirteenth</u>) Streets. In 1869, he and some associates bought the Lookout Waterworks, the forerunner of Chattanooga's City Water Company. For a while, he also headed the Chattanooga Medicine Company. One of his best known projects, though, is the establishment of the community of St. Elmo at the foot of Lookout Mountain. For many years the little community on the Georgia border was a popular neighborhood (Allen, "Leaves . . . Johnson").

Of the streets named for influential citizens, Wiehl and <u>Montague</u> (now named <u>Peeples</u>) Streets and <u>Patten</u> Parkway bear the names which are probably most widely recognized in Chattanooga. All three men represented in the names were Union officers who settled in Chattanooga, began businesses, and made fortunes. Frederick Ferdinand Wiehl, who is the namesake for <u>Wiehl</u> Street, began a livery business after the In 1869, he became one of the first Unionists to Civil War. marry a local girl: Kate Foster, a Lookout Mountain native (Wiltse, <u>History</u> I: 52; "Funeral Services"). After Wiehl's livery business became a success, he helped start numerous ventures. He and Harry Scott Probasco began a private banking company known as Wiehl, Probasco, and Company. That bank became the highly successful Bank of Chattanooga. With Benjamin Fritts, Wiehl founded the lucrative Fritts and Wiehl Wholesale Drug Company (Wilson 230, 248).

Theodore Giles Montague, whose property <u>Montague</u> Street crossed, was a banker and landowner. After staying in Chattanooga as an ex-Federal officer, the soon successful

financier established the First National Bank of Chattanooga with W. P. Rathburn. Montague purchased a great deal of property in the area, much of which remained in his family's estate for many years ("Biographical Sketches").

The most well-known of the ex-Federal officers to settle in Chattanooga was Zeboim Cartter Patten whom <u>Patten</u> Parkway commemorates. Patten came to Chattanooga as a Union Officer in 1864. Immediately after the war, he began a stationary business with T. H. Payne. After ten lucrative years of partnership, Patten sold his interest in the business to Payne. Patten then began the Chattanooga Medicine Company which is still a thriving business known as Chattem Drugs. Patten later founded the Volunteer State Life Insurance Company and the Stone Fort Land Company, both of which are still in business. Z. C. Patten is also remembered for building the estate near Chattanooga called Ashland Farm ("Death Comes to Z. C. Patten"; "Z. C. Patten Dies"). The family still owns the elaborate columned home.

That <u>Patten</u> Parkway was named for Z. C. Patten seems appropriate because his relatives have been such an integral part of Chattanooga's history. <u>Patten</u> Parkway was the location of the first Coca-Cola bottling facility in the world; and at least two of Patten's relatives were among the initial investors in the bottling of the soft drink. Elizabeth Patten, the daughter of Patten and his first wife Mary Rawlings, married John T. Lupton, a wealthy businessman who invested in Coca-Cola. He furnished the capital for Ben F. Thomas and J. B. Whitehead--the men who originally purchased the soft drink's bottling rights--to launch their bottling operation. By furnishing the capital, he became one of the three original partners in the world-wide bottling of Coca-Cola. Elizabeth Key, the cousin of Patten's second wife, Sarah Key, married James F. Johnston, who was one of the original incorporators of the Chattanooga Coca-Cola Bottling Works. He later held the exclusive franchise for the bottling plant in Chattanooga (Wilson 284-86). The Luptons and the Johnstons are still major figures in the Coca-Cola industry. The Johnstons own the bottling rights for the area from northern Alabama to the Kentucky border. The Lupton's empire has grown tremendously; it was estimated at 1.4 billion dollars in the fall of 1986 when the Lupton family sold their soft drink bottling firm to Coca-Cola ("Who's the Richest").

Although the Key family was wealthy and prominent even before they became related by marriage to the Johnstons and the Pattens, there was no street named for them. But there was a street bearing the name of their daughter Bessie. The street crossed property owned by Summerfield Key and his law partner Theodore Richmond. Both men had daughters named Bessie (Patten, <u>A History</u> 5; Armstrong, <u>Notable Families</u> 121). Interestingly, the companion street to <u>Bessie</u> was <u>Chester</u>, which was named for Chester D. Richmond, the son of Theodore Richmond. The elder Richmond moved to

Chattanooga in 1871. He was a prominent attorney until his death in 1916 ("Death Claims Richmond") (see dictionary for details).

Of the people memorialized in street-names in Chattanooga after the Civil War, two men became especially prominent in politics and law. One of them was H. Clay Evans for whom Evans Street on the side of Cameron Hill was named. Evans lived on Cameron Hill in a house he built in the 1880's. The street was possibly named to commemorate him, not because he owned a mansion on the Hill, but because of his political achievements. Evans served in Congress and later in important posts during the administrations of three presidents. Before he gained national attention, Evans was involved in several companies in Chattanooga. He owned the Anchor Flouring Mills, which were the South's largest in the 1880's. He was also the chief stockholder and manager of the Chattanooga Car and Foundry Company and a large stockholder of the Lookout Mountain Inclined Railway Company. Besides being part of the management of other companies in Chattanooga, he became mayor of the city in 1881 and 1882. In 1888 Evans began his career in national politics by being elected to congress. In 1894 he was almost elected governor of Tennessee, and in 1896 he came close to getting the nomination for vice president on the Republican ticket. Later during President Benjamin Harrison's administration, he served as the first assistant postmaster general; under President McKinley's

administration, he became the commissioner of pensions; and under Theodore Roosevelt's administration, he served in the office of consul general in London (<u>History of Tennessee</u> 860, 939; Wilson 171) (see dictionary for further information).

Although Charles Dickens Clark, for whom Clark Street was named, was not a politician, he gained national prominence when he was appointed a district judge by President Grover Cleveland. A Chattanooga attorney in the firm, Key, Richmond, and Clark, he was well-known and liked by his colleagues and other influential men ("Judge Clark" 1, 2). One of the most interesting facts in the account of Clark's appointment is that Chattanoogans knew the decision of President Cleveland before it was announced to Congress. The president telegrammed the information to Adolph Ochs. the publisher of the Chattanooga Times. He was Clark's most fervent supporter as well as the president's friend. The telegram from the White House simply stated, "Your friend's name goes in today" ("C. D. Clark" 1). Because Clark Street crosses property once owned by one of Clark's law partners Theodore Richmond, it was probably named by Richmond in honor of his friend and associate's prestigious appointment (see dictionary for further information).

Very few streets in Chattanooga commemorate people who did not live in the city. Only two streets are named for national heroes, and only four are named for United States presidents. <u>Houston</u> and <u>Douglas</u> Streets commemorate

Sam Houston and Stephen A. Douglas. A Tennessean, Houston became a national figure during the early days of Chattanooga's history. Houston and John Quincy Adams visited Chattanooga on May 27, 1851. Their names are in the register of the Hill's Hotel which was in business in Chattanooga in the 1850's (37). Stephen A. Douglas visited Chattanooga on October 29, 1860, during his tour of the South. When he arrived, he was greeted at the depot by crowds, bands, and a military troop detachment (Govan and Livingood, The Chattanooga 173). The four streets named for presidents are Washington, Adams, Jefferson, and Madison. They were named after the Civil War, probably by Theodore Giles Montague, an ex-Federal officer who owned the property the streets crossed (Atlas of the City 7). Although no records indicate the reason Montague chose the names, the impetus may have been two large patriotic events held in 1884, the year before the streets were named (Patty; Hatcher "Feat Thrilled") (see dictionary for further information).

Most of the streets in Chattanooga have had commemorative or possessive names sometime in their history; only a few have had other kinds of names such as transfer, incident, descriptive, and euphemistic names. Even though it is chiefly from the commemorative and possessive street-names that an investigator can compose a roster of significant people in Chattanooga's history, the study of other kinds of names can be of great interest to the student of onomastics.

Three possessive street-names (which could also be considered commemorative) -- Vulcan, Acme, and Machine Streets--bear the names of businesses. In each case the street-name refers to a specific company located on the The first, Vulcan, was named by city officials in street. 1867 because it formed the southern boundary of the Vulcan Works, a foundry owned by Colonel S. B. Lowe. Besides being a wealthy foundry owner. Lowe is remembered by local historians for installing one of the first telephones in the city to be used for business (Wilson 192). A resident of Chattanooga before the Civil War, Lowe married the daughter of F. A. Parham, who published the first newspaper in Chattanooga before the city's name was even officially changed from Ross's Landing ("In Ye Good Olden Time") (see dictionary for further information). Not on present-day maps, <u>Vulcan</u> was renamed <u>Twenty-Sixth</u> Street about 1906 (City Directory 1907). Acme was also named because a specific company was located on the street, the Acme Kitchen Furniture Company. Established by Z. C. Patten, the company is perhaps the only one of the businesses he started which has not endured. Nevertheless, his fame and the name of the little-known company are perpetuated by this street which still exists.

<u>Machine</u> Street, the third street named for a business, was originally called <u>Machinery</u> Alley. At one time it was little more than an alley which began near the Chattanooga Roofing and Foundry Company. It probably took its name by association. The large company which covered several blocks manufactured metal products (City Directory 1904).

Only one street within the turn-of-the-century city limits had a transfer name, <u>Elyria</u>. Because a transfer name is borrowed from somewhere else, it is difficult (though interesting) to research its origin. Elyria, now a part of Thirteenth Street, formed a boundary of the property on which the elaborate Stanton House sat. Although the property around it was owned for several years by John C. Stanton, he did not name the street. It was, instead, named by Parks Foster who moved to Chattanooga from Elyria, Ohio. He named the street after he bought the property the street crossed, as well as numerous tracts around it, in 1873 at a public auction for 3,007 dollars, the amount John C. Stanton owed on the property in taxes in 1872 (Deed Book 27: 4). Foster later named a street for himself as well (Case 248).

Only three streets in Chattanooga were given incident names, <u>Magazine</u>, <u>Fortwood</u>, and <u>Battery</u> Streets. Because incident names record temporary associations or characteristics of a place, they are intriguing. <u>Magazine</u> Street, which became a part of <u>East Terrace</u>, was not named for its association with a powder magazine of the Civil War, oddly enough, but because it led to a magazine which stored materials for an iron and coke company (Vaughn). <u>Fortwood</u> Street was named because it runs through the Fort Wood neighborhood which was the site of a Civil War redoubt ("Historic Points"). <u>Battery</u> Street was the site of the Union fortification called Battery Bushnell (Armstrong, <u>The</u> <u>History</u> I: 178).

As opposed to incident names, descriptive ones record a permanent or semi-permanent quality of the place. Chattanooga has several streets bearing descriptive names. Three of them refer to the nearby Tennessee River: <u>Riverside</u> Drive, its modern wide extension <u>Riverfront</u> Parkway, and <u>River</u> Street on the side of Cameron Hill. Another street which refers to water, but not to the Tennessee River, is <u>Spring</u> Street. The name of the spring is not known; apparently it no longer flows (Fort, "Spring Water"). Next to <u>Spring</u> Street is <u>Bluff View</u> which was named for its location on the bluff next to the Tennessee River.

Three other streets with descriptive names were at one time located on Cameron Hill--Hill and Short Streets and <u>East Terrace</u>. The streets were obliterated from the hill when its top was removed and flattened to provide fill-dirt for the building of the interstate around the city (Collins). <u>Hill</u> and <u>Short</u> Streets both had self-explanatory names. <u>East Terrace</u>, the most exclusive street in the city in the late 1800's, was on the east side of Cameron Hill. The property was purchased by and sold only to ex-Federal officers and their friends (Armstrong "Cameron Hill") (see dictionary for more information).

Although similar to descriptive names, euphemistic names often denote a place with an idealized description. Two such streets are <u>Fairview</u> and <u>Park</u> Avenue. In a once-attractive neighborhood known as Park Place, the streets most probably were given the imaginative descriptions for their commercial appeal. Also given names for their appeal were <u>Palmetto</u> and <u>Magnolia</u>, two fashionable streets in the elegant Fort Wood residential area. Named for domesticated trees, these streets were the site of the homes of some of Chattanooga's most cultured citizens (see dictionary for further information).

Although this study reveals a lack of imagination on the part of the namers of the streets in Chattanooga, it also reveals the enormous amount of history contained in the city's street-names. Indicating possession (Montague and Lindsay Streets); revealing family ties (Louisa, Catherine, John, Henry, Aiken and Sydney Streets); identifying locations (<u>Vulcan</u> Street); describing terrain (<u>Bluff</u> View), the street-names are inextricably linked to the city. They fairly shout their connection to Chattanooga's past. The types of street-names in the city and their significance are not unlike those in other communities. (Perhaps the similarity is a part of the significance.) John Algeo notes that in Athens, Georgia, much the same array of commemorative, possessive, descriptive, and directional names were given in the older part of the city. He contends that each of the names is appropriate because it is "referential, relating a name to the thing it designates or to the history of the community" (94).

Chattanooga's unimaginative but fascinating street-names are significant for another reason. There are no rumors or folk-tales about the origins of the streets' names. Although some of the earliest settlers were pioneers who lived in a wilderness, they were soon followed by people such as the Whitesides, Hookes, and McCallies who were not backwoodsmen. They were legislators, judges, and businessmen, many of whom lived in fine homes. Their conservative choices of street-names are not uncommon as Reza Ordoubadian notes in his discussion about place-names in Rutherford County, Tennessee: "The genteel and conventional do not as a rule lend themselves to naming places after ludicrous or extraordinary incidents" (232). In Chattanooga, the namers chose mainly an impressive roster of families and businesses for whom they named their streets. The fame of those chosen is still perpetuated in those names.

CHAPTER III

DICTIONARY OF A SELECTED GROUP OF

STREET-NAMES IN CHATTANOOGA

A

A STREET (Appendix C)*: Running south from <u>McCallie</u> Avenue, this street was one of five which were designed originally with letter names. Four of the streets--<u>A</u>, <u>B</u>, <u>C</u>, and <u>D</u>--were renamed about 1912 to correspond with the names of the streets on the north side of <u>McCallie</u> Avenue. Their new names were <u>Lindsay</u>, <u>Houston</u>, <u>Mabel</u>, and <u>Douglas</u>, respectively (Wilson 333).

On the corner of the Pound Building which is located at the intersection of <u>Tenth</u> and <u>Lindsay</u> Streets, there is still a street sign for <u>A</u> Street. (See also <u>Lindsay</u> Street.)

ACME STREET (Appendix E): Clearly identifying the names this street has had is not possible. The only certain information is that the street was renamed <u>Acme</u> in the early 1920's; the name was chosen because the Acme Kitchen Furniture Company was located on the street. The remaining information about the changes in the street's name is not clear in the sources.

Both the City Directories and a newspaper announcement released by the City Commissioners list <u>Thirteenth</u> Street as the original name of <u>Acme</u> ("Uniformity"). Apparently it was not, though. Plat maps in the City Engineer's office reveal that <u>Dewey</u> was the first name of the street (Appendices A and E). According to those official scaled drawings, <u>Thirteenth</u> was one street to the south of <u>Acme</u>.

* In the following chapter, the map designations such as 305B, for example, refer to the current map of Chattanooga in Appendix A. When a map designation for a street was not available on that map, a reference is made to another map whenever possible. ADAMS STREET (305B): This street is in a group named for the first four presidents of the United States. The four streets were laid out on property owned by Theodore Giles Montague (<u>Atlas of the City</u> 7). That they were named about 1885 is certain because they are not listed in the <u>City Directory</u> until that year.

Although no records indicate the reason Montague named the streets for the presidents, it is possible the impetus came from two large patriotic events held in Chattanooga in 1884. The first, held in September. was a reunion of both the northern and southern Civil War veterans. The Grand Army of the Republic sponsored the celebration to raise money to equip one of its posts and to help the Confederate Soldiers Home in Richmond, Virginia. The festivities included an elaborate party and a fireworks display (Wilson 216; Patty). Because Montague was a Civil War veteran he would have had an interest in the project. The second celebration, held on November 18, was in honor of the election of President Cleveland. It was even larger that the first event. In fact, fifty years later a reporter noted that it was "the most brilliant banquet of purely political character ever given in this city" (Hatcher, "Feat Thrilled"). Because both events were so large, it seems plausible that they could have caused a wave of patriotism great enough to inspire the naming of streets in honor of the nation's first four presidents.

AIKEN STREET (Appendix D); Although the certain origin of the name of this street could not be determined, it is one of seven which were probably named for members of Captain John G. Glass's family ("Death of a Pioneer"). One of the earliest landowners in the city, Glass owned the property in South Chattanooga that those six streets crossed as well as a farm in East Chattanooga. The family suffered several tragedies during the Civil Their farm burned during the Battle of Missionary War. Ridge (Wilson 110, 118). In addition, Glass died sometime during the war; the date is unknown. That it was before January 2, 1865, is certain, however for on that day his brother Elbert's will was probated and the legal records indicate that John G. Glass had already died (Will Book 1: 2). The calamity-ridden Glass heirs lost not only their farm and their father but also part of their inheritance in South Chattanooga as well. A substantial portion of that land was sold to R. M. Myers at a court-ordered public auction in 1863 (Chancery Court Minutes 140). Aiken was renamed Eighteenth Street about 1906 (City Directory 1907).

- ALABAMA STREET (Appendix D): Opened and named by the City Council in 1870, <u>Alabama</u> was the eastern boundary of John C. Stanton's property near his elaborate hotel, the Stanton House (Case 258). Lying very close to the line of the Alabama Great Southern Railroad, its name probably came from that of the railroad (Appendix E). It was incorporated into the property of the Terminal Station (now a part of the Choo-Choo entertainment complex) in the early 1900's (Fonde).
- ANN STREET (Appendix D): This street was named for a member of Captain John G. Glass's family ("Death of a Pioneer"). However, the identity of the person is not known because no one named Ann is mentioned in a list of Glass's heirs given in court records (<u>Chancery</u> <u>Court Minutes</u> 140). <u>Ann</u> was renamed <u>Twenty-</u> <u>Second Street</u> about 1906 (City Directory 1907).
- ARCADIA AVENUE (285D): This is one of the main streets in the Cameron Hill apartment complex which was erected during the Urban Renewal Program of the 1960's. The pastoral qualities of the name have commercial appeal in a complex which is both close to the town and yet above the noise and fumes of the city.
- ASH STREET (305A): This short street was one of the early north and south streets adjacent to the original town. Some of its companion streets were Elm, Grove, Locust, Maple, and Sycamore. Apparently as these new streets were laid out, the namers chose designations in keeping with the arboreal theme of the first nine north and south streets. (See also Appendix B.)

Only portions of <u>Ash</u>, <u>Grove</u>, and <u>Maple</u> still exist. The others were destroyed during the urban renewal project of the 1960's when Cameron Hill was graded and Interstate 24 was constructed (Collins).

B

- B STREET (Appendix C): Running south from <u>McCallie</u> Avenue, this street was one of five which were designated originally with letter names. <u>B</u> Street was eventually considered only an extension of <u>Houston</u>, the street opposite it on the north side of <u>McCallie</u> Avenue. It was renamed in 1912 during a city-wide process of making street names more uniform (Wilson 333). (See also <u>A</u> Street).
- BALDWIN STREET (305B, 306A): This street was originally a short one extending only from <u>Tower</u> (<u>Twentieth</u>) Street to <u>Missionary</u> Avenue (<u>Main</u> Street) (<u>City</u>

<u>Directory 1880</u>). The certain origin of the name could not be determined. A number of Baldwins have lived in Chattanooga or owned interests in local companies since the city's beginnings. In fact, Isaac Baldwin was one of the original settlers at Ross's Landing. He and his family arrived in 1836. However, he died in 1838 (Wilson 4, 24) and there is no record that he purchased property.

The most likely source for the name of the street is Dudley Baldwin. Although he and his wife lived in Cleveland, Ohio, he was a stockholder and director of Roane Iron Company (Wiltse "Chattanooga"). He also owned a great deal of property in Chattanooga. His first purchase of land was in 1865 (Deed Book 16: 134). During the next twenty years he purchased over thirty-five lots and more than eighty acres of land in Chattanooga as well as property on Cameron Hill and Lookout Mountain (Deed Books 16, 17, 20, 22, 28, and 30).

Baldwin's friends in Chattanooga included other northerners who invested in businesses and industries in the city after the Civil War. They included Frederick Wiehl (his closest friend), Hiram S. Chamberlain, H. Clay Evans, T. G. Montague, Thomas J. Carlile, and Xenophen Wheeler. An amusing incident involving Baldwin and Wheeler was described in the <u>Chattanooga</u> <u>Times</u>. Apparently Baldwin brought the collection of the offering at the Second Presbyterian Church to a halt one Sunday morning. As the offering plate reached him, Baldwin rather conspicuously borrowed money from Wheeler to put into the plate (Wiltse, "Chattanooga"). (See also Appendix D.)

- BATTERY PLACE (286C): The name <u>Battery</u> was chosen for this street because it was the site of the Civil War Union fortification Battery Bushnell. That name was given in honor of a member of the Thirteenth Illinois Infantry: Major Douglass Bushnell who was killed in Chattanooga on November 25, 1863 (Armstrong <u>The History</u> I: 178). The street was originally named <u>Payne</u> but was renamed in 1912 (Wilson 333). (See also <u>Payne</u> Street.)
- BEALE STREET (map designation not available): "Chattanooga's Beale Street" is the name that Zeke Lake, a reporter for the <u>Chattanooga Times</u>, gave <u>Ninth</u> Street in 1942. Like <u>Beale</u> Street in Memphis, Tennessee, <u>Ninth</u> Street in Chattanooga (especially <u>East Ninth</u>) has been a black community for many years. It was the site of the first black church and the offices of many businesses owned by black professionals. Lake also notes that it was the home of many jazz musicians like its namesake in Memphis (M1-2). (See also Branham,

James, East Ninth, and Ninth Streets; Cocaine Alley; Five Points; and Martin Luther King Boulevard.)

BESSIE STREET (Appendix D): The original name of the portion of <u>Jefferson</u> Street north of <u>Main</u> Street. Because the street was in a section of property owned by the law partners, Summerfield A. Key and Theodore Richmond, when it was laid out, it was probably named for their daughters who were both named Bessie. (See Appendix E.)

Summerfield Key, who married Mary Divine, was the brother of Judge David McKendre Key who served as Postmaster General in President Hayes' Cabinet and later as a United States District Judge. The two Key families were among the first residents of Summertown on Signal Mountain which is now called Walden's Ridge. They moved to the mountain in June of 1873 to flee the cholera epdiemic in Chattanooga. S. A. Key's daugher Bessie was an infant when the family fled to the mountain (Patten, <u>A History</u> 5; Armstrong, Notable Families 121).

Key's law partner, Theodore Richmond, moved to Chattanooga in 1871. He was a prominent attorney in the city until his death on May 17, 1916. He helped organize Forest Hills Cemetery in 1881. He was also a senior warden of St. Paul's Episcopal Church in Chattanooga. In addition, he built and maintained the Grace Memorial Church in South Chattanooga to commemorate his daughter Grace who died. His only other daughter was named Bessie ("Death Claims Richmond"). (See also Chester Street).

BLACKFORD STREET (286C): An old street, <u>Blackford</u> was named for John D. Blackford whose property it crossed. A colorful resident, he was known as "Squire Blackford." He moved to Chattanooga soon after the Civil War and purchased a part of the Gardenhire tract near Citico Creek ("Seizure of Unionist") where he lived for many years. In fact, he still owned property there almost thirty years later because he won a lawsuit against the East Tennessee Virginia and Georgia Railroad for crossing his land on <u>Doud</u> Street which is in the same area (<u>Deed Book</u> 99: 393).

Blackford was a Unionist, a Republican, and a Methodist. He supported prohibition and hated tobacco. He also wrote poems. His great-granddaughter who lives in Chattanooga let the <u>Chattanooga News-Free</u> <u>Press</u> publish some lines from a few of his poems. One stanza in particular, written in the city during the Civil War, expresses his passion about the waste of the war:

Our laws have been in part annulled, Our constitution trampled under The feet of those blind party ruled, By threatening, lying, blood and thunder! But now their mad career is check'd, And all their hopes in future wreck'd ("Seizure of Unionist")

BLAIR'S ALLEY (286C): This short street between <u>Mott</u> (<u>East Fourth</u>) and <u>Caroline</u> (<u>East Fifth</u>) Streets was named because it crossed property owned by Samuel Blair. According to the <u>City Directory</u> for 1890, Blair lived on the property at 519 <u>East Fourth</u> Street. On the 1889 plat the alley is drawn across Blair's property but is unnamed (<u>Atlas of the City</u> 3). By the time the 1904 plat was released the narrow street had been named <u>Blair's Alley (Real Estate</u>] <u>Plat-Book</u> 6).

Samuel Blair, the owner of the alley property, moved to Chattanooga in 1882. A native of Kentucky, he moved to the south after living in Cincinnati, Ohio, for many years. In that city Blair was general manager of the Cincinnati Ice Company. In Chattanooga he organized the Lookout Ice and Cold Storage Company and served as its president and general manager. Blair also became president of the Woodward Lumber and Manufacturing Company as well as a member of the Biese and Blair agriculutral business. In addition, he was a stockholder in the D. W. Hughs Lumber Company and the Peeples Bank (East Tennessee 285-86; "Biographical Sketches").

In 1966 <u>Blair's</u> Alley was renamed <u>East Fourth</u> Place ("No More Blair's Alley").

- BLUFF VIEW (285D): This short street runs along the bluff next to the Tennessee River at the north end of town. Through the years it has been the site of many impressive homes.
- BOYCE STREET (Appendix D): Once the name of <u>South Chesnut</u> Street, <u>Boyce</u> bore the name of one of Chattanooga's first large landholders, Ker Boyce. Whether the street was actually named to commemorate him or whether it was given the name because it crossed Boyce's property is difficult to determine. Proof for both possibilities exists. Ker Boyce was a member of the Hines Company which bought land in the first land sale of the Ocoee District. (He bought the share of the company owned by his son-in-law W. G. Lane.) Because streets were

named for Tomlinson Fort, Benjamin Rush Montgomery, and Samuel Williams--other members of the company--it is plausible that one was named for him also ("Boyce Street"; "Chattanooga Grows Up" 10).

Nevertheless, the street crossed some of Boyce's vast landholdings; and it is possible that the street acquired its name by association rather than deliberate commemoration. In his will, Ker Boyce left to his sons, especially to Samuel and James who lived in the city, much of his property (<u>Deed Book</u> 57: 562). Although the sons sold quite a large part of their inheritance, they kept vast tracts. In fact, in the 1880's, the son James still owned the land that <u>Boyce</u> and part of <u>Chestnut</u> Streets crossed (Case 225).

- BOYNTON STREET (285C): Located on Cameron Hill, this street is named for General Henry Van Ness Boynton who provided the impetus for the establishment of national military parks at the battlefields near Chattanooga. He began the movement to create the parks by publishing a series of letters in which he argued that the battlefields around Chattanooga should be preserved (Hatcher, "Park Dedication").
- BRABSON HILL (map designation not available): Located on an elevated portion of <u>East Fifth</u> Street, this area was nicknamed because the two-story brick home of Reece Brabson was there. An influential attorney, Brabson moved to the city in the late 1830's. His estate included a large strip of land beginning at <u>Georgia</u> Avenue and extending almost to the Tennessee River. During the Civil War, the home was used as a headquarters by many officers including General Braxton Bragg (Wilson 55, 56, 98).

The official name of the entire street where the Brabson home was located was <u>Caroline</u>. Brabson purchased his property from the estate of Colonel William Lindsay (<u>Deed Book</u> 11: 431). By 1887 <u>Caroline Street had been renamed East Fifth</u> Street (<u>City Directory 1886-7</u>). (See also <u>Caroline Street</u>.)

- BRAINERD MISSION (map designation not available): The American Board of Commissioners for Foreign Missions established the small settlement at Brainerd as a work among the Cherokee Indians. It was named for David Brainerd, an eighteenth-century Indian missionary (History of Tennessee 812).
- BRANHAM STREET (Appendix C): The eastern extension of Ninth, this street was probably named for either

Joel Branham or Dr. Henry Branham, early landowners in Chattanooga. Joel Branham registered the first deed in the city for property on <u>Market</u> Street between <u>Sixth</u> and <u>Seventh</u> Streets (Armstrong <u>The History I:</u> 135). In 1839, Dr. Branham, about whom little is recorded, also invested in land in the city (Wiltse, <u>History</u> II: 135). Whether the two men were related could not be determined.

On April 19, 1881, <u>Branham</u> became <u>East Ninth</u> Street (Case 232). (See also <u>Ninth</u> Street.)

BROAD STREET (285D): The name of this street has changed twice. In keeping with the arboreal theme of the north and south streets, it was originally called <u>Mulberry</u> Street. In 1849 the width of the road was doubled from 60 feet to 126 feet and the Western and Atlantic Railroad was granted the right to build tracks all the way to the wharf down the middle of the street. At that time the name was changed to <u>Railroad</u> Avenue.

Steps in the process of the final name change began in 1878. Through the years, an open ditch near the tracks had served as the sewer drainage for the city. After the yellow fever epidemic in 1878, the city officials began working to eliminate the open sewer. They also asked the railroad to take up their tracks on the street because the area was being used mainly for storing cars or shuttling cargo. After the sewer and the tracks were removed, city officials renamed <u>Rail-</u> <u>road</u> Avenue <u>Broad</u> Street on August 3, 1880 (Houts).

Until the 1920's Broad Street ended at Ninth Street. With a great deal of fanfare in the spring of 1926, the city began extending Broad to include Whiteside Street. That road began at Main and extended to St. Elmo. The area between the two main roads was claimed by both Tennessee and Georgia in a long-standing boundary dispute. On the property were rental buildings and the tracks of the Nashville, Chattanooga, and St. Louis Railroad. At 4:30 p.m. on May 26, 1926, a judge of the Tennessee Supreme Court gave the city of Chattanooga permission to start demolishing buildings on the disputed area in order to extend Broad Street. Workmen began tearing down buildings about 6:30 p.m. At 1:26 a.m. Commissioner Ed Bass, in a limosine, led a parade of cars through a cleared area (Cook 1-2).

The State of Georgia quickly retaliated by obtaining a court order to halt the work ("Supreme Court" 1, 3B). During the month of May a widely publicized court battle raged. Finally on May 22, the city of Chattanooga was given permission to continue widening and paving the lengthened <u>Broad</u> Street to the end of <u>Whiteside</u> in St. Elmo ("Georgia Loses"). (See also <u>Mulberry</u> and <u>Whiteside</u> Streets.)

- BROWN STREET (285D): The origin of this name could not be ascertained.
- BURCH STREET (Appendix C): <u>Burch</u> was the original name of the part of <u>Cypress</u> Street which ran from <u>West</u> <u>Ninth</u> south to <u>Main</u> Street. It was officially renamed in the early 1920's ("New Names"). Although the possibility exists that the street was actually named <u>Birch</u> to correspond with the arboreal names of the nearby <u>Grove</u>, <u>Cedar</u>, <u>Cypress</u>, and <u>Chestnut</u> Streets, it is not likely. The name is listed as <u>Burch</u> on old maps and in the <u>City Directory</u> for 1880. (See Appendix D.)

Burch Street was probably named for the well-known Chattanoogan John C. Burch who became a highly respected politician and newspaper editor. Tennessee historians make only glowing comments about him. He settled in the city in 1852 after graduating from Yale. In 1855 he was elected to the state Senate. In a short time he was elected Speaker of the Senate (Wooldridge 588). After he completed his term in the Senate, he became the editor of the Nashville <u>Union</u> and <u>American</u>, an influential Democratic paper (Moore 76). After the Civil War in which Burch fought for the Confederacy, he purchased controlling interest in the Union and American and again became the editor In 1873 Governor Brown appointed Burch of the paper. the Comptroller of the State Treasury (Moore 76). Six years later he was elected to the position of Secretary of the United States Senate (Wooldridge 589). Burch married Lucy Newell whose mother had operated the first school in Chattanooga (Wells 7-8). The Burches who had eight children lived in Nashville in the 1890's on West Broad Street (Wooldridge 590).

BUTCHER BLOCK (map designation not available): This name is the local nickname given to the block surrounded by <u>Broad</u> Street, <u>Martin Luther King</u> Boulevard, <u>Market</u>, and <u>Tenth</u> Streets. It was nicknamed because the well-known financier Jake Butcher, who was convicted for banking crimes, had planned to build one of his banks on the corner.

C STREET (Appendix C): Running south of <u>McCallie</u> Avenue this street is one of five which were designated with letter names. <u>C</u> Street was eventually considered only an extension of <u>Mabel</u> Street. Although the name was changed to <u>Mabel</u> in 1912 (Wilson 333), it is recorded in the city directories as <u>C</u> Street until 1921 (<u>City Directory 1922</u>). (See also <u>A</u> and <u>Mabel</u> Streets.)

- CALLOWAY STREET (Appendix D): The origin of the name of this street could not be ascertained. It became known as <u>Twentieth</u> Street about 1906 (<u>City Directory 1907</u>). (See also Appendix H.)
- CAMERON CIRCLE (285D): This street was laid out and named in the 1960's during the vast urban renewal project of the west side of downtown Chattanooga (Collins). The developers of the area named it for <u>Cameron</u> Hill which it crosses. (See also Golden Gateway.)
- CAMERON HILL (285D): This historic hill was named for the artist James Cameron who was given the entire area by Colonel James Whiteside. The wealthy landowner gave it to the artist for the work he had done. Cameron helped Whiteside decide the location of cottages around the Lookout Mountain Hotel, and he painted the Whiteside's family portrait. James Cameron came to the United States in 1833 when he was sixteen years old. He studied art in Philadelphia, married, then moved to Italy to study landscape painting. When he returned to America, he went to Nashville, Tennessee, where Whiteside met him (Patten "Chattanooga" 125).

Until the Civil War Cameron Hill was densely covered with trees. During the war Federal soldiers in control of Chattanooga cut all the trees for firewood. Several fortifications were also built on the hill. In the 1880's, the area became an exclusive residential neighborhood. In the 1960's the trees were again cut; the homes were demolished; the top of the hill was removed; and apartments were built on the summit during a massive urban renewal project (Fort, Louise and Keith; Gibson, "Bulldozers"). (See also <u>East Terrace</u> and <u>Golden Gateway.</u>)

CAROLINE STREET (Appendix C): A very early street, <u>Caroline</u> was probably named for Louise Caroline Lenoir, the sister of Albert S. Lenoir, who was an important early figure in Chattanooga. Lenoir had the opportunity to name the street for his sister because he held the power-of-attorney for the estate the street was on. <u>Caroline</u> Street formed the southern boundary of the 104 acres that Colonel William Lindsay purchased in January of 1839. When Lindsay died less than two months later, he left his land to Anna Maria Lindsay (Deed Book D: 36). She gave Albert Lenoir the authority to sell or rent any or all of the estate at his discretion (<u>Deed Book 4</u>: 185).

He sold land along the southern boundary of the estate to Reece Brabson. Even though the area became known locally as <u>Brabson</u> Hill, its official name must have been <u>Caroline</u> Street because it is shown in the deed books on a drawing which specifies the final divisions of the Lindsay estate in 1856 (Deed Book 11: 431).

Louise Caroline Lenoir married Reynolds Ramsey. He and Albert Lenoir were two of Chattanooga's commissioners in the late 1830's (Armstrong, "Sight").

Before the street was renamed <u>East Fifth</u> in the 1880's, it was called <u>Carolina</u> for a few years (Armstrong, <u>The History</u> II: 178; <u>City Directory</u> 1886-7).

- CARR STREET (305D): <u>Carr</u> was probably named for D. C. Carr who was the mayor of Chattanooga in 1867. During the flood which occurred that year, he and a Major Daniel James Duffy rowed a boat around the town, rescuing flood victims and delivering food to those stranded (Wilson 137).
- CARTER STREET (305B): This early street adjacent to the original town of Chattanooga was probably named for Farish Carter, a wealthy Georgia plantation owner. He belonged to a land syndicate which purchased huge tracts of land in the Chattanooga area in the late 1830's. Other members of the syndicate, which was organized in August of 1838, were Samuel Williams, Z. B. Hargrove, and Tomlinson Fort (Govan and Livingood, <u>The Chattanooga</u> 112). Because streets are named for Fort and Williams as well as members of other early local land syndicates, it is plausible that one is also named for Farish Carter ("Boyce Street").

Besides the land he held in Chattanooga, Farish Carter owned a great deal of property in his home state of Georgia. Reputed to be the largest slaveholder and the wealthiest man in that state, he developed a 15,000 acre plantation near the Coosawatee and Conasauga Rivers as well as an estate near Milledgeville, Georgia. Cartersville, Georgia, was named for him (Govan and Livingood, <u>The Chattanooga</u> 112).

CATHERINE STREET (Appendix D): Because many of the streets in South Chattanooga were named for members of the John G. Glass family, this one probably was also because it crossed the Glass property ("Death of a Pioneer"). However, the identity of the person it was named for could not be determined. No one named Catherine is mentioned in a list of the Glass heirs given in court records (<u>Chancery Court Minutes</u> 140). <u>Catherine</u> became <u>Seventeenth</u> Street about 1906 (<u>City Di-</u> <u>rectory 1907</u>). (See also Appendix H.)

CEDAR STREET (305A): One of the oldest streets in Chattanooga, Cedar was among the first nine north and south streets laid out after property near Ross's Landing was sold to the public in 1837 as part of the Ocoee Land District. On November 20, 1837, the General Assembly of Tennessee established guidelines for the disposal of lands in the Ocoee District which has been created by the Cherokee Removal. The land was to sell for \$7.50 an acre. The 240 acres around the Landing which became the new city included all the property between what is now Georgia Avenue on the east and the foot of Cameron Hill on the west and between the Tennessee River on the north and what became Ninth Street on the south (Govan and Livingood, The Chattanooga 105, 107).

In 1838 the commissioners who had been chosen to represent the occupants and landowners hired Josiah Patty to survey the land (<u>History of Tennessee</u> 856). Patty, a native of Kingston, Tennessee, laid out nine streets running north and south and the same number running east and west. The names he chose for the north and south streets (except <u>Market</u>) followed an arboreal theme, while the names for the east and west streets were numerical. Dr. Milo Smith, a physician who had just arrived in the city after studying medicine in Philadelphia, suggested the plan used in that city (Livingood, A History 108).

An interesting point about the original lay-out of the city streets is that no history mentions the addition of the other four streets which appear on maps. Lookout, Spring, and High Streets and Georgia Avenue appear on the 1839 plat and are mentioned in local histories as existing; but no historian discusses their (See Appendix B.) Either the streets creation. were laid out and the land cleared within a few months or they were added by Albert Lenoir in 1839 when he surveyed the new city and drew a corresponding plat map. The companion streets to Cedar are Cypress, Poplar, Pine, Chestnut, Mulberry, Cherry, and Walnut Streets. (See also Broad and Market Streets.)

- CENTER STREET (Appendix D): As the name indicates, this street is the one very close to the middle of the city. It is half-way between the Tennessee River on the north and the Georgia state line on the south. <u>Center Street was renamed Twenty-Fourth</u> about 1906 (City Directory 1907).
- CENTRAL AVENUE (306A): A major road, <u>Central</u> was probably named because it was the north and south street in the center of the town between the Tennessee River on the west and Missionary Ridge on the east. Over 100 years old, <u>Central</u> has been renamed twice. Until the 1880's it was called <u>Ruohs</u> because it was close to the property of Joseph Ruohs (Armstrong, <u>The History</u> I: 20). About 1884 it was renamed <u>East End</u> Avenue because it was the eastern boundary of the city (<u>City Directory 1885</u>). The line the street followed had become the boundary in 1869 (Hooke, Letter). About 1918 <u>East End</u> was renamed <u>Central</u> Avenue (<u>City</u> <u>Directory 1919</u>). By that time the city had expanded tremendously and the street was centrally located.
- CHATTANOOGA AVENUE (305D): This street was named because it marked the southern boundary of the city limits. The limits were extended from <u>Missionary</u> Avenue (<u>Twenty-Third</u> Street) to this line in 1869 (Hooke, Letter). <u>Chattanooga</u> Avenue was renamed <u>Twenty-</u> Eighth Street about 1906 (City Directory 1907).
- CHATTANOOGA CHOO-CHOO (map designation not available): On March 5, 1880, a passenger train operated by the Cincinnati-Southern Railway became the first "Chattanooga Choo-Choo." It was named by a newspaper reporter, presumably because almost all trains going south had to pass through Chattanooga. The name became famous in the 1940's after Glenn Miller's orchestra recorded the song "The Chattanooga Choo-Choo" ("Chattanooga Choo-Choo").
- CHERRY STREET (285D): One of the first nine north and south streets laid out and named in 1838 by Patty of Kingston, Tennessee. He was commissioned to survey the 240 acres of land near Ross's Landing (Chattanooga). Eight of the nine streets follow an arboreal theme (Armstrong, <u>The History</u> I: 133). (See also <u>Cedar</u> and <u>Market</u> Streets and Appendix B.)
- CHESTER STREET (Appendix D): The original name of the portion of <u>Adams</u> Street north of <u>Main</u> Street. Because the street was in a section of property owned by the attorneys S. A. Key and Theodore Richmond, the street was probably named for

Chester D. Richmond, the younger of the two sons of Richmond ("Death Claims Richmond").

Chester D. Richmond became a prominent realtor and industrialist in Chattanooga. He was the Vice President of the Price Evans Foundry as well as the manager of Chattanooga Stove Works (Govan "Over My Shoulder"). (See also <u>Bessie</u> Street.)

- CHESTNUT STREET (285D): This street was one of the first nine north and south streets laid out and named in 1838 by Joseph Patty of Kingston, Tennessee, who was commissioned to survey the 240 acres near Ross's Landing. Eight of the nine streets follow an arboreal theme (Armstrong, <u>The History</u> I: 133). (See also <u>Cedar</u> and <u>Market</u> Streets and Appendix B.)
- CHOO-CHOO BOULEVARD (285B): This name is the honorary one given to <u>Market</u> Street because the Choo-Choo entertainment complex is located at the south end of it (Frank).
- CLARK STREET (286C): Although the origin of this name could not be positively determined, it is probably an honorary one commemorating Charles Dickens Clark, a Chattanooga attorney who became a District Judge in 1895. Several factors make him the most likely source for the street's name. First, Clark owned a number of lots on and near the street. For example, between 1885 and 1892 Judge Clark bought and sold about seven tracts of land in the area of the future Clark Street (<u>Deed Books</u> 44:18, 103, 578; 46: 533; 65: 365; 104: 67; 107: 361). In addition, Theodore Richmond whose property the street crossed when it was named was one of Clark's law partners in the mid 1880's in the firm Key, Richmond, and Clark ("Judge Clark" 1). Finally, that someone would name a street for Clark seems probable because he was well-known and liked by his colleagues as well as other influentialmen like Adolph Ochs, who was instrumental in securing the judgeship for Clark. Apparently much of the town shared the excitement of his appointment as a District Judge. According to newspaper accounts of the day, when the news arrived in the city many people congratulated "Everybody was delighted and words of Clark: commendation were heard on every hand throughout the city. . . . Every lawyer in Chattanooga came to express his pleasure. . . ("Judge Clark" 2).

One of the most interesting points in the account of Clark's appointment is that Chattanoogans knew the decision of President Cleveland before it was announced to Congress. The President telegrammed the information to Adolph Ochs. He was Clark's most fervent supporter as well as the president's friend. The telegram from the White House simply stated, "Your friend's name goes in today" ("C. D. Clark" 1). Clark served as a District Judge until March 15, 1908, when he died of tuberculosis at the age of sixty-one (<u>History of the</u> <u>Sixth Circuit</u> 123).

CLIFT STREET (Appendix D): Renamed <u>Douglas</u> Street in 1923 ("New Names"), <u>Clift</u> Street which ran from <u>East</u> <u>Tenth</u> to <u>Foundry</u> Alley got its name from the Clifts, a colorful pioneer family in Hamilton County. The street was named because it began at property owned by a member of the family, Moses H. Clift. It probably crossed some of the other landholdings of the family because they owned property in the area of <u>King</u> Street and what became <u>Clift</u> Street (<u>Deed Book</u> 20: 617).

Major Moses H. Clift was a son of the pioneers William and Nancy A. (Brooks) Clift. In addition to being a successful attorney and businessman, he invested in much real estate in the county. Because he owned several tracts near Clift Street he was probably the member of the family for whom the street was named (<u>Deed Books</u> 20: 618; 21: 573; 22: 743, 746; 43: 666). A prominent businessman, Major Clift held stock in numerous companies in and near Chattanooga. He was an original stockholder in the Chattanooga Gas Light Company, the Lookout Ice Company, the Chattanooga Stove Works, the Chattanooga Steamboat Company and an original director and stockholder in the Chattanooga Electric Light Company. He was the president of the Soddy Coal Company and the Walden's Ridge Coal Company as well as the Oita Coal Company in Arkansas. Major Clift also served as treasurer of the City Board and was an Alderman for Chattanooga. Married twice, his first wife, Attie Cooke, died in 1876. His second wife, whom he married in 1883, was Florence V. Parrott of Cartersville, Georgia ("Biographical Sketches" 2). The Clifts' home was on the present site of the Interstate Life and Accident Insurance Company ("Actor Clift's Father").

The original Clift settlers in Hamilton County, Colonel William and Nancy A. (Brooks) Clift, had four sons and three daughters, several of whom stayed in Hamilton County. The family owned property in the area for at least a century. Colonel Clift began buying acreage near Soddy Creek in 1826 (Deed Book 1: 79). Through the years he bought an enormous amount of land in Hamilton County. For example, he and his brother-in-law Robert C. McRee bought several thousand acres in 1835 (Armstrong, The History I: 104). In the 1850's Clift and William Stringer (the namesake for Stringer's Ridge) owned the entire property of Moccasin Bend (<u>Surveyor's Book</u> 189). In addition, the Clift family owned much land in Chattanooga (<u>Deed Books</u> 20: 617-18; 21: 573; 22: 743). Even as late as the 1950's, Clift's heirs fought a court battle with two land companies for mineral rights to 11,000 acres and surface rights to 10,000 acres ("Clift Land Suit").

During the Civil War Colonel Clift fought on the side of the Union. Two of his sons were Unionists and two were Rebels like the husbands of his three daughters. He first organized a company of cavalry on his planta-Although he and his men were forced to flee tion. Soddy, he continued to fight throughout the war under various leaders. He was imprisoned twice, the first time for disobeying an order to retreat. The popular Unionist did not remain jailed long, however. President Lincoln had him released in order to keep Union loyalties strong in Tennessee. After his release. Clift reported to the President in Washington, D.C. There Lincoln commissioned him to raise a regiment in Scott County, Tennessee, which he did successfully. Having Confederate sons both hurt and helped him. His son Major Moses Clift arrested him on October 14, 1863. between Chattanooga and Knoxville (Shepherd "Grotesque War"; Armstrong "Col. Clift"). However, when Clift was later imprisoned in Atlanta, the same son along with the other Confederate one managed to have him released (Shepherd "Grotesque War").

One of the Clift descendents was the actor Montgomery Clift. He was the great-grandson of William and Nancy Clift, the grandson of Moses H. Clift, and the son of William Brooks Clift, a New York banker ("Actor Clift's Father").

- COCAINE ALLEY (map designation not available): According to James "Daisy" Spencer who was interviewed by Zeke Lake, a reporter for the <u>Chattanooga Times</u>, this dead-end alley got its nickname because the prostitutes of the area sniffed cocaine. It was a high crime area near <u>Ninth and Pine</u> Streets which extended close to <u>Poplar</u> Street (M1). The area is no longer there; the streets were obliterated when Interstate 24 was built.
- COLLINS STREET (286C): The origin of this name could not be ascertained. This short street runs from <u>East</u> <u>Third</u> down to <u>East Fifth</u> Street.
- COWART STREET (305D): This street was named for Thomas Cowart who was one of the representatives for the Cherokees in Washington, D. C., in the late 1880's

(Brown "These Men"). His father was Major John Cowart, a well-respected man who was elected to the legislature. His mother, Cynthia Pack Cowart, was Cherokee ("In Ye Good Olden Time"). Cowart was also a member of the Cherokee National Council (Wiltse, History I: 15).

CRAVENS STREET (Appendix D): This street was named for an early Chattanooga businessman, Robert Cravens. His name is still well-known in Chattanooga because his home--Cravens House--on the side of Lookout Mountain is open to tourists. He and his second wife built the home after they moved to the city in 1849 (Livingood, <u>A History</u> 137). Although Cravens was involved in several businesses, it was because of his connection with the East Tennessee Iron Manufacturing Company that a street was named for him. The street crossed property owned by the foundry, and Cravens was the manager of the company (Cravens; <u>Real Estate Plat Book</u> 10).

In one of Cravens' early businesses, one of his partners was Jesse Lincoln who was Abraham Lincoln's cousin. Interestingly, Lincoln's primary capital for the venture was his slaves (Cravens). (See also Foundry Alley.)

- CROSS STREET (Appendix D): Bearing a descriptive name, this street crossed the west side of Cameron Hill, connecting <u>Hill</u> and <u>West Sixth</u> Streets. In 1923 <u>Short</u> Street became an extension of <u>Cross</u> Street. The urban renewal program of the 1960's obliterated <u>Cross</u> Street from Cameron Hill (Collins). (See also <u>Golden Gateway.</u>)
- CYPRESS STREET (285D): Although only a tiny portion of this street still exists, it was one of the first nine north and south streets laid out and named in 1838 by Patty of Kingston, Tennessee. He was commissioned to survey the 240 acres near Ross's Landing (Chattanooga). All of the north and south streets except <u>Market</u> have arboreal names (Armstrong, <u>The History I: 133</u>). The southern end of <u>Cypress from West Ninth</u> to <u>Montgomery</u> Avenue (<u>Main Street</u>) was originally called <u>Burch Street ("New Names"</u>). (See also <u>Burch</u>, <u>Cedar</u>, and Market Streets and Appendix B).

D

D STREET (Appendix C): Running south from McCallie Avenue,

this street was one of five which were designated originally with letter names. <u>D</u> Street was eventually considered only an extension of <u>Douglas</u> and was renamed in 1912 (Wilson 333). (See also <u>A</u> Street).

- DEWEY STREET (Appendix E): The origin of this name could not be determined. There were two streets named <u>Dewey</u>. One was located between <u>East Eighth</u> and <u>East Ninth</u> Streets; it ran west from <u>Georgia</u> Avenue to <u>Lindsay</u> Street. That road became <u>Market</u> Square ("New Names") and later <u>Patten</u> Parkway ("Parkway's Name"). The other <u>Dewey</u> Street is shown on plat maps but is not listed in any other source. It was later renamed Acme. (See also Acme Street.)
- DOUD STREET (Appendix D): <u>Doud</u> was renamed <u>Wiehl</u> in 1896 (<u>City Directory 1897</u>) because it was a short extension of that street.

<u>Doud</u> was named for Edward Doud, a Chattanooga businessman who was prominent in the 1870's and early 1880's. In the 1880's Doud was the General Manager and Treasurer of the Citico Furnace Company which was located just east of the street where it intersected the East Tennessee, Virginia, and Georgia Railroad tracks (<u>City Directory 1884-85</u>). The large company which covered approximately thirty acres had the following influential men as its other officers: President, Hiram S. Chamberlain; Secretaries, John Hart, J. F. Loomis, and D. P. Montague (<u>History of</u> <u>Tennessee</u> 880). In the 1870's before he was affiliated with Citico Furnace, Doud was the Superintendent of the Chattanooga Iron Company (Parham 40). (See also <u>Wiehl</u> Street.)

DOUGLAS STREET (286C): The origin of this name could not be ascertained. It is possible that it was named for the Civil War orator Stephen A. Douglas. He visited the city on October 29, 1860, during his tour of the South. Crowds of people greeted him enthusiastically at the depot along with three bands and a military troop detachment (Govan and Livingood, <u>The Chattanooga</u> 173). The portion of <u>Douglas</u> south of <u>McCallie</u> Avenue was named <u>D</u> Street until 1912 (Wilson 333). (See also A and <u>D</u> Streets.)

E

E STREET (Appendix D): Running south from <u>McCallie</u> Avenue, this street was one of five which were designated originally with letter names. In 1912 E Street was renamed <u>University</u> because it led to the University of Chattanooga (Wilson 333). (See also <u>A</u> Street.)

- EARLY STREET (Appendix C): This street was named because it ran past the property of John S. Early. Early owned a home on a lot at the corner of <u>Early</u> and <u>Leonard</u> (<u>Tenth</u>) Streets. The lot was 100 feet wide facing <u>Early</u> Street and 239 feet deep. When he sold the property to Dr. Joseph S. Gillespie in October of 1853, the street was called <u>Early</u> in the deed (<u>Deed Book</u> 10: 124). Whether he named it himself or whether someone else named it simply because it passed his home could not be determined. The street was taken over by Interstate 24 in the 1960's.
- EAST END (Appendix D): Originally called <u>Ruohs</u>, this street was renamed about 1884 because it formed the eastern boundary of the city (<u>City Directory 1885</u>). The line the street followed became the boundary in 1869 (Hooke, Letter).

The East End Land Company was formed soon after the street was renamed. It was a large real estate company which owned about 1,000 acres on the eastern side of the city. The organizers of the company were especially interested in selling land to manufacturers who would begin businesses in the area (Wilson 232). (See also <u>Central</u> Avenue and Ruohs Street.)

- EAST EIGHTH STREET (285D): This portion of <u>Eighth</u> Street begins at <u>Georgia</u> Avenue and extends east through the city. It was originally called <u>Gilmer</u> (Appendix D). In the mid-1890's it was renamed <u>East Eighth</u> according to the <u>City Directories</u> for 1894 and 1895. <u>East Eighth</u> has also had two nicknames. The area around it was first known as <u>Irish</u> Hill. Later the street was nicknamed <u>Limerick</u>. (See also <u>Gilmer</u>, <u>Irish</u> Hill, and <u>Limerick</u>.)
- EAST FIFTH STREET (285D): Even though it is an extension of <u>Fifth</u> Street, <u>East Fifth</u> has been considered a separate road since the early days of the city. Once called <u>Caroline</u>, it became known about 1887 by its numerical name (<u>City Directory 1886-7</u>). Before the Civil War, Reece Brabson owned a considerable amount of the land the street crossed, and at that time it was known as <u>Brabson</u> Hill (Wilson 55). (See also <u>Brabson</u> Hill, <u>Carolina</u>, and <u>Caroline</u> Streets and Appendix C.)
- EAST FOURTH PLACE (286C): Originally named <u>Blair's</u> Alley, the block-long street was renamed in 1966. Once a fashionable area, the old homes had deteriorated and

the street had become a high-crime area. After residents cleaned up their neighborhood, they petitioned for the name change because they wanted a name which was not associated with the old reputation of the alley ("No More Blair's Alley"). (See also <u>Blair's</u> Alley.)

- EAST FOURTH STREET (286C): The portion of <u>Fourth</u> known as <u>East Fourth</u> begins at <u>Georgia</u> Avenue and extends east through the city. In the early days of the city, it was known as <u>Mott</u> Street. Several fine homes were located on the street including that of Francis Marion Walker, the district attorney general (Wilson 53). The name was changed in 1912 to the numerical name for uniformity (Wilson 333). (See also <u>Fourth</u> and <u>Mott</u> Streets.)
- EAST NINTH STREET (285D): <u>East Ninth</u> Street officially became a part of <u>Ninth</u> Street on April 19, 1882 (Case 232). Before that date it was known as <u>Branham</u>. One hundred years later, in 1981, it became part of <u>Martin Luther King</u> Boulevard when <u>Ninth</u> Street was renamed to honor the Civil Rights leader assassinated in 1968 ("City Reverses").

East Ninth Street has been populated mostly by blacks since the Civil War. One of the first black churches in Chattanooga, the First Congregational, was located at the corner of East Ninth and Lindsay Streets. It was organized by E. O. Tade (Wilson 160). (See also Branham Street and Tadetown.)

EAST TERRACE (Appendix D): Located on the eastern side of Cameron Hill, this street was one of the most exclusive residential areas in the city in the late 1800's. It became such a fashionable neighborhood because ex-Federal officers who settled in Chattanooga after the Civil War developed the area. They bought the strip of land and sold lots only to other officers or friends. Influential people such as Theodore Montague, H. Clay Evans, Dwight P. Montague, Morrow Chamberlain, H. S. Chamberlain, General Wilder, and Xenophen Wheeler owned beautiful homes on the street (Armstrong "Cameron Hill"). These people were known as "those rich Yankees on East Terrace" (Brading).

After Cameron Hill was razed in the 1960's in an urban renewal project, this street no longer existed (Collins). (See also <u>Cameron</u> Hill and <u>Magazine</u> Street.)

EAST THIRD STREET (285D): <u>East Third</u> was originally known as <u>Harrison</u> Street. The name was changed to the numerical one about 1912 (Wilson 333). (See also <u>Harrison</u> Street.)

- EAST TWENTY-SECOND STREET (305A): This extremely short street was once called <u>Patten</u> Street. It appears on the plat-map of 1889 with that name which it retained for many years. It was given a numerical name about 1906 (<u>City Directory 1907</u>; <u>Atlas of the</u> City 9). (See also Patten Street.)
- EIGHTH STREET (285D): This street was one of the first nine east and west streets laid out and named in Chattanooga after land near Ross's Landing was sold to the public in 1837 as part of the Ocoee Land District. The eighteen streets in the tiny town were laid out by Joseph Patty of Kingston, Tennessee, and named by Dr. Milo Smith. The east and west streets were given numerical names (Livingood, <u>A History</u> 108).

Designated <u>Eighth</u> Street in the original survey, it has never been known by any other name; but its eastern end was originally called <u>Gilmer</u>. It was also nicknamed <u>Irish Hill and Limerick</u>. (See also <u>Cedar</u>, <u>Gilmer</u>, <u>East Eighth</u>, and <u>Limerick</u> Streets and <u>Irish Hill</u>.)

- EIGHTEENTH STREET (305B): Originally known as <u>Aiken</u> Street, this street was renamed about 1906 (<u>City</u> <u>Directory 1907</u>). (See also Appendix H.)
- ELEVENTH STREET (305B): Before its name was changed to a numerical one this street was named <u>Gillespie</u>. (See also <u>Gillespie</u> Street.)
- ELM (Appendix D): Elm Street was one of several destroyed when Cameron Hill was graded during the city's Urban Renewal Program of the 1960's. It was named in keeping with the arboreal theme of the original north and south streets of the city. (See also <u>Cedar</u> Street.)
- ELYRIA STREET (Appendix E): This street was probably named by Parks Foster who moved to Chattanooga from Elyria, Ohio (Wiltse, <u>History</u> I: 91). Foster owned the property the street crossed. He purchased it in 1873 along with other vast tracts of land for \$3,007, the amount that John C. Stanton (the owner of the elaborate Stanton House) owed on the property in taxes for 1872 (<u>Deed Book</u> 27: 4). <u>Elyria</u> became part of <u>Thirteenth</u> Street about 1906 (City Directory 1907).

EVANS STREET (285C): This short street on Cameron Hill was probably named by or for H. Clay Evans, a prominent Chattanoogan who owned a mansion on the hill. He built it in the 1880's for \$20,000 (Wilson 179).

Evans owned the Anchor Flouring Mills which were the south's largest in the 1880's. He was also the chief stockholder and manager of the Chattanooga Car and Foundry Company and a large stockholder of the Lookout Mountain Inclined Railway Company. In addition, he was involved in the management of the Roane Iron Works and of the Alabama and Chattanooga Railroad. He became the mayor of the city in 1881 and 1882. He also served as chairman of the local board of education (<u>History of Tennessee</u> 860, 939).

He was elected to Congress in 1888 from the Third Congressional District, was almost elected governor in 1894, and came close to getting the nomination for vice president on the Republican ticket in 1896. President Benjamin Harrison appointed him the first assistant postmaster general; President McKinley appointed him commissioner of pensions; and President Theodore Roosevelt appointed him to the office of consul general in London. In 1905 Evans returned to Chattanooga (Wilson 169, 171, 265).

F

- FAIRVIEW AVENUE (306A): Because <u>Fairview</u> Avenue was one of the main streets in a residential development, it was given this commerically appealing name. The neighborhood, known as <u>Park Place</u>, was created in the 1880's by a group of investors (Wilson 227). The other primary street which <u>Fairview</u> paralleled was <u>Park Avenue</u> (Atlas of the City 5).
- FANNIN STREET (Appendix D): This street ran south from <u>Gillespie</u> (West Eleventh) to <u>Frank</u> (Fourteenth) Street. In 1923 it was renamed <u>Pine</u> to correspond with the name of the street to the north of it ("New Names"). The street no longer exists, however. It disappeared during the urban renewal program of the 1960's (Collins).

<u>Fannin</u> was probably named for a member of the prominent Fannin family of Georgia. Although they owned no property in Chattanooga and were not involved in the city, they were relatives of the Tomlinson Fort

family who owned a great deal of land in the area including that which Fannin Street crossed (Case The Fort and Fannin families became relatives in 233). 1824 when Colonel Tomlinson Fort married Martha Low Fannin (Fort, Kate 226). The street may have been named for Martha Fannin or her family. That she wanted to name a street for her family is plausible because she and her husband were quite fond of one of her uncles in particular--Abram B. Fannin. He served with Colonel Fort in the War of 1812 (Fannin, A. B. 1 and Apparently a strong bond existed between the three 2). people. In 1824 before the Forts were married, Martha Fannin wrote a letter to her future husband which indicates that closeness:

You say I ought to love my Uncle. You cannot conceive how much I am indebted to him for everything. What I am he has made, every feeling and thought. . . But his affection I value more than anything on earth. and [sic] I would not forfeit it for my life. . . I cannot convey to you what my feelings are in regard to him. It is warmer than friendship for no other--and it is not so engrossing as love (Fannin, M. L.).

The circumstances of the naming of the street could not be determined. However, Tomlinson Fort, Junior may have suggested the name after he moved to Chattanooga in 1865. He moved to the city because his father had died in May of 1859, and his mother wanted him to manage his father's plantation and real estate holdings in the city (Fort, Kate 37, 89). The younger Fort became mayor of the city in 1875 and served on the Board of Public Works for a decade (Fort, Kate 90). (See also Fort Street.)

- FIFTH STREET (285D): <u>Fifth</u> was one of the first nine east and west streets laid out and named when the newly formed city of Chattanooga was surveyed by Joseph Patty in 1838. Like its companion streets, it was given a numerical name (Armstrong, <u>The History I 133</u>). (See also <u>Brabson Hill</u>, <u>Carolina</u>, <u>Caroline</u>, <u>East Fifth</u>, and <u>Cedar</u> Streets.)
- FIRST STREET (285D): First Street was laid out and named when the newly formed city of Chattanooga was surveyed by Joseph Patty of Kingston, Tennessee, in 1838 (Armstrong, <u>The History</u> I: 133). (See also <u>Cedar</u>, <u>Eighth</u>, and <u>Water</u> Streets and Appendix B.)

FISHER STREET (Appendix D): The origin of this name could

not be ascertained. <u>Fisher</u> ran from <u>Tower</u> (<u>Twentieth</u>) Street to <u>Missionary</u> Avenue (<u>Main</u> Street). It was renamed <u>Read</u> Avenue about 1913 when the limits of that street were extended south to Main (<u>City</u> Directory 1914).

- FIVE POINTS (285D): Named since the early days of Chattanooga's history (Wiltse <u>History</u> I 58), it was created by the intersection of five streets: Chestnut, two sections of Ninth, Carter, and Boyce. (Today Carter, two sections of Ninth and two of Chesnut make up the intersection.) The business and residential area around the intersection became known as Five Points also. W. L. "Los" Duggar, an engineer on boats on the Tennessee River who worked for Chief John Ross, reportedly bought much of the land in the Five Points area for two barrels of whiskey. Duggar lived in Chattanooga from 1836 to 1908. In the earliest days of the city, Five Points was the primary black community. The eastern and western portions of Ninth Street were populated only by white settlers (Lake M1). (See also Branham, James, and Ninth Streets.)
- FLORENCE STREET (Appendix C): An old street in Chattanooga, <u>Florence</u> was one of three streets named for the daughters of Colonel James A. and Mary Massengale Whiteside (Armstrong <u>The History</u> I: 178). The street was renamed <u>College</u> in the early 1920's ("New Names"). (See also <u>Helen</u> and <u>Penelope</u> Streets.)
- FLYNN STREET (285D): Originally spelled <u>Flinn</u>, this street was named for William G. Flinn who owned property on the street ("Death of One"). Flinn was born in Carter County, Tennessee on October 1, 1823. His family moved to Kingston, Tennessee. There he married Candice Ann McCall. During the Civil War, Flinn fought with the Tennessee infantry until 1863 when he was discharged because of a wound he received in the Battle at Murfreesboro. In September of that year he joined the infantry again. After the war the Flinns moved to Chattanooga where they purchased a number of lots including the one on <u>Flinn</u> Street where they lived ("Death of One"). (See also Appendix D.)
- FORSTNER STREET (285D, 286C): This street was probably named for the two brothers, Charles and Joseph C. Forstner who owned the Chattanooga Automobile Company. When it opened in 1905, the company had the only automobile garage in the city. For twenty years

prior to opening the car dealership, Joseph Forstner had owned a grocery store at 301 <u>East Sixth</u> Street (<u>Chattanooga Up-to-Date</u> 4; Wilson 290).

FORT STREET (305B): An old street, Fort was named for Tomlinson Fort, a Georgian who invested in a great deal of land in Chattanooga when it was first offered for sale after the Cherokee Removal. He and Samuel and George Williams along with the banker Zachariah B. Hargrove organized the Hargrove Land Company on February 5, 1838. Through their company they purchased vast acreage. Fort also joined the Hines Company, another land syndicate, which bought additional tracts of land (Govan and Livingood, <u>The Chattanooga</u> 111-12; Wilson 31).

Although no one in the Fort family lived in Chattanooga until after the Civil War, the Forts have been well-known Chattanoogans since that time. The first to live in the city was Tomlinson Fort, Jr., who moved to the area in 1865 to manage the family's plantation and real estate holdings. In 1875, only a decade after moving to the city, the younger Fort became mayor of Chattanooga. He later served on the Board of Public Works for many years (Fort, Kate 37, 39, 90). The Fort family has remained prominent. One of their descendents, George Fort Milton, Jr., owned and edited the Chattanooga News from 1912 until the 1940's (Mitchell). He married Alice Warner who was the granddaughter of Joseph Warner, the namesake for Warner Park. (See also Fannin and Gilmer Streets and Appendix C.)

- FORT CREIGHTON (map designation not available): Named for Colonel William R. Creighton of the Seventh Ohio Brigade who was killed at Ringgold, Georgia, on November 26, 1863, it was renamed Fort Wood during the war. The earthen redoubt was located on a hill between East Fourth and Vine Streets ("Historic Points"). (See also Fort Wood neighborhood.)
- FORT WOOD neighborhood (map designation not available): This elegant old residential area got its name from the Civil War redoubt which stood until the 1880's, covering approximately a city block. The earthen fortress, built by Union troops about 1863, was originally named Fort Creighton ("Historic Points"). It was soon renamed for General Thomas Wood. Deep ditches surrounded the fort which contained a magazine ("Forts that Once"). The Fort Wood redoubt was used by General Grant as an advance point. Civil War cannons are on some of the lawns, indicating their positions during the war (Morgan).

The large homes in this once-exclusive neighborhood were built primarily between 1880 and the early 1900's. Some of the prominent Chattanoogans who lived in the area were the following people: George Fort Milton, Jr., the editor of the <u>Chattanooga News</u> from 1912 until the 1940's²; Major Joseph Warner, the owner of the Chattanooga Street Railway and a member of Chattanooga's first city commission; T. C. Thompson, the mayor of Chattanooga from 1909 to 1915; Samuel R. Read, the owner of the Read House; Ed Watkin, a land developer; Jo Conn Guild, an engineer and the co-founder of the Chattanooga and Tennessee River Power Company; J. Fred Ferger, a real estate developer; and William G. McAdoo, an attorney who lost so much money in an investment that he had to borrow enough money from C. A. Lyerly to move to New York but then became the builder of the Holland (now McAdoo) Tunnel under the Hudson River. McAdoo later became Secretary of the Treasury under President Wilson; by his second marriage he became Wilson's son-in-law (Mitchell; Pound $\overline{49}$).

At the height of Fort Wood's popularity, the cost of property was phenomenal. One small lot only 50 feet wide bought by Nesbit Wingfield--an executive with the Lookout Water Company--cost \$5,000 in the early 1880's (Kelly). However, between the 1950's and the 1970's the homes decayed dramatically. Not until a movement to restore the old mansions began in the 1970's was the area again popular. Many homes are currently on the National Register of Historic Places and have been restored to their first grandeur (McDonald). The boundaries of the redevelopment projecct for the neighborhood are Central Avenue on the east, McCallie Avenue on the south, Palmetto on the west, and Third Street on the north. The main streets are <u>Vine</u> Street, <u>Fort Wood Place</u>, <u>Clark</u>, Oak, and Fifth Streets (Morgan).

- FORT WOOD PLACE (286C): This street was given its name because it is one of the major streets in the Fort Wood residential area. Running north from <u>McCallie</u> Avenue to <u>East Third</u>, it was a very fashionable address in the late 1800's and the early 1900's (Morgan). (See also Fort Wood neighborhood.)
- FORTWOOD STREET (286C): A desirable address from the 1880's to the 1930's, this street crosses the Fort Wood neighborhood (Mitchell). (See also Fort Wood neighborhood.)

^ZMrs. Milton was the first woman to attend the Democratic National Convention after it was opened to women (Gaston).

- FOSTER STREET (305B): On November 1, 1873, Foster was named by the Aldermen of the city. The name was suggested by Parks Foster who owned the land the street crossed (Case 248). Although the city officials named it as a separate street, it has always been considered a continuation of <u>C</u> (<u>Mabel</u>) Street (<u>City Direc-</u> tory 1889 and 1986).
- FOUNDRY ALLEY (305B): Although this alley is not named on maps until 1889, it is named in a deed in 1871. In the transaction recorded in the deed, the East Tennessee Iron Manufacturing Company is selling six acres of land to Thomas Webster, the owner of Webster's Foundry. The property is described as following the line of King Street to Foundry Alley (Deed Book 21: 669).

Undoubtedly, the alley was named because it crossed property owned by the East Tennessee Iron Manufacturiang Company. Started by an act of the Tennessee State Legislature on November 27, 1847, the large iron company began production in the early 1850's (Govan and Livingood, The Chattanooga 165). The incorporators were wealthy, prominent men from Georgia, South Carolina, and Tennessee. Ker Boyce, the South Carolinian who purchased vast acres in Chattanooga; Farish Carter of Georgia, another Chattanooga land speculator; George Crawford, who was governor of Georgia when the Western and Atlantic Railroad was constructed; John P. King, the presi-dent of the Georgia Railroad and Banking Company as well as a United States Senator from Georgia; and J. Edgar Thomson, an engineer who had been appointed chief engineer of the Georgia Railroad in 1832, comprised the part of the founders who were not from Tennessee. The others involved in the incorporation of the company were from Chattanooga: James A. Whiteside, who became president of the local company; Robert Cravens, who became the manager of the local company; and six others (Govan and Livingood, The Chattanooga 164-65; Acts of the State 48).

That <u>Foundry</u> Alley was not named for an earlier foundry on the site is certain because the property was privately owned by Benjamin Rush Montgomery until 1850 when the East Tennessee Iron Manufacturing Company purchased it from him (<u>Deed Book</u> 8: 209).

FOURTEENTH STREET (305B): Before its name was changed to the numerical one, it was called <u>Frank</u> Street (Armstrong <u>The History</u> II 179).

- FOURTH STREET (285D): One of the original streets, <u>Fourth</u> was laid out and named when Patty of Kingston, Tennessee, surveyed the land around Ross's Landing in 1838 (Armstrong <u>The History</u> I 133). (See also <u>Cedar</u> and <u>Mott</u> Streets and Appendix B.)
- FRANK STREET (Appendix D): The origin of this name could not be ascertained. On early maps its companion streets on its eastern end are <u>Hooke</u>, <u>Van Dyke</u>, and <u>Johnson</u> Streets. <u>Frank</u> was later renamed <u>Fourteenth</u> Street (Armstrong, <u>The History</u> II 179).
- FULTON STREET (285C): The certain origin of this name could not be determined, but it is possible that it was named for William D. Fulton who was a mayor of Chattanooga before the Civil War. However, he moved to Atlanta during the war and did not return to the city (McGehee 134). The date the street was named is unknown; however, it was named before 1880 since it is listed in the <u>City Directory</u> published that year.

G

- GAS STREET (305B): This street was named because it ran in front of the Chattanooga Gas Light Company. It was known first as <u>Gas House</u> Street (<u>City Directory</u> 1899; <u>Atlas of the City</u> 6).
- GATEWAY AVENUE (285D): A relatively new street, this one was laid out and named in the 1960's during the vast urban renewal project of the west side of downtown Chattanooga. Undoubtedly, the name was chosen because the street was one of the major ones in the redeveloped area which was named Golden Gateway ("West Side"). (See also Golden Gateway.)
- GEORGIA AVENUE (285D): Giving a main road in the heart of a city the name of a neighboring state seems peculiar. However, the state of Georgia was much more to the new city of Chattanooga than a mere neighbor. It held the power to make the tiny town a railroad nucleus by terminating the Western and Atlantic Railroad there or make the infant city die without the business the railroad would attract. City officials and real estate investors understood Georgia's crucial role. During construction of the railroad, landowners with much at stake such as James A. Whiteside visited Georgia to encourage completion of the project (Govan and Livingood, The Chattanooga 130-31). City officials even sold property to Georgia in what would be the heart of the future city. For a long time the city of Chattanooga rented land in their own town from Georgia: land

between <u>Market</u> Street and <u>Georgia</u> Avenue south of <u>Tenth</u> Street (Case 262). Even as late as 1926, when the city wanted to lengthen <u>Broad</u> Street, the court battle with Georgia had its roots in the land sold to that state during the push to attract the railraod (Sironen).

GILLESPIE STREET (Appendix C): The original name of Eleventh Street, Gillespie was named for Dr. Joseph Strong Gillespie, an early physician and landowner in Chattanooga (Hale and Merritt 8: 2341). Dr. Gillespie was born in Rhea County, Tennessee, on March 18, 1821 ("Necrology"). His father, George Gillespie, owned a large homestead called Euchee (the Indian name meaning old fields), as well as other vast tracts of land. In fact, he was one of Tennessee's largest landowners. For most of his formal education, Gillespie was tutored at home; he later graduated from the university in Louisville, Kentucky. Immediately after graduation, Dr. Gillespie formed a partnership with Dr. Milo Smith in Chattanooga (Hale and Merritt 8: 2336). The two doctors remained partners until 1860 when Gillespie retired because of an injury which kept him from riding on horseback to make housecalls ("Necrology"). At the beginning of the Civil War, Gillespie was imprisoned because he was an outspoken Southern sympathizer. When he was released during the war, he and Dr. Smith cared for Confederate prisoners in Chattanooga. After the war ended, the doctor remained at his estate near Missionary Ridge.

Gillespie married Penelope Porter Whiteside, the daughter of Colonel James A. and Mary Massengale Whiteside of Chattanooga. They had nine children, only five of whom lived past infancy: James W., who married Viriginia Swan of Chickamauga, Georgia; Anna Penelope, who married John A. Hooke of Chattanooga; Joseph Anderson, a civil engineer in Chattanooga; Jean Neilson, who married G. Allison Holland of Lexington, Kentucky; and Florence, who died in 1890 (Hale and Merritt 8: 2337).

- GILMER STREET (Appendix D): The Tomlinson Fort family named this street to honor George R. Gilmer, who was the governor of Georgia during the timed the decision was made to put the terminus of the Western and Atlantic Railroad in Chattanooga. The Forts and the Gilmers were friends (Milton). <u>Gilmer</u> became a part of <u>Eighth</u> Street about 1894 (<u>City Directory 1895</u>). (See also <u>East Eighth</u>, <u>Irish</u> Hill and <u>Limerick</u>.)
- GOLDEN GATEWAY (305B; 285D): This is the name of the 340 acre area bounded on the north by the Tennessee River, the south by <u>Main</u> Street, the west by the River and

the east by <u>Chestnut</u> Street. The area includes <u>Cameron</u> Hill. Because many of the older homes and businesses in this area had decayed drastically by the 1950's, city officials developed an extensive urban renewal plan for it. By the 1970's most of the area had been cleared, new roads had been laid, and new buildings and apartments constructed (Gibson, "CHA").

The name of the redeveloped area was chosen out of 900 entries submitted during a contest conducted by the Junior Chamber of Commerce. The anonymous winner donated his prize of \$100 to the University of Chattanooga ("West Side"). (See also <u>East Terrace</u>.)

- GREEN STREET (306A): The origin of this name could not be ascertained.
- GRIFFIN STREET (Appendix C): An old street, <u>Griffin</u> was named because it crossed property owned by Joseph J. Griffin (Case 248). Griffin purchased the property in 1839 when land was first sold in Chattanooga (Armstrong, <u>The History</u> I: 134). He owned it for a number of years and may have named the street. In a deed dated 1873 Griffin sells to John P. Long property described as being located on <u>Griffin</u> Street: "I convey to John P. Long, Jr., a certain piece or parcel of ground . . . being lot number eighteen on <u>Griffin</u> Street, corner of <u>Griffin-D</u> Streets in Griffins addition" (<u>Deed Book</u> 24: 669). The street was renamed <u>East Tenth</u> sometime before 1879 (Case 262).
- GROVE STREET (305A): This street was one of several streets which were wholly or partially destroyed during the 1960's when Cameron Hill was drastically graded. Only a small section of <u>Grove</u> still exists. It was originally named in keeping with the arboreal theme of the north and south streets (Collins). (See also <u>Ash</u> and Cedar Streets.)
- HAMPTON STREET (286C): This street was named for Frederick Thomas Hampton, an extremely wealthy landowner in Chattanooga as well as a highly respected civil engineer ("F. T. Hampton"). Whether Hampton named the street for himself or someone else named it to commemorate him could not be determined. Nevertheless, that it is named for him is certain because he owned the property the street crosses. He purchased the land in 1869. Six years later, in 1874, he sold a strip of it to the city of Chattanooga so that officials could extend <u>Harrison</u> Street (<u>East Third</u>) to the eastern city limits. By comparing a hand-drawn map recorded in the Deed Books of Hamilton County, showing Hampton's

real estate holdings in that area with a map of 1885, it is evident that the street was cut through Frederick Hampton's property (<u>Deed Book</u> 18: 712; 26: 710).

Hampton lived in Chattanooga on two different occasions. He first came to the city in 1868 as a civil engineer, working for the Federal government. On December 18, 1869, he married Allie Williams, the daughter of Samuel Williams, one of Chattanooga's earliest and best-known residents. While he lived in the area, he also worked as an architect. One of his accomplishments was the designing of James Hall, Chattanooga's first opera house (Hale and Merritt 8: 2067-After living away from the city for a time, 68). Hampton returned in the 1880's and began investing in real estate. He owned vast tracts in North Chattanooga, on Walden's Ridge, and in the downtown area ("F. T. Hampton"). Hampton was a descendent of Gen-eral Wade Hampton, a famous Civl War officer (Hale and Merritt 8: 2067).

- HARRISON STREET (285D): This street led to Harrison, an old community outside Chattanooga (Sironen). In 1912 the road became a part of <u>East Third</u> Street (Wilson 333).
- HELEN STREET (Appendix C): An old Chattanooga street, <u>Helen</u> was one of three streets named for daughters of Colonel James A. and Mary Massengale Whiteside. <u>Helen</u> was renamed <u>Pine</u> in the early 1920's ("New Names"). (See also <u>Florence</u> and <u>Penelope</u> Streets.)
- HENRY STREET (Appendix D): An old street in South Chattanooga, <u>Henry</u> was probably named for a member of the John G. Glass family ("Death of a Pioneer"). The street crossed property that Glass owned (Appendix H). Little has been recorded about Glass, but is known from court records that one of his heirs was named Henry (<u>Chancery Court Minutes</u> 140). <u>Henry Street</u> became <u>West Nineteenth</u> Street about 1906 (<u>City</u> <u>Directory 1907</u>).
- HIGH STREET (285D): <u>High</u> Street's name is descriptive. Before dams were built, the Tennessee River flooded the city of Chattanooga during heavy rains. The steet was named <u>High</u> because it was located above the flood plain.
- HOOKE STREET (Appendix D): When laid out originally, <u>Hooke</u> Street was a companion to <u>Johnson</u> and <u>Van Dyke</u> Streets, two others named for early settlers in Chattanooga. The origin of the name <u>Hooke</u> is intersting not only because of the importance of the <u>Hooke</u> family but also because of their inter-relationships

by marriage, as well as their ties to other very prominent families in the city.

<u>Hooke</u> Street is named for the Hooke family, pioneers in the Chattanooga area. Two brothers, Robert McGinley and John A., (the brothers of Mrs. Mary A. McCallie) moved to the city in the late 1830's. Both were involved in the Cherokee removal. Robert Hooke had been appointed commissioner for the process. After the Cherokees were gone, he set up a law firm, later becoming a judge as well as an extremely wealthy landowner (Allen, "Leaves . . . Hooke"). He and his family of thirteen children lived at Oakwood, a large colonial home near the Nashville and Chattanooga Railroad (the present-day Broad and Twelfth Streets). Judge Hooke was the division superintendent of the railroad and a major stockholder (Wilson 56). After Chattanooga was shelled in August of 1863, Hooke and his family fled by rail. For over a year they lived primarily on a passenger car which had had the seats removed. In that car they put beds and other furnishings including their piano. In several cities Judge Hooke bought houses which the family lived in until the advance of the Union army forced them farther south (Diary 7, 14). The Hookes had to stay ahead of the army because the judge was an outspoken Confederate supporter whom the Union forces wanted to capture (Allen, Leaves . . . Hooke). Judge Hooke's brother John was also a prominent Chattanoogan. In 1852 he became the city's first treasurer. He was also a justice of the peace (Wilson 57).

Although the motivation of the namer in putting Hooke, Johnson, and Van Dyke Streets together cannot be discovered, their being grouped is not inconsequential. These families were related. Judge Hooke's daughter Adelaide Louise married John B. Whiteside (Allen, "Leaves . . . Whiteside"). Whiteside's sister, Thankful Anderson Whiteside, married Colonel Abraham Malone Johnson (Allen, "Leaves . . . Johnson"). Their third child, James Whiteside Johnson, married Sue Coffin Cleage, the daughter of Thomas A. and Penelope Van Dyke Cleage (Allen, "Leaves . . . Cleage"). Judge Hooke's descendents and relatives have continued to influence Chattanooga. On April 26, 1893, Penelope Van Dyke Cleage's neice married Milton Ochs, the brother of of Adolph Ochs who owned the Chattanooga Times and later the New York Times (Van Dyke; "Family Record").

About 1906 <u>Hooke</u> Street was renamed <u>Thirteenth</u> (<u>City Directory 1907</u>). (See also <u>Johnson</u>, <u>Van</u> <u>Dyke</u>, and <u>Whiteside</u> Streets.) HOUSTON STREET (285D): This street was probably named for Sam Houston. He did not live in the city, but he visited on May 27, 1851, with John Quincy Adams. Their names are listed in the register of the Hill's Hotel (37) which was in business in the 1850's. The portion of <u>Houston</u> south of <u>McCallie</u> Avenue was called B Street until 1912 (Wilson 333).

Ī

IRISH HILL (map designation not available): The site of the first Catholic Church in Chattanooga, this area became known as Irish Hill in the 1850's because the predominantly Irish parishioners lived there near their church. The church was located at the corner of <u>East Eighth</u> and <u>Lindsay</u> Streets (Wilson 45). (See also <u>East Eighth</u>, <u>Gilmer</u>, and Limerick.)

<u>J</u>

- JAMES STREET (Appendix B): Now known as <u>West Ninth</u>, <u>James</u> Street was named for the numerous, prominent James family (Armstrong, <u>The History</u> II 178). The father of the local family was Jesse J. James, a Methodist minister and merchant whom James County, Tennessee (now a part of Hamilton County), was named for. His four sons, all of whom became prominent were George James, who became a banker in Portland, Oregon; John W. James who was a clerk and master of Hamilton County, as well as an alderman and mayor of Chattanooga; Elbert A. James, who became a lawyer in Chattanooga and a state legislator; and Charles E. James, who became a wealthy financier and industrialist in the city. Elbert A. James was the person who suggested to Adolph Ochs that he invest in the <u>Chattanooga Times</u> (Govan, "Of Books and Writers"). (See also <u>Five Points</u> and <u>Ninth</u> Street.)
- JAMES STREET (map designation not available): Later renamed <u>Leavitt</u>, this <u>James</u> Street, like the one which became <u>West Ninth</u>, was probably named for someone in the well-known James family of Chattanooga. The most remembered family member was Charles E. James, Chattanooga's first millionaire, who moved to the city in the 1850's. He was involved in the construction of the Hale's Bar Dam as well as mining ventures on Lookout Mountain and at Soddy. In addition, he owned the Belt Railway at one time, the James Supply Company, and the James Building, which is still located on <u>Broad</u> Street in the downtown area (Govan and Livingood,

The Chattanooga 348, 358, 445; Wilson 185). James is also remembered for founding the town of Signal Point. He was so well-known and liked in the city that after his death his body lay in state in the Auditorium for four hours (Patten, <u>Signal Mountain</u> 41, 47, 49).

- JEFFERSON STREET (306A): This street is one of a group named for the first four presidents of the United States. Named about 1885, they crossed property owned by Theodore Giles Montague. (See also Adams Street.)
- JOHN STREET (Appendix D): Bearing the name of a little-known resident of Chattanooga, John Street was named for John Bell Glass, the son of Captain John G. Glass. An early businessman and land speculator, Glass owned the property the street crossed ("Death of a Pioneer"). John Street became <u>Twenty-First</u> Street about 1906 (<u>City Directory 1907</u>).
- JOHNSON STREET (Appendix D): Only a small section of Johnson still exists. It was originally in a group of streets which crossed property owned by the Fort family. The other streets were Frank, Hooke, and Van Dyke. Although the reason for the choice of the name cannot be identified, it was probably named for Colonel Abraham Malone Johnson, a businessman who was involved in many ventures in Chattanooga. He moved to the city in 1851 and soon became superintendent of the Wills Valley Railroad project. During the Civil War he fought for the Confederacy. After the war, he rebuilt his destroyed home at the corner of Boyce (South Chestnut) and Hooke (Thirteenth) Streets. He and some associates bought the Lookout Waterworks, the forerunner of the City Water Company, in 1869. One of his best-known projects was the development of the area at the foot of Lookout Mountain known as St. Elmo. He and his family moved to a home he built at the base of the mountain. His wife was Thankful Anderson Whiteside, the daughter of James A. and Mary Massengale Whiteside. Their granddaughter, Penelope Johnson Allen, was a well-known local historian, as well as the State Chairman of Genealogical Records for the Tennessee Society of the Daughters of the American Revolution (Allen, "Leavess . . . Johnson"). (See also Hooke, Van Dyke, and Whiteside Streets.)
- KERR STREET (305B): This street was probably named for Ker Boyce, but the name has been misspelled through time. In addition to his other holdings, Ker Boyce owned vast acreage between <u>Rossville</u> Road (<u>Rossville</u> Avenue) and <u>Missionary</u> Avenue (<u>Twenty-Third</u> Street). (<u>Atlas of the City</u> 8). When the land was sold and divided into lots, a street must have been named for the original owner of the property. The

name was spelled correctly on the 1904 plat maps (Real Estate Plat Book 14); but later someone began spelling the name of the street with two r's. That spelling has stayed with the street. That Ker Boyce spelled his first name with one r is certain because it is given that way in important documents. In his will, for example, his first name and that of his son--Ker Boyce, Jr.--have only one r (Deed Book 57: 560). In the index to the Deed Books which was compiled by the county register's office, his name is also spelled with only one r. Finally, it is spelled the same way in his signature in the register of the Hill's Hotel in Chattanooga where he stayed on November 18, 1851 (134). Although naming a street with a man's given name rather than his surname is unusual, it was probably done in this instance because there was already a street named Boyce. (See also Boyce Street.)

KING STREET (305B): As unlikely as it seems, this steet was named for John P. King, a Georgia Senator. Even though he was not a resident of Chattanooga, he was involved in business associated with the property that <u>King</u> Street crosses (Govan and Livingood, <u>The Chattanooga</u> 164).

The major landholder in the area when the street was named was the East Tennessee Iron Manufacturing Company. Organized by an act of the Tennessee General Assembly on November 27, 1847, the company was incorporated by a number of wealthy men among whom was John P. King (Acts of Tennessee 1847-8 49). That the company or someone in it named the street is certain. First, King Street was much shorter when it was first laid out. Most of it crossed land belonging to the iron manufacturer. In fact, the foundry owned a great deal of the area between Tenth Street and the Western and Atlantic Railroad tracks which were the original boundaries of <u>King</u> Street. It was not extended south to Market until 1859 (Wiltse, History II 30, 55). Only many years later in 1873 was it extended north between Branham (East Ninth) and Griffin (East Tenth) Streets (Case 248-49).

Furthermore, the street was named while the foundry owned the property. It was unnamed when the company purchased the land and named when they sold it. They bought their holdings in the 1850's from Benjamin Rush Montgomery and James Whiteside. In the deeds of both transactions, the descriptions of the boundaries of the land include no street names (<u>Deed Books</u> 8: 209; 13: 382). However, when the foundry sold some of the land in 1879, one of the boundaries used to describe the area in the transaction was <u>King</u> Street (<u>Deed Book</u> 21: 669).

L

LAUDERDALE AVENUE (Appendix D): The name of this street was changed to <u>Baldwin</u> in 1922 because it was an extension of that street (<u>City Directory 1923</u>).

The circumstances which precipitated the naming of <u>Lauderdale</u> could not be determined positively. However, it was probably named for the early settler and landowner in Hamilton County, William Lauderdale or one of his relatives. Two brothers-James and William Lauderdale migrated to Tennessee in 1794. Some of their descendents lived in the state for the next 100 years. Both brothers were commissioned officers in the Revolutionary War, according to Lauderdale family tradition (Lauderdale 31). When the brothers moved to Tennessee, they settled in different areas. James is credited with founding Sumner County (Lauderdale 69).

William Lauderdale settled first in Rhea County, then in what became Hamilton County. When the Legislature of Tennessee created Hamilton County in 1819, Lauderdale was one of the first commissioners (Livingood, A History 88; History of Tennessee 807). At that time he lived on part of his wife's estate on Mountain Creek near the present location of Baylor School, about one mile to the west of Red Bank (Lauderdale 33). William had married the daughter of Joseph Dunham, Sr., who in 1808 had purchased 2,800 acres of land in the Mountain Creek area and on the side of Walden's Ridge. After the deaths of Dunham and his son in 1815 and 1825, respectively, Lauderdale and his wife purchased the Dunham heirs' interest in the Mountain Creek property (Lauderdale 33; Livingood, <u>A History</u> 89). He purchased 1950 acres (450 of which were on Walden's Ridge) as well as another unspecified tract on the Ridge (Deed Book 1: 59, 103, 108). After William Lauderdale's death in late 1827 or early 1828, his heirs sold much of their interest to Elisha Rogers.

The early settler's grandson, James Lauderdale, Jr., and two of his children were connected with Chattanooga. This second-generation Lauderdale invested \$50,000 in the East Tennessee, Virginia, and Georgia Railroad, part of which ran through Chattanooga; but he lost his investment. He also served in the Tennessee Legislature for several terms (Lauderdale 36). He married Mary Jane Johnson. Their daughter Addaline married James Kincannon. Their daughter Tinnie married a Mr. Spence, a resident of Chattanooga. The son of James Lauderdale, Jr., Captain James Lauderdale, is the one recorded in local histories of Chattanooga for his service in the Lookout Battery during the Civil War. Before and after the war, he worked for various railroads, one of which was the one his father had invested in. Captain Lauderdale's wife was killed in a fire in Chattanooga (Lauderdale 39-40, 41-42).

All members of this family in the United States are descendents of John (Maitland) Lauderdale, the Fifth Earl of Lauderdale of Lauder, Scotland. Their common ancestor is James Maitland Lauderdale, who came to America about 1714 (Lauderdale 27, 90).

LEAVITT STREET (305B): This street was first called <u>James</u> Street. (It is not the same <u>James</u> Street which became <u>West Ninth</u>.) It is first called <u>Leavitt</u> in the <u>City Directory</u> in 1910. (<u>Real Estate Plat Book</u> 14).

That the street was named for one of the Leavitt family members who settled in Chattanooga in 1887 seems plausible. The three men, Pierce, Charles, and George, were businessmen. Although none of them owned property on the future Leavitt Street, they did own much land within the city limits. For example, between 1890 and 1928, 141 real estate purchases were made by people named Leavitt; 128 of them were by either Pierce, Charles, or George Leavitt or one of their family members. The majority of the purchases were made by Charles. He was the general agent for the Union Central Life Insurance Company for many years and lived on Lookout Mountain ("Charles A. Leavitt"). George E., his father, also made numerous real estate transactions in the city. He lived on South Crest on Missionary Ridge ("Leavitt").

George Leavitt's brother Pierce, a businessman and educator, was probably the one that the street was named for. He began his first business, a grocery, in 1887. Several years later he opened a jewelry store on <u>McCallie</u> Avenue which he operated until his death in 1927. In the early 1890's he served as the principal of the First District School ("Pierce Leavitt"). Located at the corner of <u>Twenty-First</u> and <u>Williams</u> Streets, the school was not far from <u>James</u> Street which later became <u>Leavitt</u> (<u>Directory: Chattanooga</u> <u>Public Schools</u> 2). Very possibly the street was renamed to commemorate this early principal of the school.

- LEONARD STREET (Appendix C): This street was renamed <u>West</u> <u>Tenth</u> Street about 1906 (<u>City Directory 1907</u>). The origin of the name could not be ascertained.
- LEWIS STREET (305D): The origin of this name could not be determined because many people named Lewis have lived in or near Chattanooga, and there is not enough information about any of them to form a hypothesis. <u>Lewis Street was first named Vaughn Street</u>. The name was changed in 1871 (Case 249) to eliminate the confusion with the other <u>Vaughn Street</u> which ran between <u>West Ninth</u> and <u>Thirteenth</u> Streets.
- LIMERICK (map designation not available): The section of <u>Gilmer (East Eighth</u>) Street known as <u>Limerick</u> was nicknamed because many Irish families lived there. The length of time it was called <u>Limerick</u> is not clear, but it was known as that during at least part of the Civil War because a Dr. Stout, who was a Confederate surgeon, mentions it in a letter. To his family he writes that he lives "in a 6 room brick house on Gilmer Street, in Chattanooga, that section known as Limerick because of the large number of Irish families" (Stout 69). (See also <u>Irish Hill, Gilmer</u>, and <u>East Eighth</u> Streets.)
- LINDSAY STREET (285D): One of the oldest streets outside the original city limits, <u>Lindsay</u> bears the name of Colonel William Lindsay, who purchased 104 acres of land west of <u>Georgia</u> Avenue on January 15, 1839. Even though he died within two months after he bought the property (<u>Deed Book</u> D 36), his heirs kept much of the land until after the Civil War according to the <u>Deed Book Indexes</u>. Because the street crossed his property, its name probably denotes possession rather than commemorates him.

The portion of <u>Lindsay</u> south of <u>McCallie</u> Avenue was called <u>A</u> Street until the letter name was dropped in 1912 (Wilson 333).

- LOCUST STREET (Appendix D): This street was one of several destroyed when Cameron Hill was drastically graded during the city's urban renewal program of the 1960's. When it was laid out and named, its name corresponded with the arboreal theme of many of the first streets.
- LOOKOUT STREET (305B): Lookout has been a common name in Chattanooga presumably because Lookout Mountain has been such an important part of the city's history. Even the city's baseball team is named the Lookouts. At one time there were two streets named Lookout, this one and another which later became <u>Twenty-Third</u> Street. (See the following entry.)

- LOOKOUT STREET (map designation not available): By city ordinance passed on May 22, 1867, the name of this street located outside the original town was changed to <u>Missionary</u> Avenue (Case 254). Although the minutes of the meeting of the Aldermen for that day make no mention of the reason for the change, it was probably done to avoid confusion with the original <u>Lookout</u> Street. <u>Missionary</u> Avenue was later renamed Twenty-Third Street.
- LONG STREET (305D): Designated Long Street in an ordinance passed on January 27, 1852, this street took its name from John P. Long, the man who owned the property it crossed (Case 253).
- LOUISA STREET (Appendix D): Because many of the streets in South Chattanooga were named for members of Captain John G. Glass's family ("Death of a Pioneer"), this one probably was also. The most likely person is Louisa P. Rawlings. Listed as one of the Glass heirs in court records, she may have been his daughter (<u>Chancery Court Minutes</u> 140). Louisa was renamed <u>Sixteenth</u> about 1906 (<u>City Directory 1907</u>).

M

- MABEL STREET (286C): The origin of this name could not be ascertained. <u>Mabel</u> became the official name of the portion of <u>C</u> Street, south of <u>McCallie</u> Avenue in 1912 (Wilson 333) but was not cited as that in the <u>City Directory</u> until 1921. <u>Foster</u> Street is considered the continuation of this street toward the southern limits of the city according to the <u>City</u> <u>Directory</u> for 1986. (See also <u>C</u> Street.)
- McCALLIE AVENUE (306A): An early street which was little more than a trail at first, <u>McCallie</u> was named by travellers from the Brainerd Mission who passed the McCallie home on their way to the newly organized town of Chattanooga. They passed the impressive two-story frame house which was built for Thomas and Mary Hooke McCallie in 1841. The house, built immediately before the couple moved to the city, stood on a twenty-five acre plot. It was located where the First Centenary United Methodist Church stands (Wilson 29). The generic was officially changed from Street to Avenue on March 3, 1868 (Case 238).
- MACHINE STREET (305D): Originally called <u>Machinery</u> Alley, this street was renamed <u>Machine</u> Street in 1904 (<u>City Directory</u> 1905). <u>Machine</u> Street

began near the Chattanooga Roofing and Foundry Company and probably took its name by association. A large company, the foundry which covered several blocks manufactured metal products such as steel roofing, metal shingles and galvanized and cast iron work for skylights, columns, and awnings (City Directory 1904).

- MADISON (306A): This street is one of a group which are named for the first four presidents of the United States. Named about 1885, they crossed property owned by Theodore Giles Montague. (See also <u>Adams</u> Street.)
- MAGAZINE STREET (285C): Located on the eastern side of Cameron Hill, this street was named because it led to a magazine where materials for an iron and coke company, probably Roane Iron Company, were stored. Because this street was a continuation of the exclusive <u>East Terrace</u>, the owners of the company changed the name of the street and moved their magazine (Vaughn). <u>Magazine</u> was renamed <u>East Terrace</u> about 1889 (<u>City Directory 1889</u>). (See also <u>East Terrace</u> and Appendix D.)
- MAGNOLIA STREET (306A): <u>Magnolia</u>, an arboreal name, is a common kind of name for streets in Chattanooga. (See also <u>Cedar</u> Street).
- MAIN STREET (306A): A centrally located road, <u>Main</u> was first known as <u>Montgomery</u> Avenue. The street was officially renamed <u>Main</u> Street about 1908 (<u>City</u> <u>Directory 1909</u>).
- MAPLE STREET (305B): One of the streets partially destroyed during the urban renewal program of the 1960's, only a small section of <u>Maple</u> still exists. An early street, it was named to correspond with the numerous arboreal names in the city. (See also <u>Cedar</u> Street and <u>Golden Gateway</u>.)
- MARKET STREET (285B): Although the street had been called <u>Market</u> since it was officially named on the plat of 1838, it has had an interesting history. In the early 1830's, the name of the street was <u>Rossville</u> Road because the ferry owned by Chief John Ross, as well as his store and warehouse, were at the foot of the road (Wiltse <u>History</u> I: 14). The city officials who laid out the first eighteen streets and changed the name of the road to <u>Market</u> Street did so apparently because of the street's commerical importance. People brought their goods "to market" at the Landing at the foot of the road. When the name was changed, it applied officially to the first nine

blocks only, the ones within the city limits. The rest of the street (or buggy trail) to Chattanooga Creek was still referred to as <u>Rossville</u> Road. It kept this name until after the Civil War.

The changes in the name after the war are somewhat confusing. Even though the area of the street from <u>Montgomery</u> Avenue (<u>Main</u> Street) to the Chattanooga Creek was not in the city limits in 1866, the Aldermen voted to call that "new addition" to the street, <u>New Market</u> Street, on October 5 of that year (<u>Minutes</u> 122). Not until the next year did the officials change the name of the part of <u>Market</u> lying between <u>Ninth</u> Street and <u>Montgomery</u> Avenue (<u>Main</u> Street). On June 12, 1867, the Aldermen declared that they would purchase the property and widen the street and that the name <u>Rossville</u> Road would be "abolished" (Case 227). Today the name of the street changes at Chattanooga creek to <u>Alton Park</u> Boulevard. (See also Choo-Choo Boulevard.)

MARKET SQUARE (map designation not available): This short street between Georgia Avenue and Lindsay Street is now called <u>Patten</u> Parkway. Its history since the early days of the city has been rich. It was first designated as a lot for a school. In 1886 the second Market House in the city was located on the site, and at that time the area was named. (The first Market House opened in 1853 on Market Street at the corner of <u>West Sixth</u> and went all the way through to Broad Steet. It was used until after the Civil War (Shepherd "Interesting Scraps").) The one-story market house in the square was opened primarily from the effort of Adolph Ochs, who pledged \$20,000 to the city in its fund-raising campaign for the market. Unfortunately, the building was used as a market only until 1894 because the endeavor lost money. However, the closing of the market did not put the site into obscurity because Ben Thomas opened the world's first Coca-Cola bottling plant there in 1899 (Gray).

In the twentieth century the parkway area has remained prominent. At the western end of the street stands the Ross Hotel where the famous Scopes trial prosecutor, William Jennings Bryan, stayed the Friday before his death on Sunday, July 26, 1925 ("City is Shocked"). Twenty-five years later, the area was again in the news because the American Legion was leading a movement for the erection of a Memorial to the servicemen of Hamilton County who died in World War II. It was unveiled February 22, 1950 (Spence). In 1978 the old <u>Market</u> Square was put on the National Register of Historic Places. The shops and offices on both sides of the parkway have been remodeled (Gray).

- MARTIN LUTHER KING BOULEVARD (285D): <u>Ninth</u> Street was renamed in 1981 to honor the civil rights activist, Dr. Martin Luther King ("City Reverses"). This particular street was chosen because the east end of it is a predominantly black community. The shortened form of the name used by Chattanoogans is <u>M.L.K.</u> (See also "<u>Beale</u>," <u>East Ninth</u>, and Five Points.)
- MISSIONARY AVENUE (Appendix D): This main thoroughfare was probably named because it ended near the foot of Missionary Ridge. In 1923 it was renamed <u>Twenty-Third</u> Street ("New Names"). (See also <u>Lookout</u> Street.)
- MISSIONARY RIDGE (326D-307A): The Brainerd Mission near the foot of the ridge gave this long ridge its name (<u>History of Tennessee</u> 812).
- MITCHELL STREET (305B): Named for W. D. Mitchell, who was involved in real estate and banking, this short street was in the area known as the Fort Negley addition (<u>Real Estate Plat Book</u> 14). Fort Negley subdivision was owned by a land syndicate composed of John A. Hart, Samuel R. Read, A. B. Spears, W. D. Spears, George Neely, John A. Mitchell, and W. D. Mitchell. The latter Mitchell was the syndicate's trustee and managed the buying and selling of the property (<u>Deed Books</u> 49: 686; 50: 600).

In 1891 Mitchell became the president of the Third National Bank in Chattanooga. Before that time he owned a wholesale grocery business. His father, P. A. Mitchell, was a prominent Chattanoogan also. The elder Mitchell was involved in the Webster and Mitchell Foundry and Machine shops on <u>Market</u> Street near the Western and Atlantic Railroad Crossing. Born in Jasper, Tennessee, W. D. Mitchell attended Emory and Henry College before settling in Chattanooga in 1882 ("Biographical Sketches").

- MOCCASIN BEND (map designation not available): This name is purely descriptive, because the large tract of land is shaped like an Indian moccasin.
- MONTAGUE STREET (Appendix E): This street was named <u>Montague</u> because it crossed property which belonged to Theodore Giles Montague, a banker and businessman. After coming to Chattanooga in 1865, the successful financier established the First National Bank of Chattanooga with W. P. Rathburn. In addition, he bought a great deal of property in the area. Montague was a highly respected

businessman ("Biographical Sketches"). In 1923, the name of the street was changed to <u>Peeples</u> because it was a continuation of that street ("New Names").

- MONTGOMERY AVENUE (Appendix D): A pre-Civl War road, <u>Montgomery</u> bears the name of the Chattanooga pioneer Benjamin Rush Montgomery. The attorney and his wife owned and operated a boarding house on the street. Mrs. Montgomery's cooking became so popular with residents as well as guests that the street became known as <u>Montgomery</u>. That name became the official one in January of 1853 (Wiltse, <u>History</u> II: 28, 40). (See also <u>Main</u> Street.)
- MONTGOMERY STREET (map designation not available): The original name of <u>Newby</u> Street, it was renamed by the Aldermen in 1872 (Case 255). The change was probably made to avoid confusion between the short <u>Montgomery</u> Street and the main thoroughfare through the city, <u>Montgomery</u> Avenue.
- MOON STREET (Appendix D): Undoubtedly this street was named for John A. Moon. Although no source states that the street commemorates him, he was a highly respected attorney and congressman. After he was admitted to the bar in 1874, he began a law practice in Chattanooga. He was elected city attorney in 1881. His firm of Moon, Daniels, and Garvin was very successful. At the age of 36, Moon was appointed to the post of circuit court judge by Governor Robert L. Taylor. Only five years later in 1896, Judge Moon was elected to Congress where he served for twenty-four years. He died on June 26, 1921 ("Judges Portraits"). Moon Street became a part of Douglas in 1894 (City Directory 1895).
- MOTT STREET (Appendix C): <u>Mott</u> Street, originally spelled <u>Motte</u>, was named for an heir of Colonel William Lindsay--Mellish Motte Lindsay. Colonel Lindsay, who was an officer stationed at Ross's Landing during the Cherokee removal, purchased 104 acres east of <u>Georgia</u> Avenue in January of 1839. He died soon after he bought the property (<u>Deed Book D</u> 36). When the estate was finally settled in 1856, one of the heirs was Mellish Motte Lindsay. When the property was divided among the heirs, <u>Motte(e)</u> Street was named (<u>Deed</u> <u>Book</u> 11: 431).

- <u>Mott</u> was officially renamed <u>East Fourth</u> Street in 1886 (<u>City Directory 1886-7</u>). (See also <u>Caroline</u> Street.)
- MULBERRY STREET (map designation not available): This street was one of the first nine north and south streets laid out and named in 1838 by Joseph Patty of Kingston, Tennessee. Eight of the nine streets follow an arboreal theme. The name of Mulberry has changed twice. (See also <u>Cedar</u>, <u>Market</u>, and <u>Broad</u> Streets and Appendix B.)
- MYRTLE STREET (306C): The origin of this name could not be ascertained.

N

- NINETEENTH STREET (305B): Originally named <u>Henry</u> Street, this street was renamed about 1906 (<u>City Directory</u> <u>1907</u>). (See also <u>Henry</u> Street and Appendix D.)
- NINTH STREET (285D): <u>Ninth</u> was one of the first nine east and west streets laid out and named in 1838 by Joseph Patty who was commissioned to survey the 240 acres around Ross's Landing. Like many of its companion streets, <u>Ninth</u> and its eastern and western extensions have had several names. <u>West Ninth</u> was once called <u>James</u> Street; <u>East Ninth</u> was called <u>Branham</u>. The entire length of <u>Ninth</u> has been renamed <u>Martin Luther King</u> Boulevard.

During the years immediately following the establishment of the city, most of <u>Ninth</u> Street was a predominantly white community. Only the area near <u>Ninth</u> and <u>Pine--the Five Points</u> area--was a black community. Since the Civil War, <u>East Ninth</u> Street has been a center of black culture (Lake M1). (See also "Beale," <u>Branham</u>, <u>East Ninth</u>, and <u>James</u> Streets; <u>Cocaine</u> Alley; <u>Five Points</u>, and <u>Martin Luther</u> <u>King</u> Boulevard.)

NEWBY STREET (305B): The origin of this name could not be ascertained. It has been named <u>Newby</u> since 1872 (Case 255). Before that time it was called <u>Mont-</u> <u>gomery</u> Street. The name was probably changed to avoid confusion between the shorter <u>Montgomery</u> Street and the main thoroughfare <u>Montgomery</u> Avenue. (See also <u>Montgomery</u> Avenue.)

- OAK STREET (286C): Because <u>Oak</u> Street was an early one to be laid out leading out of the city, its name may have been chosen so that it would correspond with the arboreal theme of the north and south streets of the original town. <u>Oak</u> extends from <u>Georgia</u> Avenue across the city to <u>Dodds</u> Avenue. The part of the street which is in the Fort Wood residential area was a very fashionable address about the turn of the century. Many of the beautiful old homes in the neighborhood have been restored (Morgan). (See also <u>Cedar</u> Street and Fort Wood neighborhood.)
- OLD ASH (305A): This street was originally called <u>Ash</u> Street. It was given an arboreal name so that it would correspond with the theme of the north and south streets of the original town. After Cameron Hill was cut down in the 1960's, few of its streets remained. <u>Ash</u> is one that was not completely destroyed, but little of it is left. The remnant was renamed <u>Old</u> <u>Ash</u> (Gibson "94 Feet"; Gibson "Bulldozers"). (See also Cedar Street and Cameron Hill.)

P

- PALMETTO STREET (286C): This street is one of the main ones in the Fort Wood residential area. It was a very fashionable address from the 1880's until the 1930's (Mitchell). <u>Palmetto</u> was probably chosen as the street's name because it corresponds with the arboreal theme of the north and south streets of the original town. Because the neighborhood was exclusive, the namer may have quite purposefully chosen this name, for it sounds more exotic than a common tree name. (See also Fort Wood neighborhood.)
- PARK AVENUE (306A): Because it crosses the residential area Park Place which was developed by investors (Wilson 227), <u>Park</u> Avenue was given its commercially appealing name. The other primary street which this street parallels in the development is <u>Fairview</u> Avenue (Atlas of the City 5).
- PATTEN PARKWAY (285D): In 1944, the Chattanooga City Commission, acting on a suggestion made by Mayor Ed Bass, named this street in honor of Zeboim Cartter Patten, a wealthy local businessman ("Parkway's Name"). The parkway is on the north side of the building which belongs to the Volunteer State Life Insurance company, a company organized by Patten. A portion of the park-

way was in the Patten estate for many years after the executors purchased several of the buildings in 1929 ("Patten Estate"). These buildings were not sold until 1973 when three Chattanooga attorneys--Selma Paty, Pam Paty Lawrence, and Phillip C. Lawrence--bought the stores on the north side of the parkway from Z. Cartter Patten, the son of Z. C. Patten. Before the street was renamed for Patten, it was called <u>Market</u> Square ("Stores Sold").

Zeboim Cartter Patten was an ex-Federal officer who remained in Chattanooga after the Civil War. He married twice, both times to local women. His first wife was Mary Rawlings, the daughter of the early settler at Ross's Landing, Daniel R. Rawlings. Several years after she died, Patten married Sarah Key, the daughter of Judge David and Elizabeth Lenoir Key. Sarah Key Patten was the granddaughter of Albert Lenoir who had made Chattanooga's first plat of its streets (Wilson 157, 307). (See also <u>Market</u> Square, <u>Patten</u> Street and Appendix B.)

PATTEN STREET (Appendix D): <u>Patten</u> was the original name of <u>East Twenty-Second</u> Street. The origin of the name could not be determined conclusively. Quite possibly the name commemorates a member of the local Patten families. That it commemorates rather than denotes possession seems certain because no one with that name owned land on the street according to the <u>Deed Book</u> <u>Indexes</u>.

The Pattens have been prominent citizens since the Zeboim Cartter Patten moved to the city Civil War. about 1864. After operating a successful stationary business with T. H. Payne for almost ten years, he began the Chattanooga Medicine Company. Later he founded the Volunteer State Life Insurance Company and the Stone Fort Land Company. One of his associates in the medicine company was his brother, George W. Patten, who moved to Chattanooga in the 1880's. John A. Patten, Z. C. Patten's nephew, worked with him in the Land Company. A large family, the Pattens have been involved in many of the most successful businesses in the city. Their beautiful homes are located on the mountains around the city. Z. C. Patten also built a mansion in Georgia called Ashland Farm ("Chattanooga in Mourning"; "Z. C. Patten Dies").

A most interesting fact about the businesses the family has begun through the years is that they endure. The stationary store still operates as the T. H. Payne Company; Chattanooga Medicine still thrives as Chatten Drug; and the Land Company is still very much involved in building and real estate in the area.

- PAYNE STREET (Appendix D): Now called <u>Battery</u> Place, <u>Payne</u> was named for Major M. M. Payne, an officer of the Second United States Artillery, who was sent to Ross's Landing during the Cherokee removal. Payne purchased land near the Tennessee River which the street crossed. There is no record that he lived in the city after he purchased the land (Armstrong <u>The History I: 134</u>). (See also Battery Place.)
- PEEPLES STREET (306A): Originally a short street running from <u>Ninth</u> to <u>Tenth</u> Street, <u>Peeples</u> took the name of the family whose property it crossed (<u>Atlas</u> <u>of the City</u> 5). The first of the family to begin a business in the city was W. O. Peeples, who with W. W. Jackson, opened the Peeples Wholesale Grocery in 1868. In a short time his brothers, Starling Cicero and Robert P., moved from Georgia and joined the firm (Wilson 154). Of the three businessmen, W. O. was the best known. In 1893 he became the president of the Chattanooga Chamber of Commerce (<u>Chattanooga Chamber</u> 44).

The section of <u>Peeples</u> between <u>Tenth</u> and <u>Thir-</u> <u>teenth</u> Streets, orignally called <u>Montague</u>, became a continuation of the street in 1923 ("New Names"). (See also Appendix E.)

- PENELOPE STREET (Appendix C): One of three streets named for daughters of Colonel James A. and Mary Massengale Whiteside, <u>Penelope</u> was one of the few streets in Chattanooga which were never renamed. It was used until 1959 when the property it crossed was taken by the construction of Interstate 24 through the city.
- PINE STREET (285D): This street was one of the original ones in the city. It was laid out and named by Joseph Patty of Kingston, Tennessee, who was hired by the commissioners to survey the area around Ross's Landing which had just been sold as part of the Ocoee Land District. There were nine east and west streets and the same number running north and south. The north and south streets were given arboreal names. (See also <u>Cedar</u> Street and Appendix B.)
- PLEASANT STREET (Appendix D): The origin of this name could not be ascertained. Named by the city officials on March 5, 1852 (Case 226), the street ran along the base of Cameron Hill on land which belonged to James

Whiteside. During the urban renewal of the 1960's, <u>Pleasant</u> Street was obliterated (Collins).

POPLAR STREET (285D): This street was one of the original nine north and south streets in the city. It was laid out in 1838. Of the nine, only one--<u>Market</u>-was not designated by the name of a tree (Armstrong, <u>The History I: 133</u>). The portion of the street between <u>West Ninth</u> and <u>Thirteenth</u> Streets was called <u>Vaughn</u> Street until 1923 ("New Names"). (See also <u>Cedar</u> Street and Appendix B.)

<u>R</u>

- READ STREET (305B): Whether <u>Read</u> Street's name commemorates the locally well-known Read family or bears the personal name by association cannot be determined. Certainly the inspiration for the name must have come from the hotel owners, John Thomas Read and his son Samuel. The father began the <u>Read</u> House in the 1870's in a building he leased from the banker, T. G. Montague, and other businessmen (Wilson 138). Over one hundred years old, the historic Read House remains one of Chattanooga's finest hotels.
- RED STREET (306A): Although the origin of this name could not be ascertained, the study of its name change is interesting. When many of the east and west streets were given numerical names, this one was the opposite; its original name was <u>East Thirteenth</u>. It is important to interject here that the western portion of <u>Thirteenth</u> was originally called <u>Hooke</u>. By comparing the positions of <u>Red</u>, <u>Hooke</u>, and <u>Thirteenth</u> Streets on an old map, one can see the reason for the unusual change. According to a map of the city made in 1885, <u>Hooke's</u> pathway follows a straight line across the city (Appendix D). But <u>East Thirteenth</u> is quite a distance above <u>Hooke</u>, the future <u>Thirteenth</u> Street. When the city officials gave the east and west streets numerical names, they renamed the entire length of <u>Hooke Thirteenth</u>. Therefore, they had to change the name of the existing <u>East Thirteenth</u> to limit confusion.

The date of the change could not be found, but the name is changed in the 1921 edition of the <u>City Directory</u>. (See also <u>Hooke</u> Street and Appendix E.)

RIVERFRONT PARKWAY (285C): Opened in 1962, this road curves around the base of Cameron Hill. Its name is a descriptive one. The parkway was developed as part of the urban renewal program of the 1960's involving Cameron Hill. Interestingly, that program which was supposed to relieve the problems of "stagnation" and lack of growth in the city ("Ribbon is Cut"), has since been pronounced "disastrous" for the city by James Marston Fitch, a noted preservationist. During a tour of the city, he noted the total disregard for the Victorian community destroyed on the hill when it was leveled for development (Mitchell, "Urban Renewal").

- RIVERSIDE DRIVE (286C): Given a descriptive name, this street follows the Tennessee River. Since the 1960's it has been lengthened considerably and now connects the city with <u>Amnicola</u> and Highway 153 ("Amnicola--Riverfront Hearing"; Vass).
- RUOHS STREET (306A): The original name of <u>Central</u> Avenue, <u>Ruohs</u> took the name of Joseph Ruohs, who owned a "country home" near the street (Armstrong, <u>The His-</u> <u>tory</u> II: 20). Ruohs, a cabinet maker from Switzerland, moved to Chattanooga in 1850 and began a drygoods and grocery store as well as his cabinet-making business. He was also the city's first local undertaker (Wilson 51). (See also <u>East End</u> and <u>Central</u> Avenues.)

<u>S</u>

- SECOND STREET (285D): Joseph Patty of Kingston, Tennessee, laid out and named this street in 1838, when he surveyed the site of the future city of Chattanooga. It is the second street from the river on the northern part of the original town (Govan and Livingood, <u>The Chattanooga</u> 107).
- SEVENTEENTH STREET (305B): Originally known as <u>Catherine</u>, this South Chattanooga street was renamed about 1906 (<u>City Directory 1907</u>). (See also Appendix D.)
- SEVENTH STREET (285D): One of the first nine east and west streets laid out in Chattanooga, it was named by Joseph Patty when he surveyed the site of the future town in 1838 (Govan and Livingood, <u>The Chattanooga</u> 107).
- SHORT STREET (Appendix D): Only a few blocks long, this street on Cameron Hill bore a very descriptive name. Interestingly, when it was extended in 1872, it retained the name because city officials noted that it was "the shortest and best connection" between the Second and Third Wards which it joined (Case 249).

The street was renamed <u>Cross</u> Street in 1923, because it was a continuation of that street ("New Names"). In the urban renewal program of the 1960's, <u>Cross</u> Street, including the section which had been <u>Short</u> Street, was eliminated (Collins). (See also <u>Golden Gateway</u>.)

- SIDNEY STREET (305C): According to the obituary of Mrs. Sidney Glass Hodges, this street was named for her. She was the oldest daughter of Captain John G. Glass, who owned a great deal of property in the city, including the tract that <u>Sidney</u> Street crossed. She and her husband, John P. Hodges, owned a home and a number of lots in the residential development Park Place ("Death of a Pioneer"). Only a portion of the street is left because the land was taken over by the interstate and railroad tracks. (See also Appendix D.)
- SIXTEENTH STREET (305B): Originally known as <u>Louisa</u> Street, it was renamed about 1906 (<u>City Directory</u> <u>1907</u>). (See also Appendix D.)
- SIXTH STREET (285D): Joseph Patty of Kingston, Tennessee, laid out and named this street in 1838 when he surveyed the site of the future city of Chattanooga. It is the sixth street from the river on the northern part of the original town (Govan and Livingood, The Chattanooga 107). (See also Cedar Street.)
- SLAYTON STREET (306A): The origin of this name could not be ascertained.
- SPRING STREET (285D): An early street in Chattanooga, <u>Spring</u> took its name from the large spring in a hollow near it. There is no record of the name of the spring (Fort, "Spring Water").
- SYCAMORE STREET (Appendix D): This street was one of seven north and south streets destroyed when Cameron Hill was drastically graded during the city's urban renewal program of the 1960's. It had been named to coordinate with the arboreal theme of the first nine north and south streets of the original town. (See also Cameron Hill and Cedar Street.)

<u>T</u>

TADETOWN (map designation not available): Soon after the Civil War, Fort Wood became known as Tadetown because Ewing Ogden Tade--a northern black minister of the American Missionary Association--bought much of the land in the area and sold it to black families. He came to Chattanooga in 1866 and worked not only as a missionary but also as a banker, realtor, school administrator, and teacher. He organized a branch of the National Freedman's Savings and Trust Bank in 1868. About the same time he also established the city's first school for blacks, Howard School. In January of 1868, he became Hamilton County's first Superintendent of Education. To his credit, Chattanooga had 82 public schools, of which 28 were for blacks, by 1869.

Even though he worked long hours every day, many of his endeavors failed because of sloppy management in the Freedman's Bureau as well as problems with Reconstruction politics. Because of mismanagement a the national level, the bank that Tade had established closed in 1871. The depositors lost thousands of dollars. Not long after the bank collapsed, the lands in Fort Wood were returned to their original owners when properties the Freedman's Bureau had confiscated reverted to the pre-war owners. After suffering these devastating collapses in his work, E. O. Tade left the South and never returned (McGehee, "E. O. Tade" 379-82; 386-87).

In the 1880's, Tadetown became the elegant Fort Wood residential area. Many of the grand homes have been restored and are on the National Register of Historic Places (McDonald). (See also Fort Wood neighborhood.)

- TENTH STREET (285D): The first street to the south of the first east and west streets, <u>Tenth</u> has been a busy thoroughfare since the early days of the city. (See also <u>Griffin</u> and <u>Leonard</u> Streets.)
- THIRD STREET (285D): <u>Third</u> Street was laid out and named when the newly formed city of Chattanooga was surveyed by Joseph Patty in 1838. It was one of nine east and west streets given numerical names (Govan and Livingood, <u>The Chattanooga</u> 107). (See also <u>Cedar</u> and <u>East Third</u> Streets, and <u>Harrison</u> Streets.)
- THIRTEENTH STREET (305B): For many years this street was called <u>Hooke</u> for the locally famous pioneer family. In fact, its name was not changed until 1906 (<u>City</u> <u>Directory 1907</u>). At one time <u>Red</u> Street was named <u>East Thirteenth</u> Street (Appendix E). (See also <u>Hooke</u> and <u>Red</u> Streets.)
- TOWER STREET (Appendix D): The origin of the name of this short street which became <u>East Twentieth</u> about 1906 (<u>City Directory 1907</u>) could not be determined conclusively. It was named by 1880 (<u>City Directory</u> 1880). Whether it was named for a person or some

kind of tower or lookout post is not certain. But no records indicate that a significant structure stood on the street.

If the street were named for a person, it was probably the landowner Isaac H. Tower. He bought property on Cameron Hill in 1870 (Deed Book 20: 567). Following that initial purchase, he bought at least twentyone tracts of land in the Chattanooga area during the next sixteen years (Deed Book Index). Unfortunately, there is no information in census indexes, local histories, or even cemetary records about Isaac Tower. However, he and one other man were the only two people named Tower who purchased property in the city until The other man, L. F. Tower, was one of twelve 1888. men who purchased the Vulcan Works (located from Vulcan Street west to the Tennessee River) in 1874 when the company defaulted on a \$75,000 loan. Because he and the other investors were from New Orleans. it is unlikely a street would be named for him (Deed Book 26: 133).

- TWENTY-EIGHTH STREET (305D): The original name of this street was <u>Chattanooga</u> Avenue. It was changed to the numerical name about 1906 (<u>City Directory 1907</u>). (See also <u>Chattanooga</u> Avenue.)
- TWENTY-FIFTH STREET (305D): Originally named <u>White</u> Street, this road was renamed <u>Twenty-Fifth</u> about 1906 (<u>City</u> <u>Directory 1907</u>). (See also <u>White</u> Street.)
- TWENTY-FIRST STREET (305B): This South Chattanooga street was first named <u>John</u> for John Bell Glass whose father owned the property the street crossed ("Death of a Pioneer"; Wilson 118). The name was later changed to the numerical one. (See also <u>Aiken</u> Street and Appendix H.)
- TWENTY-FOURTH STREET (305D): Very near the middle of the city, this street was appropriately called <u>Center</u> for many years (Armstrong, <u>The History</u> II: 179). (See also <u>Center</u> Street.)
- TWENTY-SEVENTH STREET (305D): Originally named <u>Lewis</u>, this street was renamed in 1906 (<u>City Directory</u> <u>1907</u>). (See also Appendix D.)
- TWENTY-SIXTH STEET (305D): First named <u>Vulcan</u>, officials changed the name of the street about 1906 to provide uniformity in the names of the east and west streets from <u>Ninth</u> to St. Elmo (<u>City Directory 1907</u>; Wilson 333). (See also <u>Vulcan</u> Street.)

- TWENTY-THIRD STREET (305D and 306C): The original name of this street was <u>Lookout</u>. It was later changed to <u>Missionary</u> Avenue before it was given the numerical name in 1923 ("New Names"). (See also <u>Lookout</u> Street and Missionary Avenue.)
- TWENTIETH STREET (305B): First called <u>Calloway</u> Street, it was renamed about 1906 (<u>City Directory</u> 1907). (See also Appendix D.)
- TWENTY-SECOND STREET (305B): Only a small portion of this street still exists. It was taken over during the building of Interstate 24 through the city. When it was laid out it was called <u>Ann</u> Street for a member of the Glass family whose property the street crossed ("Death of a Pioneer"). (See also <u>Ann</u> Street.)

<u>U</u>

UNIVERSITY STREET (Appendix D): Called <u>E</u> Street for many years, it was renamed in 1912 when four other streets with letter names were also renamed. <u>University</u> is a short street which leads to the University of Tennessee at Chattanooga (Wilson 333). (See also <u>A</u> Street.)

VAN DYKE STREET (Appendix D): Once located near <u>Johnson</u> Street, <u>Van Dyke</u> no longer exists; it was taken over by the railroad. Nevertheless, it is interesting not only because of the person it is named for but also because of the inter-relationships of the families represented in it and its companion streets--<u>Hooke</u> and Johnson.

Although no records exist which positively identify the origin of the name of <u>Van Dyke</u> Street, it was probably named for William Deaderick Van Dyke, an attorney and civic leader in Chattanooga. He served on the first school board in the city in the early 1870's. In addition, he was influential enough to be chosen to ride in the presidential carriage when President Hayes visited Chattanooga in September of 1877 (Wilson 151, 162, 177). In 1879 he seved on the building committee for the Hamilton County Courthouse (<u>His-</u> <u>tory of Tennessee</u> 814). Van Dyke owned a home on <u>McCallie</u> Avenue where the former Medical Arts Building is located. It is now the annex of the First Presbyterian Church (Wilson 184). The motivation of the namer in putting <u>Hooke</u>, <u>Johnson</u>, and <u>Van Dyke</u> Streets together could not be ascertained. However, that the grouping is not accidental seems certain because the three families represented in the names are related. (See also <u>Hooke</u> and Johnson Streets.)

VAUGHN STREET (Appendix D): Running between <u>West Ninth</u> and <u>Thirteenth</u> Streets, this road became a part of <u>Poplar</u> in 1923 ("New Names"). The origin of this name could not be determined conclusively. It was named for either James and J. M. Vaughan, who bought and sold one large lot in the area, or for Foley Vaughn, a local businessman. Colonel James A. Whiteside owned the property the street crossed (<u>Deed</u> <u>Book</u> 11: 327).

In 1852 James and J. M. Vaughan began making payments to Whiteside for a corner lot 100 feet wide by 200 feet deep on what became <u>Vaughn</u> Street. By the time they completed their payments and took possession of the land on October 12, 1855, <u>Vaughn</u> Street was named. The deed describes the lot as "extending to <u>Vaughn</u> Street" (<u>Deed Book</u> 11: 327). That the street was named because they owned property on it is not certain, however. First, the men owned no other land on the street. Second, their name was spelled <u>Vaughan</u> with two <u>a</u>'s unlike the name of the street which does not have the second a.

Even though Foley Vaughn did not own property on the street until 1871 after it was named, he may have been its namesake, because he was a well-known businessman, especially respected for his unselfish contribution to his church. He and his wife moved to Chattanooga in the early 1850's. On December 15, 1853, they joined the First Baptist Church which they would later help (Courtney 4). Vaughn owned a store downtown (Wilson 48). Local histories, though, record not his business acumen, but his sacrificial restoration of his church which had been left a shell from the Civil War. During the war the building was used as a hospital for Federal soldiers. After the war, during the military occupation of the city, it was used as a Post Chapel. Vaughn, a Unionist as well as a friend of President Lincoln, travelled several times to Washington, D. C., to ask for aid for the ruined church. After making the unsuccessful trips, the Vaughns mortgaged everything they owned to get the money the church needed to rebuild (M'Dade). After the restoration was complete, he located a minister for the church and even did the janitorial work (Courtney 4-5). Because his helping the church made a deep impression on the community,

it is possible that a street was named to commemorate him.

VAUGHN STREET (Appendix D): This street was renamed <u>Lewis</u> in 1871 (Case 249) probably to eliminate the confusion with the other <u>Vaughn</u> Street which ran between <u>West Ninth</u> and <u>Thirteenth</u> Streets.

It had been named <u>Vaughn</u> because it crossed property owned by Foley Vaughn. He purchased the 65 acres in the southern part of the city in 1866 at a public sale (<u>Chancery Court Minutes</u> 171; <u>Atlas of the City</u> 9).

VINE STREET (286C): Because this street was one of the earliest ones leading out of the city, it may have been named to correspond with the arboreal theme of the north and south streets of the original town.

Part of the street which extends from <u>Georgia</u> Avenue to <u>Central</u> Avenue is in the <u>Fort Wood</u> residential area. It was a fashionable address from the 1880's to the 1930's (Mitchell). For several decades after its zenith, the neighborhood decayed. However, many of the elaborate homes have been restored as part of the redevelopment project of the area (Morgan). (See also <u>Cedar</u> Street and Fort Wood neighborhood and Appendix C.)

VULCAN STREET (Appendix D): City officials named <u>Vulcan</u> in 1867 because it formed the southern boundary of the Vulcan Works, a foundry owned by Colonel S. B. Lowe (Case 254). Lowe began construction of his plant before the Civil War. It had not even been completed when it was destroyed. After the war ended, Lowe rebuilt it. One of the acts the foundry owner is remembered for in local histories is installing one of the first telephones in the city to use for business. He had one in his office on <u>West Eighth</u> Street and another in his foundry near the Chattanooga Creek (Wilson 85, 192).

<u>Vulcan</u> was renamed <u>Twenty-Sixth</u> Street about 1906 (<u>City Directory 1907</u>).

W

WALDEN'S RIDGE (205B): Originally called <u>Walling's</u> Ridge, it was named for John Walling, who, with a possee, recaptured two white women from some Indians on the ridge. Walling and the other men, all of whom were from Virginia, built a fort on the ridge (<u>History</u> <u>of Tennessee</u> 805). It became known as Walden's Ridge through time and a few misspellings.

- WALNUT STREET (285D): Named in 1838, <u>Walnut</u> is one of the first nine north and south streets in Chattanooga. (See also <u>Cedar</u> Street and Appendix B.)
- WASHINGTON STREET (305B): This street is one of a group named for the first four presidents of the United States. Laid out about 1885, they crossed property owned by Theodore Giles Montague. (See also <u>Adams</u> Street.)
- WATER STREET (Appendix D): Only a portion of this street-the section from <u>Market</u> to <u>Chestnut</u> Streets--still exists; it is now a part of <u>First</u> Street. However, when it was laid out it was a separate street which began at <u>Market</u> and ran west to the Loomis and Bennett property located northeast of the base of <u>Cameron</u> Hill (Case 259). Given a descriptive designation, <u>Water</u> Street was the closest one in the city to the Tennessee River.
- WEAVER STREET (Appendix D): This street was probably named for John B. Weaver who owned a home with a large garden and lawn in the vicinity of the street in the 1870's. The house was in the Fifth Ward which comprised all the land in the corporate limits south of <u>Main Street</u>. According to local tradition, the Weaver home was "the first good residence in the Fifth Ward" (Wiltse "Notable"). Besides residing in the area, John Weaver owned a great deal of property there. According to the deed books, he began buying land on Long Street and to the east of it in 1868 (<u>Deed Book</u> 17: 152). He continued purchasing property for a number of years. As early as 1870 he sold a lot described as being on "Weaver Street in the Weaver Addition" (Deed Book 20: 73).

Weaver moved to Chattanooga from Cartersville, Georgia. For many years he was an agent of the Memphis and Charleston Railroad. He was also the first president of the Chattanooga Gaslight Company. He, his wife Martha, and his children left the city in 1878 during the Yellow Fever epidemic. All of the family, except one daughter Mollie, died at a station on the Memphis and Charleston Railroad (Wiltse "Notable").

About 1913, <u>Weaver</u> Street was renamed <u>Mitchell</u> when the limits of that street extended south to <u>Mission-</u> <u>ary</u> Avenue (<u>Twenty-Third</u> Street) (<u>City Directory</u> <u>1914</u>). WEBSTER STREET (Appendix D): Although no evidence exists which proves that <u>Webster</u> Street was named for Thomas Webster, the owner of Webster's Foundry, it probably was because he was a highly respected businessman. Almost four pages of the first city directory in Chattanooga are devoted to discussing him and his family (Parham). Born in England, Webster learned to be a machinist before moving to the United States. He worked for railroads for a number of years, living in Philadelphia, Cincinnati, and Nashville after he came to America.

In 1857 Webster moved to Chattanooga with his wife Katherine Rhodes. He soon began operating his foundry. During the first part of the Civil War, he manufactured munitions for the Confederacy. Even though the foundry was destroyed during battles in the city, he moved back to the demolished town and rebuilt his company and was soon back in operation. In 1867 the building was destroyed by a fire. But again he rebuilt it and ran it for many years ("Chattanooga: The Future"). One of Webster's daughters married Charles E. James and another married G. W. Davenport, both prominent businessmen (Wilson 82).

- WEST TWELFTH STREET (305B): Originally named <u>Cravens</u> Street, this road was renamed about 1906 (<u>City</u> <u>Directory 1907</u>).
- WHITE STREET (Appendix D): This street was named because it crossed property owned by George Thomas White. A native of Hamilton County, he returned to the area in 1875 and opened his office after completing law school. He was the son of Colonel John Fletcher White who had become the first county judge of Hamilton County in 1856 (McGuffey 339, 359). (See also <u>Twenty-Fifth</u> Street.)
- WHITESIDE STREET (Appendix D): An old street with the name of a pioneer family, Whiteside, was named for Colonel James Anderson Whiteside, who moved to Chattanooga from Pikeville, Tennessee, in 1838 with his first wife, Mary Jane Massengale, and their five children (Wilson 34; Armstrong, The History II: 178). After his wife died he married Harriet Straw. They became wealthy landowners and prominent citizens. Besides owning vast tracts of land on Cameron Hill and Lookout Mountain (he owned the entire point), he was a member of the Tennessee legislature. In addition, he helped establish Chattanooga as an important railroad center. After he died just before the Civil War, his wife took control of the large estate he left her and amassed an even larger fortune (Govan and Livingood, The Chattanooga 131, 372). Unfortunately, she lost

much of it during the war and after it during the military occupation of the city. Mrs. Whiteside spent much of her life fighting to regain the confiscated property (Exum).

<u>Whiteside</u> Street ran from St. Elmo to <u>Main</u> Street. On May 6, 1926, city officials began lengthening <u>Broad</u> to include this street ("Supreme Court"). (See also <u>Broad</u> Street.)

WIEHL STREET (286C): A busy thoroughfare, <u>Wiehl</u> was named for Frederick Ferdinand Wiehl, a wealthy Chattanooga businessman. Lieutenant Wiehl was a Union veteran of the Battle of Chickamauga who stayed in the city after the war and began a livery business. On January 20, 1869, he married a Lookout Mountain native, Kate Foster, whom he had met during the war (Wiltse, History I: 52; "Funeral Services"). They had a home at the corner of Vine and Lindsay Streets. After his livery business became a success, Wiehl became involved in numerous ventures. He and Harry Scott Probasco began a private banking company known as Wiehl, Probasco, and Company which became the Bank of Chattanooga. With Benjamin Fritts, he founded the successful Fritts and Wiehl Wholesale Drug Company. After his death in 1900. Mrs. Wiehl actively directed her husband's portion of the company (Wilson 230, 248).

The section of <u>Wiehl</u> from East Third Street north to the end of the street was originally called <u>Doud</u> Street. (See also <u>Doud</u> Street and Appendix D.)

WILLIAMS STREET (305D): This street was named for Samuel Williams, sometimes called the "Father of Chattanooga" (Heiner IV 80). He was one of Ross's Landing's first settlers. He and his wife's lives are colorful parts of the city's history. Even before the Cherokee removal, he and future Chattanooga powers such as Tomlinson Fort, Farish Carter, Z. B. Hargrove, and Ker Boyce formed land syndicates to buy the Cherokees' lands (Heiner IV 80; Govan and Livingood, <u>The</u> <u>Chattanooga</u> 111-13).

Samuel Williams gained notoriety during the Civil War for his clever apprehension of the infamous James Andrews. Because he captured Andrews, Williams had to hide from the Union army for the remainder of the war. After all the family supplies were taken by Federal troops, Mrs. Williams became well-known for walking five miles to the headquarters of General Wilder to ask for some rations for her family (Wilson 98). After the war she travelled to Washington, D. C., and persuaded President Andrew Johnson to give her a letter stating that anyone seizing the Williams' property would answer to him. Before she secured the letter the family lost many acres of land (Heiner IV 80).

Samuel Williams' family's influence certainly did not end with his death. One of his daughters married Frederick Hampton who became one of the wealthiest men in the area. With the property Mrs. Hampton inherited and that which she and her husband purchased, they became very influential landowners ("F. T. Hampton"). In addition one of Williams' granddaughters married Summerfield A. Key, another prominent Chattanoogan ("Vivid Story"). The Key family was the first to settle Summertown, a picturesque community on Walden's Ridge (Patten, <u>A History</u> 5). (See dictionary for more information.)

- WILLIAMS ISLAND (264D): Owned by the pioneer Samuel Williams, it was named for him. (See also <u>Williams</u> Street.)
- WYATT STREET (286C): On the 1904 plat map of Chattanooga, <u>Wyatt</u> is shown crossing a residential development titled <u>Wyatt and Wight Subdivision</u> (<u>Real Estate</u> <u>Plat-Book</u> 6). It was owned by Henry D. Wyatt and Walter Wight (<u>Deed Book</u> 153: 303). Professor Wyatt, whom the street undoubtedly was named for, was a physician who became an educator. A graduate of Dartmouth College, Wyatt served as an assistnat surgeon during the Civil War but decided to give up his medical practice after the war to become a teacher. In 1874 he organized Chattanooga's public school system. He also became the system's first superintendent as well as the first principal of Chattanooga High School.

The reproducibility of the following maps is the best that can be achieved. Appendices

.

_

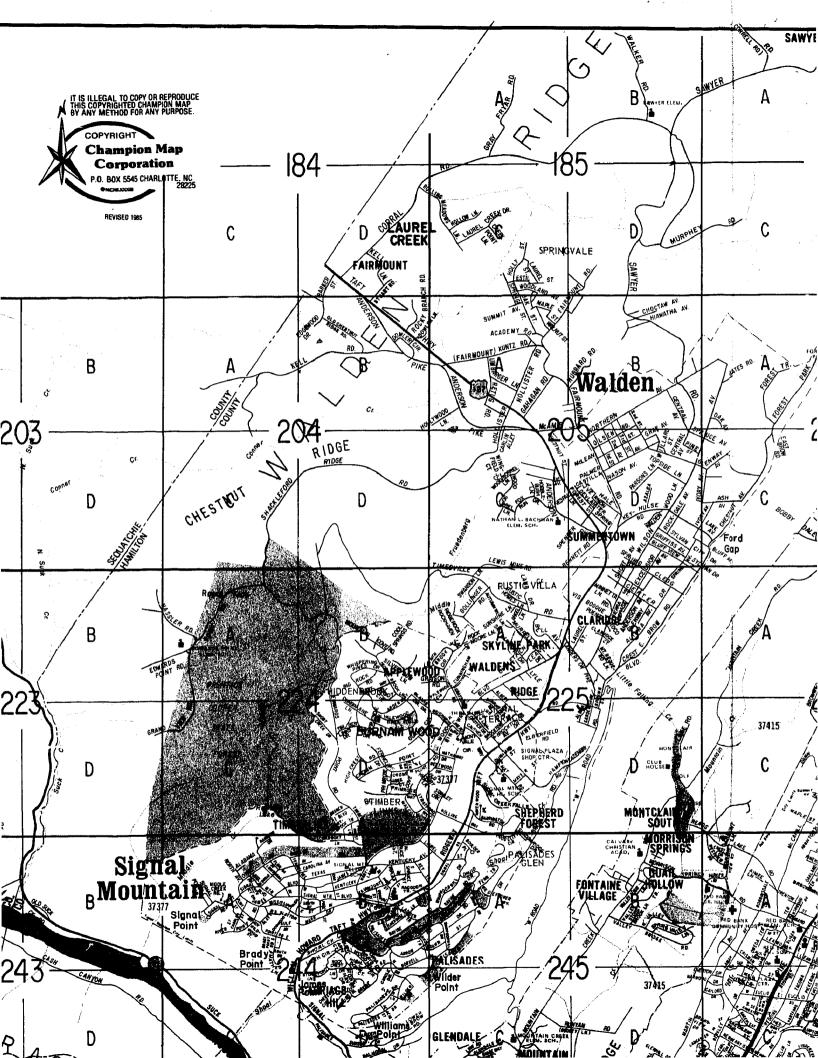
Appendix A

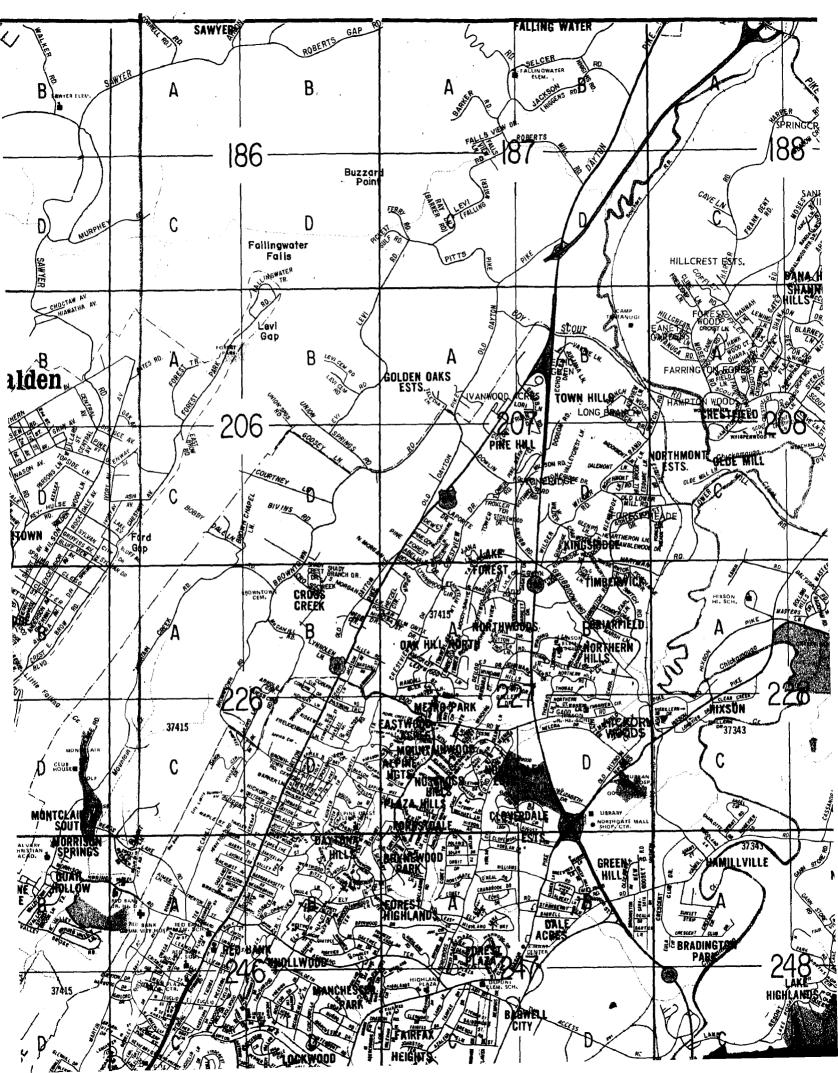
.

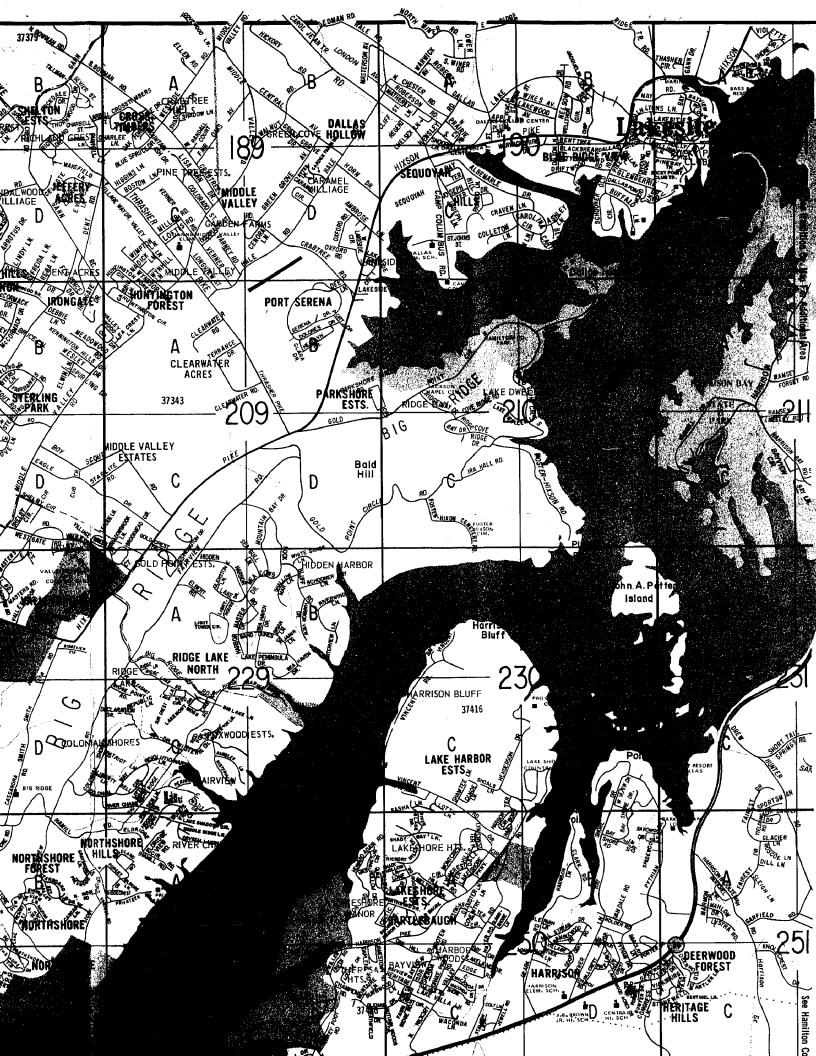
.

.

Present-day map of Chattanooga

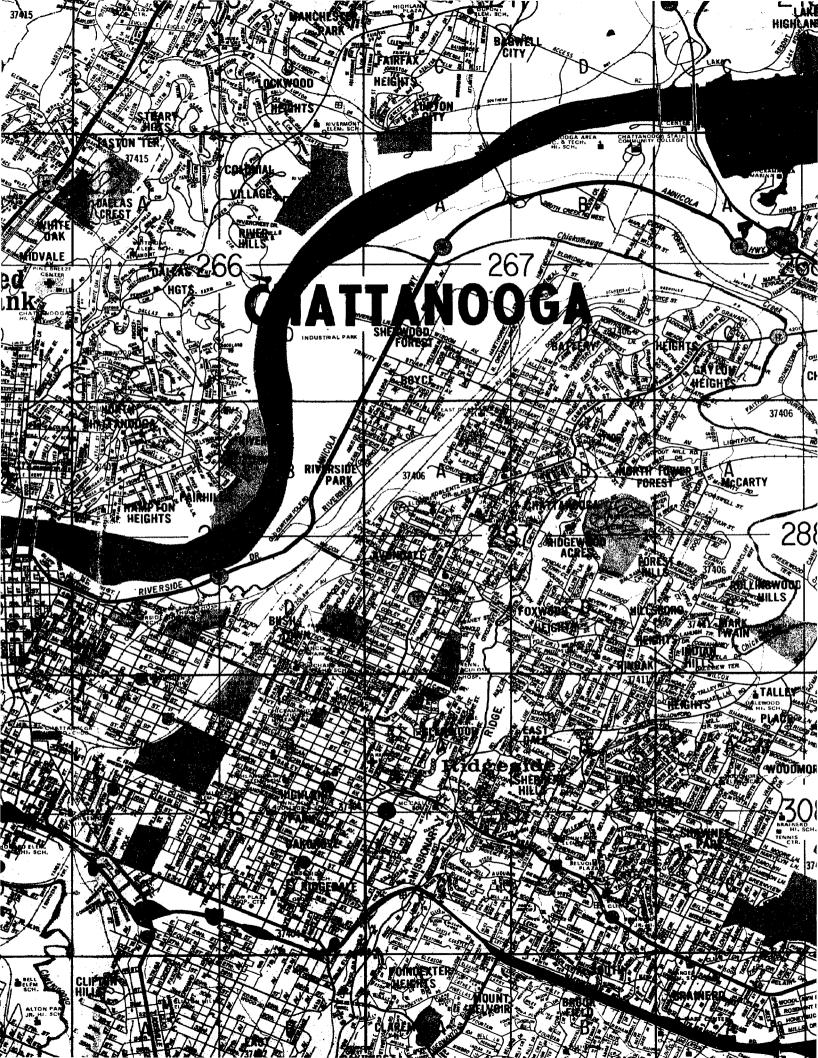




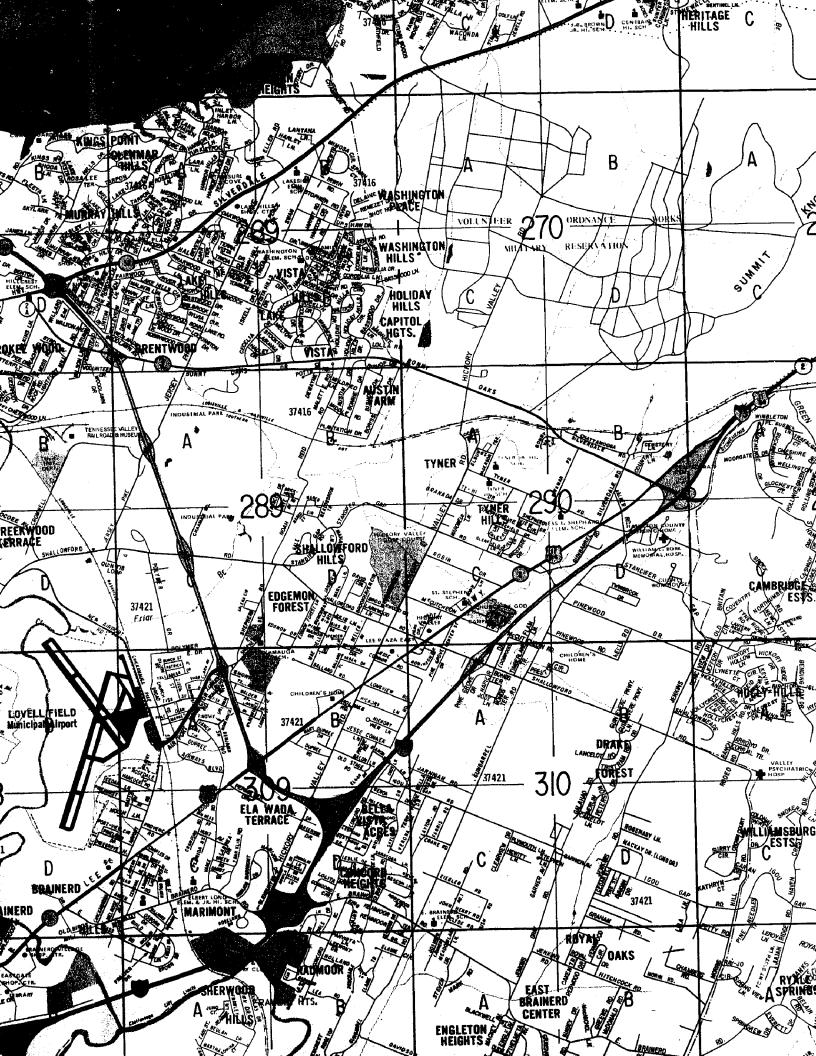


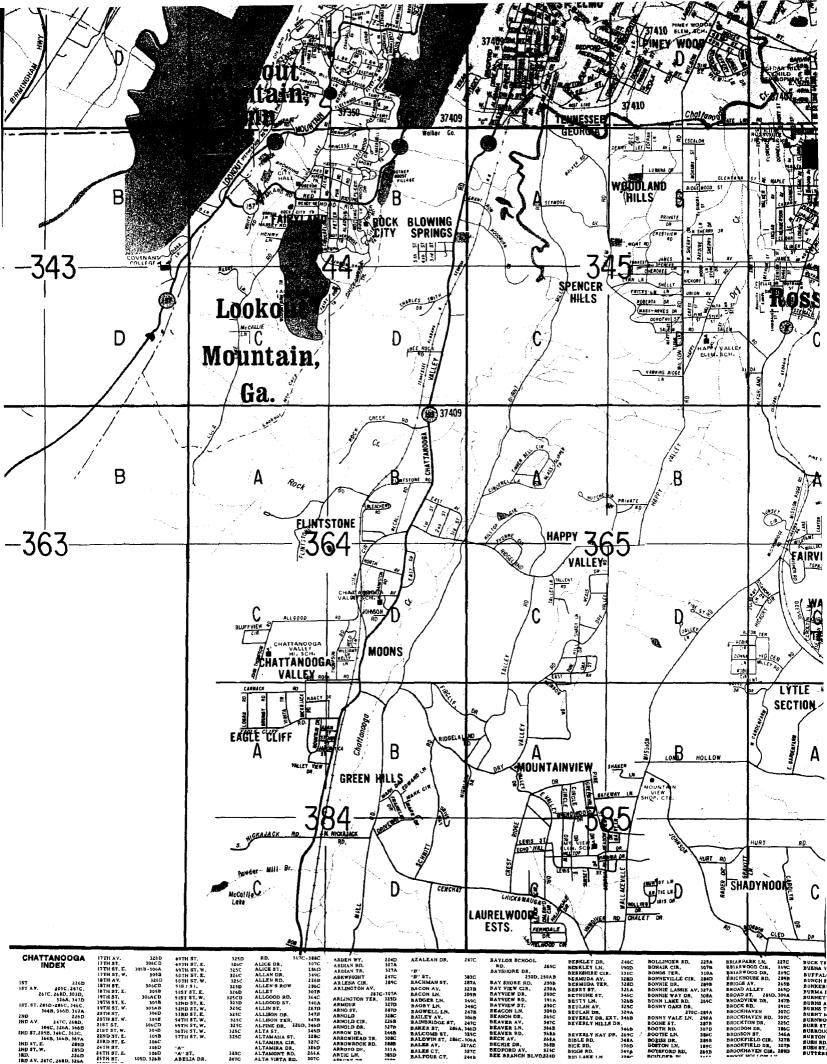
-



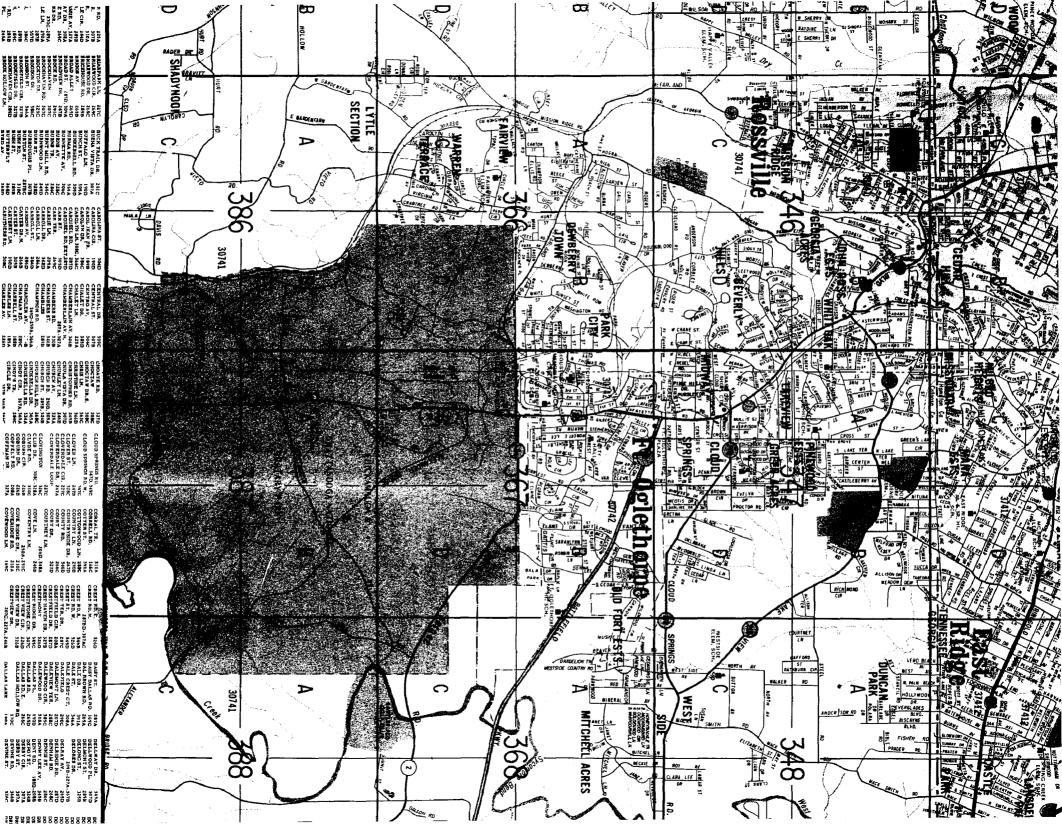




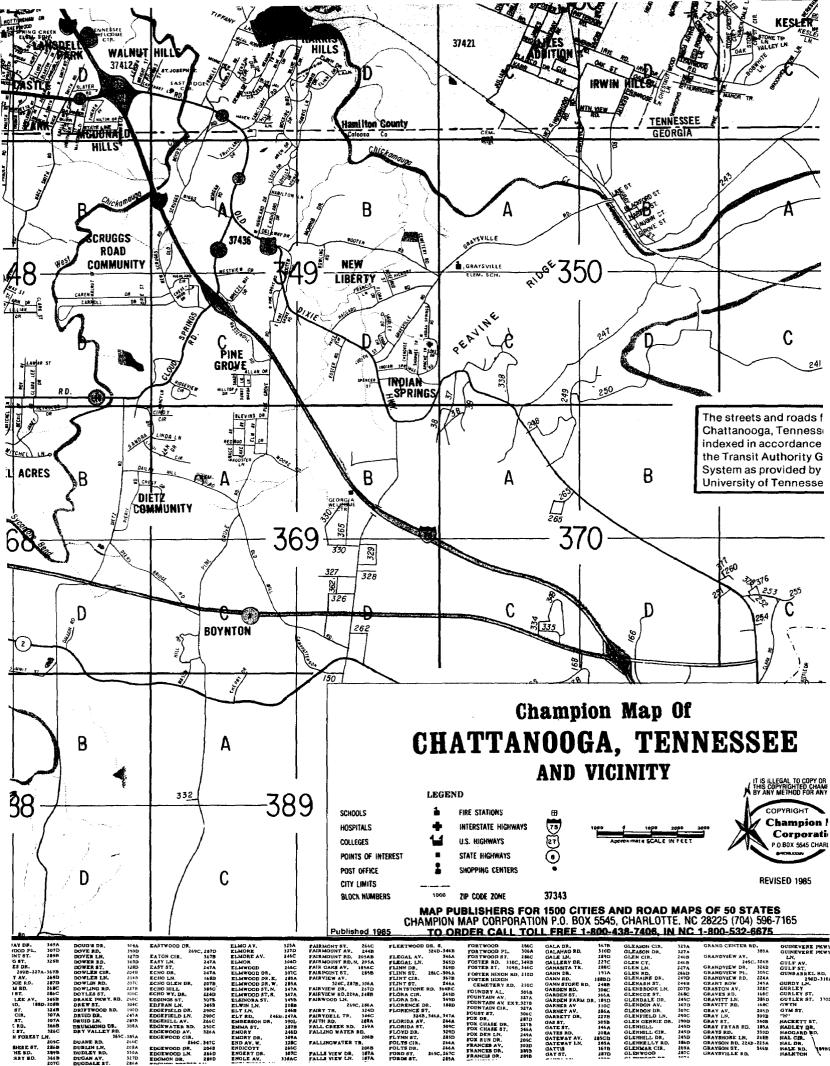




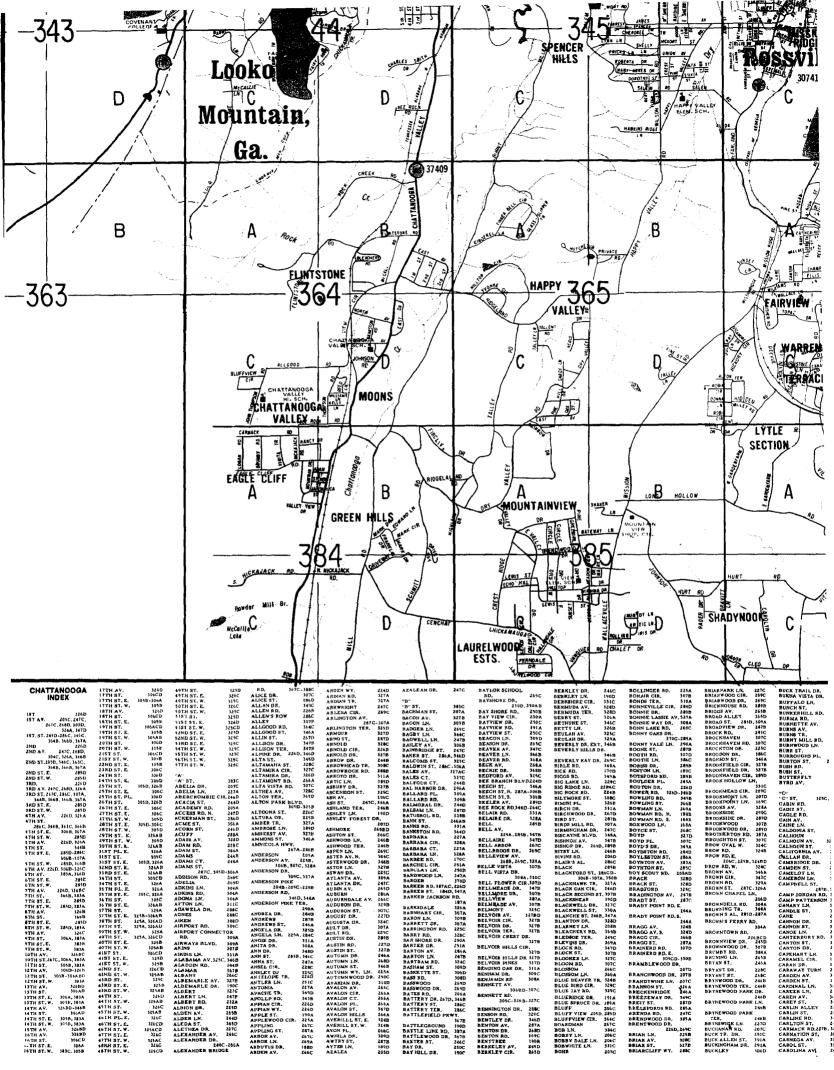
-.



-

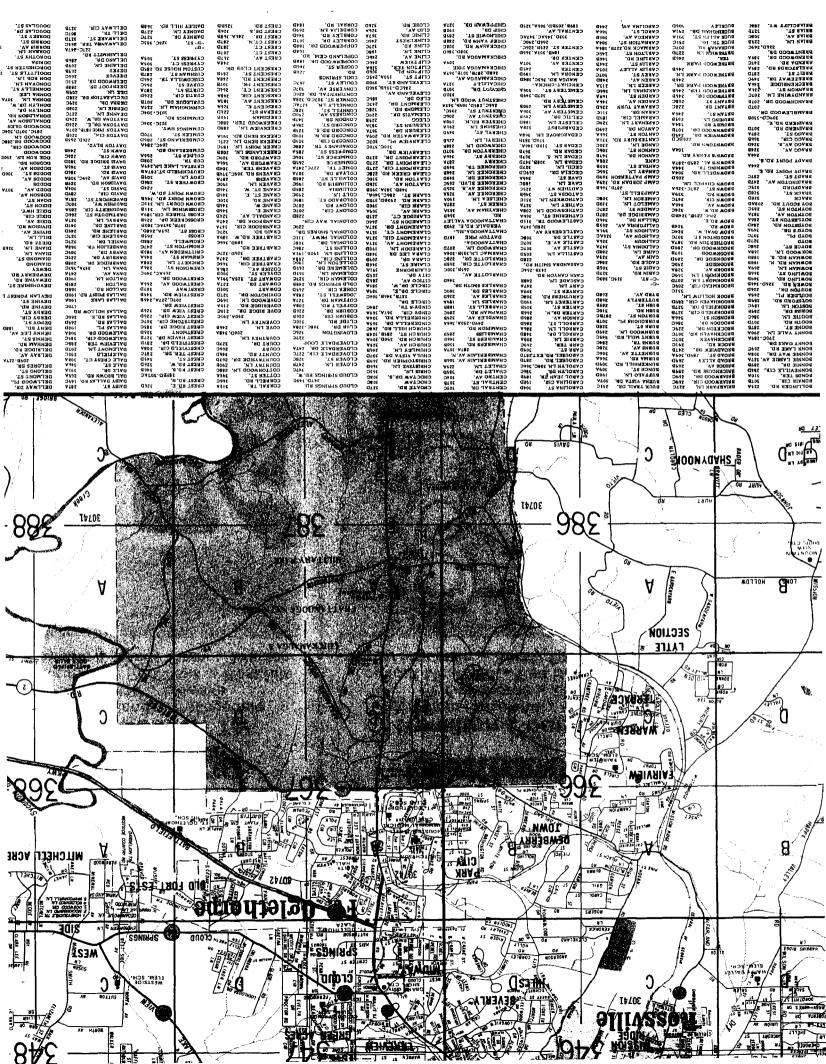


•



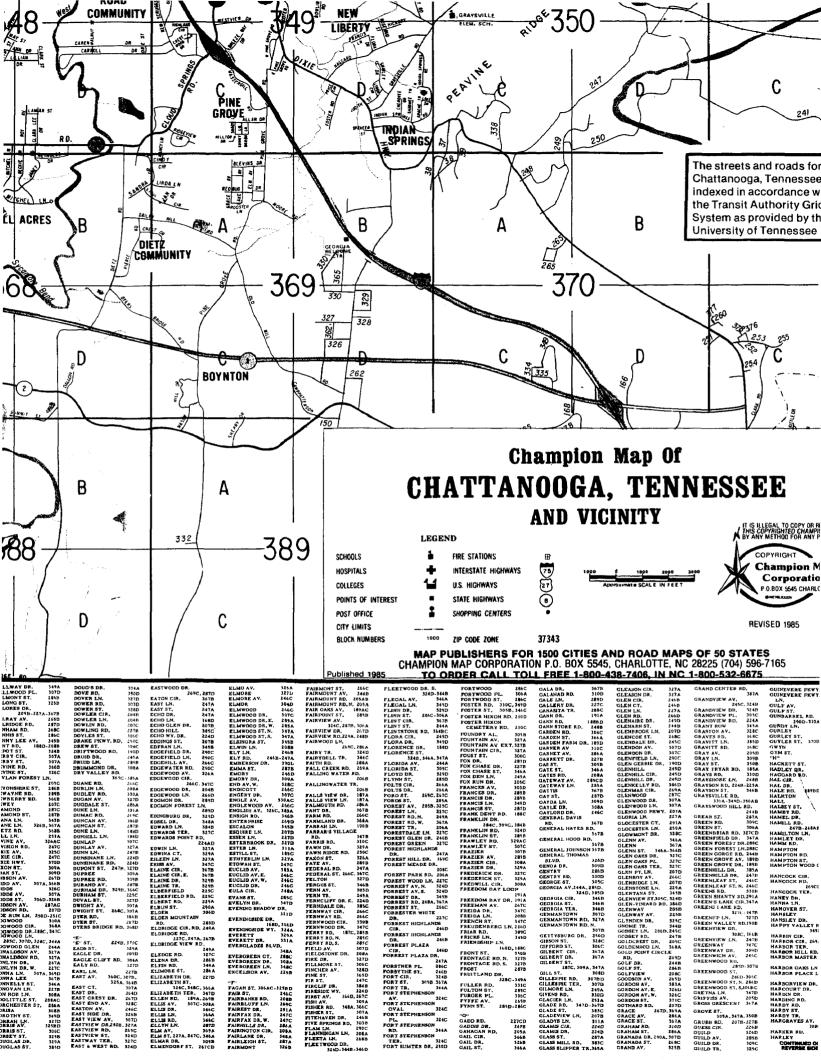
•

--




•

. .

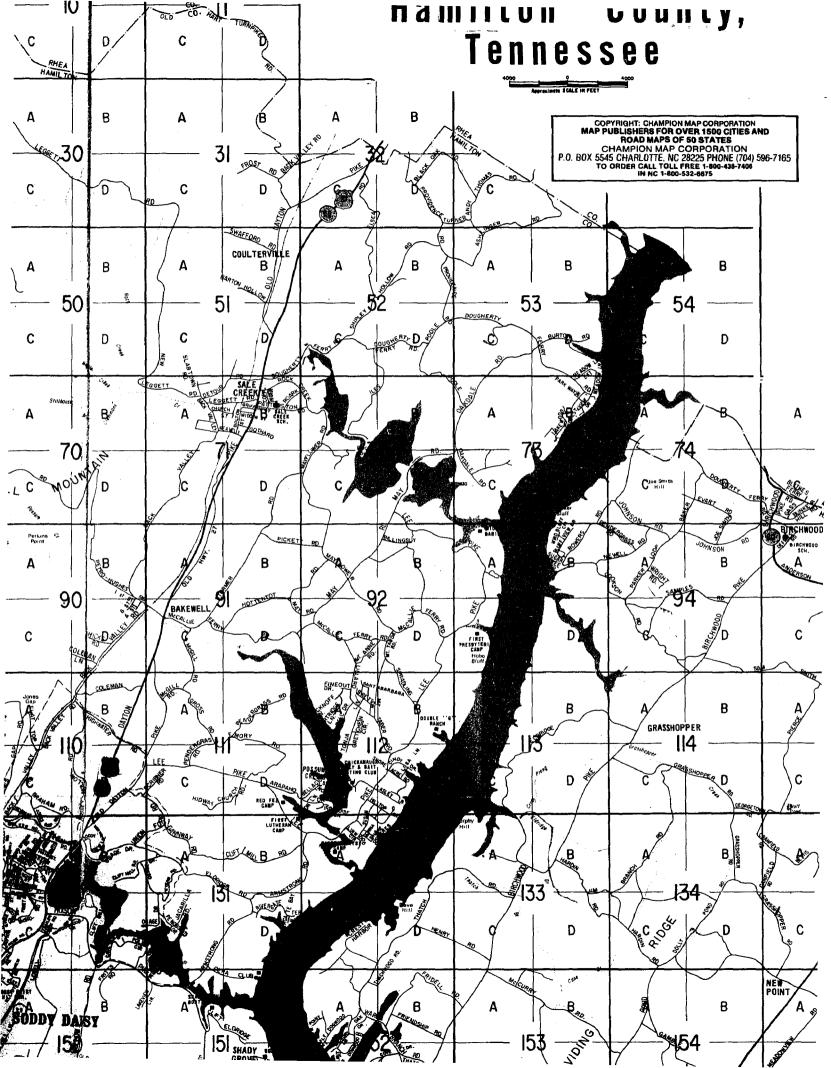


									* = -	
CONTINUED FROM REVERSE SIDE HARLEY LN. 269B HARMONY LN. 168A	KIMBERLY ANN LN.311A KIMBROUGH ST. 2268 KING ST.3058, 309C, 347C KING ARTHUR RD. 309D	MC CONNELL BT. 307A MC COOL DR. 284C MC CORD AV. 387D MC CORMACK DR. 208B	OPAL CIR. 269C OPAL RD. 866C ORANGEWOOD AV. 307B ORBIT DR. 247A	ROCK BLUFF RD. 209D ROCK CITY TR. 344A ROCK CREEK RD. 364B ROCKCREET DR. 244B	STANLEY CREEK 225C STEELE RD. 348A STEGALL ST. 345C STEPHEN LN. 310C	VALLEY DR.E. 385A VALLEY DR.N. 245B VALLEY DR.W. 385A VALLEY LN. 189C	2070, 3250, 34580 WILSON ST. 2840, 3084, 3464 WILSONIA AY, 3084	BOLLINGER RD. 215A BOLTON ST. 71h BOND 130A BONNELIA CIR. 128D	DONNEBROOK CT. 112C DOUGHERTY FERRY RD. 51D-74D DOWLER CIR. 2048	HICKORY VALLEY RD. ZSAD- 109C HIDDEN BRANCHES
HARPER RD. 188C HARPER ST. 265D-2858 HARRIS DR. 529D HARRIS LN. 529D	KING COURT LN. JIIG KING CREET LN. 2278 KINGS RD. 2685-269A KINGSBRIDGE DR. 269A	MC CRAEST, 287C MC CUTCHEON RD. 296C MC DADE LN, 264C MC DONALD DR, 347D	ORCHARD AV. 366B ORCHARD DR. E. 363D ORCHARD DR. S. 383B ORCHARD TER. 346B	ROCKCREST LN. 244D ROCKDALE AV, 205D ROCKDALE DR, 1883 ROCKDALE LN, 1888	STEPHENS ST.287B, 103D STEPHENSON 171C STEPHENSON DR, 367A	VALLEY RD. 267D VALLEY TR. 245B VALLEY BRIDGE RD.	WILSONIA PL. 1278 WIMBERLY DR. 249D WIMBERLY LN. 327A WIMBLETON PL. 291A	BONNY OAKS DR. 269C BONNY VALE LN. 250A BORK 291B	DOWLIN RD. 207C DREW HUNTER RD. 231C-252A DRIFTWOOD DR. 140D	HIDDEN WY. 212A HIDDEN HILL RD. 212A HIDEAWAY RD.
HARRIS ST. 169A. 350B HARRISON AV. 284D. 347C HARRISON DR. 347A HARRISON LN. 250B	KINGS POINT RD. 268A KINGSRIDGE DR. 207D KINGSTON 344A KINGSTON ST. N. 246G	MC DONALD RD. 328D-330B MC DOWELL ST. 208A MC FARLAND 324B	ORCHARD KNOB AV J26A ORCHARD KNOB AV. N. 267C-287AC-306B ORCHARD KNOB AV. S.	ROCKFORD 327B ROCKHAVEN LN. 225A ROCLMEADE 307C ROCKMEADE DR. 307C	STEPHENSON RD. 524C ST_RLING AV. 286A STERLING LN. 208B STERLING RD. 208B	245B VALLEYBROOK CIR. 228B VALLEYBROOK LN.	VIMPTON LN. 189C WINCHESTER 285B WINDING LN. 227B	BOSTON 1668 BOSTON LN. 188D BOWEN LN. 312AD BOWEN TR. 312B	DUBLIN 1.N. 2054 DUCKTOWN ST. 110C DUKE LN. STIT	HIGGINS LN. 188D HIGGINS RD. 151D-187B HIGH ST. 293A
HARRISON PIKE 249B-267D HARRISON RD. 268C	KINGWOOD CIR, J27G KINGWOOD DR, J27C KINSEY ST, 347C KIPPY DR, 309D	MC FARLAND AV. 286A, 346C MC FARLAND RD. 344A MC FARLAND GAP RD.	106D ORGHARD VALLEY DR. 2010 ORCHARD VIEW AV.226D	ROCK MOORE LN. 215A ROCKSHIRE LN. 331B ROCKWAY DR. 307B	STEWART 2278 STEWART ST. 3638 STILL MEADOWS LN. 211D	2080, 2280 VALLEYBROOK RD. 2080-2280 VALLEYCREST LN. 2070	WINDING RD. 227C WINDING WY. 266C WINDING HILLS DR. 227A WINDMERE DR. 307B	BOWERS RB. 938-311B BOWMAN 68D BOWMAN RD. N. 183A BOWMAN RD. S. 168B	DUNHULL LN. 189C DURHAM ST. 130A	HIGH ST.W. 242B HIGHLAND PARK AV. 306C IDGHRIDGE CT. 245D
HARRISON BAY RD, 211C HARRISON & OOLTEWAH RD. 251A HARTFORD DR. 246C	KIRBY AV. 3068 KIRKLAND AV. 3258D KIRKMAN RD. 2908	366B MCGOWEN 308A MCKINLEY BT, 32BC	ORIAN DE. 525A ORIOLE DR. 307D ORLANDO AV. 327C	ROCKY BRANCH RD 204B ROCKY FORD RD, 167B ROCKY FOINT RD, 191C	STIMPSON DR. 327A STINGERS RIDGE RD. 265D STIVERS AV. 286A	VALLEY HIGH LN. 245B VALLEY VIEW DR. 246B, 384A	WINDSOR AV. 326B WINDSOR GT. 307C WINDSOR ST. 287C WINDY WY. 224B	BOXWOOD L.N. 163C BOYD ST. 149C BOYDSTON RD. 284D BOY SCOUT RD.	EAGLE DR. 209C EASTVIEW TER. 273D EBLUN DR. 290A ECHO LN. 168D	HIGHWATER RD. 110B INLLCREST RD. 207B HILLTOP CREST. 112C HILLTOP DR. 272C
HARTMAN RD. 207D Hartman St. 285B Harvard 386C Harvard 51. 326C	KIRK'S CIR. 285A KITTLE DR. 370D KITTLE ST. 391A KIWANA 347B	MC LEAN ST. 205D MC LEMORE COVE RD. 383A MC MILLEN ST. 346A	OR LANDO DR. 226D ORLIN DR. 328A ORMAND DR. 226D ORR ST. 286A	ROCKY POINT CLUB TR. 1900-191C ROCKY POINT RD. 191A ROCKY RIVER RD, 269C	STOCKTON DR. 269D STOKER ST. 384A STONE CIR, 307D STONE DR. 345D	VALLEYWOOD CIR. 209A VALRIE LN. 207B VAN BUREN ST. 246D VANCE AV. 306B	WINER RD.N. 190A WINER RD.S. 190A WINGATE LN. 227C WINGFIELD CT. 205C	2078-2010 BRAGG AV. 324D BRAINERD PD. E. 308D-333C	ECHO GLEN RD. 270B EDGEFIELD DR. 240C EDGEMON RD. 243AB EDGEWOOD DR. 2048	HOKSON BIKE 151C-247C HOKSON RD, 286A HOKSON RD, 286A
NARWOOD DR. 245D NASSLER RD, 224A HATHAWAY DR. 224D, 225C.367A	KNICKERBOCKER AV, 266C KNOLLWOOD DR. 246C KNOLLWOOD TER, 246B	MC OTIS DR. 347D MEADE CIR. 248C MEADOW LN. 2478-267D, 370D	ORTONST, ZETA OBBORNDR, 309C OBCEOLA AV, 347B OBWEGO 268C	RODEO RD. 366A ROGERS RD. 307D, 363C, 366A ROLLING DR. 366B, 385D	STONE ST. 3270 STONEBRIDGE RD. 244D STONECREST CIR. 331C	VANCE CIR, 309A VANCE RD, 209AC VAN CLEAVE 367A VAN DALE RD, 250B	WINTER WY. 346B WINIFRED AV. 226D WINIFRED DR.226C, 347D WINNIESPANN RD. 269D	BRAMLETT DR. 212B BRAMLETT LN. 211D BRAMLETT RD. 212A	EDWARDS RD. 312B EDWARDS POINT RD. 223B EICKNOFF LN. 112A	HIXSON CAMP RD. 166D HIXON SPRINGS HELICAN 166D HOGUE RD. 129C
HATLIN DR. 1688 HAVEN CIR. 227C HAVEN LN. 347D HAVEN LN. N. 227A	KNOLLWOOD HILL DR. 246C KOBLAN CT. 247A KOBLAN DR. 247A	MEADOW ST. 285B MEADOWBROOK DR.246B MEADOWBROOK DR. W. 246A	OVER ST. 307B OVERLOOK DR. 307B OVERLOOK CIR. 244D OVERLOOK LN. 227C	ROLLING HILLS DR.2288 ROLLING MEADOW LN. 184D-185C ROLLING RIDGE DR.3318	STONEHAVEN DR. 244B STONEHENGE DR. 291A STONEPOINT LN. 244D STONERIDGE DR. 207D	VANDERGRIFF AD. 166C VANDIVER RD. 385C VAN DYKE 285A VANESSA DR. 227C	WINSTON RD. 284A WINTER ST. 266C WINTHROP 286A WISDOM AV. 267CD	BRANCH CIR, 211B BRANCH CIR, 164B BRANCH RD, 134A	ELBE DR. 311B ELBE LN, 311B ELDER MOUNTAIN RD, 264B	HOLLAND JOHNSON RD. IBNA HOLLISTER RD. 2040
HAVEN ACRES LN. 368C HAVEN COVE LN. 268C HAVEN CREST DR. 311C HAVENDALE LN. 331C	KOBLENTZ CIR. 287A KOBLENTZ CIR. 287A KOONS RD. 326D KRISWOOD DR. 346D	MEADOWBROOK LN. 323A MEADOWBROOK TR209D MEADOWCREST LN.166B	OVERMAN ST. 286A OVERTON DR. 245D OWEDA TER. 246A OWEN LN. 190A	ROLLINGWOOD ZHEC RONDABOG DR. 304A ROOSEVELT RD. 327D ROOSEVELT RD. 327D	STONE TIP LN. 331C STONEWALL LN. 250D STONEWOOD DR. 207C STONEYBROOK LN. 245B	VAN NESS AV. 309C VANNOY DR. 308A VAN WINKLE CIR. 246D VARNELL DR. 211C	WISTERIA DR. 229C WOLFE 265B WONDER DR. 327C	BRANCHWOOD CIR. 207B BRANCHWOOD DR. 207D BRANSTON RD. 292A BRENDA DR. 212A	ELDRIDGE 113B ELDRIDGE RD.131A-227G ELIOT RD. 150A	HOLLY CIR, 1908 HOLLY CIR, 130D HOLLY HILLS HUA
HAVEN HILL I.N. 329C HAVENWOOD DR. 323C HAWKINS 266A HAWKINS RIDGE I.N.	KUNTZ RD. 201A KYLL AV. 3248 KYLE ST. 307C	MEADOW DEW LN. 3478 MEADOW FALLS LN. 3038 MEADOWLAKE RD. 2668	OWEN, RD, 366A OXFORD RD. 189D, 266C OZARK CIR. 246C OZARK RD, 266B	ROPER RD. 328C ROSA ST. 347A ROSA LAND CIR. 269D ROSA LAND DR. 269D	STONEY HILL LN. 226D STONEY WAY LN. 311C STONINGTON DR. 229A STOVAL ST. 367B	VARNER RD. 189C VARNEY RD. 189C VAUGHN RD. 308C VAUGHN ST. 350B	WOOD ST. 244B WOODBINE WY. 225C WOODBROOK 288C	BRETTON DR. 112A BREWER ST. 273C BRICK HILL LN. 149CD.150C	ELIOT ST. 149B. 150A ELLEN DR. 189A ELMBROOK LN. 212B ELSEA RD. 52A	HOLLY ST. 185C HOLMSTER RD. 205A HONESTVILLE CHURCH RD. 272C
345D HAWKWOOD CT. 208A HAWTHORNE 5T. 285D. 325A	"L" L.A. LN. 329D LABREA DR. 309C LADD AV. 285A	MEADOWLARK LN. 168D, 330A MEADOWLARK TR. 329C MEADOWCOD DR. 208B	PAGE RD. 347B PALERMO DR. 309D	ROSA-LEE TER. 268B ROSALIND DR. 269A ROSCOF LN. 251A ROSC 327D	STOVALL ST.S. 3678 STRATFORD WY. 224D STRATMAN CIR, 330A STRATTON PL, 330A	VERMONT ST. 391A VERNER ST. 189C VERNON TER. 205D VERONA DR. 309D	WOODBURN RD. 245A WOODBURY AV, 226D WOODCLIFF CIR, 223C WOODCLIFF DR, 207D	BRIVAL 130C BROAD ST. 305C BROADWAY 130A BROCKSIDE DR. 290C	ELWIN LN. 208B ELY RD. 246B-247A EMANON 232A EMORY RD. 111B	HOOD CIR. 149C HOPI TR. 273A HORIZON CIR, 192A HORN DR, 189D
HAWTHORNE ST. N. 267CD-286D-287C-306B HAWTHORNE ST.S. 306D HAYMORE AV. 307D	LADDER TR. 2448 LAVAYETTE DR. 347A LA FAYETTE RD. 346B-367A	MEADOWVIEW DR. 345D MEADOWVIEW LN. 148B MELINDA CIR. 268BD MELINDA DR. 268BD	PALISADES CR. DR.244D PALISADES DR. 245A PALISADES DR. 245A PALISADES DR.E. 244D PALISADES DR.5. 244D	ROSE CIR. 303D ROSE TER. 307A ROSEBUD 327D ROSEBUD ST. 349D	STRAUB ST. 326D STRAWBERRY LN. 265C STRINGER ST. 205B STUART 167B	VERO BEACH AV. 348A VESPA 205C VESTER LN. 327D VICKSBURG LN. 250D	WOODEN AV. 346A WOODFERN TR. 208A WOODFIELD LN. 208A WOODFIN AV. 265B	BROW RD, E. 206C-324D BROW RD.W. 324B BROWN'S FERRY RD.	ESQUIRE DR. 207D ESQUIRE LN. 207D EUSTICE RD. 129C EVANS RD. 241D	HOTTENTOT RD. 91D HOTWATER RD. 148A HOUSELY RD. 168C HOUSTON LN. 332A
HAYS ST. 347C HAYWOOD AV, 346C-266A HAZELWOOD AV. 328A	LAFAYETTE ST. 390B LAGUANA DR. 369D LAHUGH DR. 28BC LAIRD LN. 247A	MELODY LN. 326D MELROSE DR. 308D MELTON DR. 269D MELTON LN 259A	PALISADES RD, 244D Palm Beach av. W. 348A	ROSEDALE 309A ROSELAWN DR. 309C ROSEMARY CIR, 269D, 347A	STUART RD. 184D-204B STUART ST. 267C, 247B STUART TER. 266A STUMP RD. 327C	VICTORIA AV. 245D VICTORIA RD. 244D VICTORY CIR. 307B VICTORY ST. 307B-308A	WOODFINCH TR. 329B WOODHILL DR. 244C WOODLAND AV. 185C.285B.346B	BROWNTON RD, 226A BROYLES DR, 311D BRUNLOW HOLLOW RD, 129D	EVART RD. 74D EVENING SHADOW DR. 331A EVENINGSIDE DR. 1/6D	HOWARDSVILLE RD, 334BD HUGHES 67C HUNTER TR, 226D
HAZZARDAV, 286D HEADLYNDR, 209B HEALING BLUFF RD. 284A	LAKE AV. 206C, 369A LAKE AV. E. 346A LAKE AV. W. 346A LAKE AY. W. 346A LAKE DR. 8. 349D	MEMORIAL DR. 265B MEMORIAL ST. 285B MEMORIAL ST. 285B MEMPHIS DR. 247C MENLO ST. 307B	PALMER AV. 205D PALMETTO ST. 306A PALO VERTA DR. 807A PAN GAP RD, 284C	ROSEMARY LN, 310D ROSEMONT DR. 328A ROSEWALD AV, 366D	SUCK CREEK RD. 244C SUGGS ST. 346C SULLIVAN AV. 327C SULLIVAN AV. 327C	VIETO RD, 386AC VIEW AV.E, 307D VIEW AV.W. 307D VIEW DR, 326B	185C, 285B, 346B W DOD LAND CIR, 249A WOOD LAND DR, 327C, 346D W OOD LAND LN, 228C	BUCKINGHAM DR. 291A BUCK TR. DR. 250D BUFFALO I.N. 190D BUNKER HILL RD. 75C	EVERET DR. 331C	IUNTER WOODS DR. 272A HUNTINGTON CIR. 209D HUNTINGTON FOREST
HEALING SPRING RD, 204A HEATHER ST. 328D HRATHFIELD DR, 249D	LARE LN. 250C LARE LR. 347A LARE TER.N. 347A LARE TER.S. 347D LARE CAROLYN DR.	MERCER ST. 307B MERCER ST. 247C MERIDA ST. 328C MERLIN DR. 310D MERONY ST. 265D	PANORAMA DR. 329B PAN VISTA LN. 309D PAPER MILL RD. 2858 PARAGON DR. 226D	ROSEVIEW AV. 307D ROSEWOOD AV. 246A ROSWELL RD. 347A ROSS ST. 346C ROSS ST. 346C	SUMMERST, 286A, 346B SUMMERS DR. 168C SUMMERS PK. LN, 168C SUMMIT AV,	VIEW DR. 5200 VIEW DR.W. 230D VIKING DR. 250A VILLAGE LN.E. 188D VILLAGE LN.W. 188D	WOODLAND RD. 266D WOODLAND VIEW CIR. 325D WOODLANE DR. 246B	BURNS ST. 1689 BURNS ST. 1689 BURTON RD. 53D	FAIRBANKS RD. 2088 FAIREST DR. 251A FAIRINGTON CIR. 208A FAIRMOUNT RD.	DR. 191A DR. 191A HUNTINGTON HEIGHTS DR. 191A HURON LN. 112C
HEATON ST. 287A HEDEKIN RD. 367A HEDGEWOOD DR. 265B HEGGIE ST. 346B	LAKE CREST CIR. 249D-250C LAKE DWELLER LN.	MERONY ST. 265D MERRIAN ST. 265D MERRILL ST. 327D MERRIMAC CIR. 327A MERRIMAN AV. 265B	PARHAM DR. 327A PARK 286B PARK AV. 306A, 366D PARK CIR, 366D	ROSSVILLE 305B ROSSVILLE BLVD, 326A ROTARY DR. 249D ROWDEN ST. 307A	205A, 226C, 307B, 327A SUMMIT DR. 246C SUMMIT ST. 346B, 366D SUMTER AV. 248A	VILLAGE LN.W. 188D VILLAGE GREEN DR. 208D VILLAGE WAY DR. 188D VILLAGE WOOD DR. 188D	WOOD LAWN AV. 264D WOOD LAWN DR. 307C, 328A WOODMERE CIR. 308A	"C" CADD LN. 292A CADDO DR. 292B CAMP RD. 313C-333A	IBSD-205A FAIROAKS AV. 189C FAIRVIEW RD,229A-248B FALLINGWATER TR.	HYATT RD. 169A HYDRUS DR. 192D
HEIDI CIR. 227C HEISKELL DR. 269D HELEN LN. 327C HELENA DR. 227D	LAKE HAVEN CIR. 269A LAKE HAVEN DR. 269A LAKE HAVEN DR. 269A LAKE HAVEN LN. 268B	MERRIMAN AV, 265B MERRY DALE DR, 287D MERRYWOOD LN, 269A MERT ST, 345D METEOR TR, 247A	PARK DR. 290C, 366D-367B PARK RD. 324D PARK RD. N. 248B	ROWE RD. 307B ROWE ST. 346A ROWEWOOD DR. 309D ROWLAND AV. 346A	SUNALAY LN. 309D SUNBEAM AV. 107D, 32BA SUNBURY AV. 327B SUNCREST LN229C, 289D	VILLAGEWOOD DR. 188D VILLARD DR. 347A VILLARD CR. 311C VINCENT AV. 287B VINCENT RD. 230AC	WOODMERE TER. 308A WOODMONT DR. 246D, 327B WOODMORE LN. 308A	CAMPBELL ST. 267D CAMPUS DR. 203C CANFIELD 195A CARD RD. 149D	Z06B FALLS VIEW DR. 187C FALLS VIEW 1N, 187C FARMER 272C	1" IGOU FERRY RD, 1490-1978 IGOU GAP RD, 3100 ILES RD, 72A
HEMIDOGWAY DR. 288C HEMILOCK CIR. 101D HEMILOCK ST. 168C HEMPHILL AV. 307D	LAKE HAVEN LN. 2000 LAKE HILLS CIR. 269C LAKE LAND DR. 250C LAKE MEADOWS DR. 229A	METEOR TR. 247A METRO DR. 227C METRO PARK LN. 227C MIAMI AV. 346A MICHAEL LN. 227C, 308A	PARK RD. W, 324A PARK ST J06A, 347A, 383B PARK CITY RD, 346D-366B	ROWLAND GAP RD. 265C ROY 325A ROY AV. 348D ROYAL DR. 330B	SUNNY LN. 349C SUNNY BROOK TR. 224D SUNNY BROOK TR. 224D SUNNY DELL CIR. 328A SUNNY DELL LN. 328A	VINCENT RD. 236AC VINE 226D VINE ST, 306B VINE WOOD DR. 267D VINIARD-ALEXANDER	WOODMORE EN. 308A WOODMORE VIEW CIR. 308A WOODNYMPH 344A	CARDEN ST. 169A CARINA TR. 192D CARMEL CIR. 189C CAROLINA CIR. 190D CAROL JEAN TR 189B	FARMER RD. 272C FERNWAY RD. 266C FIELDSTONE DR. 208A FINEOUT DR. 112A	ILES RD. 72A TMPERIAL DR. 312C INDUSTRIAL DR. 293C IRONGATE DR. 208B IROQUOIS LN. 112C
HEMPHILL CIR. 307B HEMPHILL ST 307D HEMPSTEAD AV. 307D HENDERSON AV. 346A	LAKEMONT DR. 229C LAKE PENINSULA DR. 229B LAKE RESORT DR. 248D	MICHELINE LN. 247C MICHELLE DR. 328A MICHIGAN 325C	PARKER AV. 246A PARKER LN. 304C PARKETT ST. 347C PARK FOREST 367B	ROYAL CREST DR. 227C ROYAL SHADOWS DR. JJIB ROYSTON ST. 146B	SUNNYSIELD LN. 328C SUNNYSHORE LN. 250A SUNNYSIDE AV. 325C SUNNYSIDE DR. 307D	RD. 387C VINITA TR. 384A VINYARD LN, 291C	WOODNYMPH TR. 344C WOODPINES LN. 208A WOODROW AV. 246AB WOODROW AV. 246AB	CARRIE LN. 209A CARTERET LN. 190D CARY RD. 148B	FINNEY POINT DR. 292A FLANNIGAN LN. 208A FLAT TOP 110A FLORENCE DR. 188D	INVIDUOIS LN. 112C INVIN RD. 303B ISLAND MANOR DR. 212CD ISLAND POINT DR. 212D
HENDERSON DR. 230C HENDERSON DR. E. 368A HENDERSON DR. W. 368A HENDERSON LN. 363A	LAKE RESORT DR. 2485 LAKE RESORT TER.248C LAKE SHADOWS CIR. 229C, 249A LAKESHORE DR. 248C	MIDDLE RD. 289B MIDDLE ST. 305C MIDDLE CREEK RD.244A MIDDLE RIDGE LN. 249A	PARKSDALE AV. 308C PARKSHORE RD. 309B PARKSIDE LN. 269C PARKVIEW 308C	RUBBINS ST. 307A RUBIO ST. 286D RUBY ST. 287A RUGBY PL. 346D	SUNRAY DR. 328C SUNRAY DR. 328C SUNRISE DR. 346B SUNRISE LN. 307C SUNRISE TER. 326D	VIOLA DR. 226D VIOLETTE DR. 191A VIRGINIA AV. 325C, 366C VIRGINIA DR. 385C	WOODS DR, 307B WOODSIDE AV. 326B WOOD SORREL LN. 205C	CASH CANYON RD. 243B CASSANDRA SMITH RD. 228D CASTLEWOOD TR. 331A	FOREST DR. SIZB FOREST PARK RD. ZOGA FORREST ISOC FORSYTHE ST. ZZED	JACABILLA RD. 131C
HENDERSON RD. 245C HENDERSON ST. 2475 HENDRICKS BLVD. 2655 HENDRICKS ST. 2467	LAKESHORE PKWY, 250A LAKESIDE CIR, 189D LAKESIDE CIR, W. 189D	MIDDLE VALLEY RD. 189AC, 208D MIDFIELD DR. 290C MIDLAND PIKE 307B	PARKWAY W, 168C PARKWAY AV, 287D PARKWAY CIR, 307D PARKWAY DR,267D, 288G	RUNYAN DR. 265A RUNYAN RD. 245C RUSSELL AV. 245C RUSSELL ST. 246A	SUNBET AV. 307D SUNSET CIR. 324A, 366A SUNSET DR. 244D, 385C	VIS BOSQUE 225B VISTA DR, 307CD VISTA HILLS DR, 269D VISTON AV, 32BA	WOODSVIEW CT. 249A WOODWARD AV, 307G WOODWARD CIR, 328C	CATHERWOOD LN. 208A CATHERWOOD LN. 208A CATHOWKEN LN. 331C . CAVAN CIR. 3118	FORT SUMTER DR. 250C FOSTER-HEXON RD. 210D FOUNTAIN RD. 169A FRANCIS ST. 130A	JACKSON RD. 1870, 3130-314C JAMES BLVD 225C-244A JAMES DLVD 235C-244A
HENRY LN. 344A HENSLEY RD. 190A HERITAGE DR. 250C HERMITAGE AV. 324D	LAKESIDE LN. 2098 LAKESITE DR.190B-191A LAKE VIEW 327C	MIDLAND ST. 266C MIDVALE AV. E. 265B MIDVALE AV. W. 265B MIDWAY AV. 347C	PARKWOOD 327C PARKWOOD DR. 226D PARLEM DR. 226D PARMENAD LN. 285A	RUSTIC HOMES LN. 225A RUTH Z45B RUTH DR. 249D RUTHERFORD ST. 304D	SUNSET RD. 266C, 324D SUNSET RD.W. 324C SUNSET ST. 366B SUNSET TER. 307C	VITTETOE RD. 363B VIVIAN DR. 226C VOLINTEER DR. 268D, 288B	WOODY LN. 345D WOOLFORD ST, 347A WOOLSON RD, 267BD WOOTEN RD, 349AB	CEDAP 152A CEDAR CREEK DR. 311D CELE CT. 313D CELESTE LN. 188D	FRANK DENT RD 186C FRAZIER AV. 285B FREEDOM BAY DR. 191B	JANE MANOR CLR. 1685 JEANNE LN. 208A JEFFERY 311A
HERMITAGE AV. S. 324D HERRON ST. 347C HETZEL ST. 227A HEWITT LN. 310C	LAKEVIEW DR. 347D LAKEVIEW ST. 347A LAKE VISTA CIR. 268B	MIDWOOD DR. 307D MIRE-EDD LN. 308B MILBRO CIR. 327C MILDRED LN. 289B	PARMENAS LN. 265C PARSONS LN. 205D PASSION RD. 226D PATRICK PL, 309A	RYAN ST. 307C "S" SABLE DR. 269A	SUNSET STRIP 248A SUNSHINE LN. 223A SUPERSPUN AV. 305A SURRY CIR. 311C	VREELAND AV. 265B "W" "W" RD. 225D-245A	WORTHINGTON ST. 286A WOTRING ST. E. 346G WOTRING ST. W. 346C WREN CIR. 329D	CEMETERY 169A CEMETERY LN. 290D CENORA LN. 189D CENTRAL AV. 306C-312A	FREEDOM CIR, E. 311B-312A FREEDOM CIR, W. 311B FREIDA LN. 188D	JENKINS CIR. 150D JENKINS DR. 130A JENKINS RD. 129B, 310D JERSEY FIKE 269C-289A
HAWATHA AY. 205B HAWATHA CIR, 363C HIBBLER CIR. 327A HICKORY 306C, 349D	LAKE VISTA DR. 2688 LAKE WINNEPESUKA RD. 1478 LAKEWOOD AV. 190A	MILDRED RD. 246A MILES RD. 225A MILFORD DR. 347B MILINE ST. 286D	PATRIOT LN. 229C PATTEN RD. 344BD PATTERSON AV. 347C PATTERSON RD.	SABLE RD. 103B SADDLER ST. 145D SAGE GRASS LN. 190D SAINT CHARLES ST.246A	SUSAN LN. 348C SUSSEX LN. 291A SUTTON 227A SUTTON AV. 148C	WACONDA LN. 250C WACONOA DR. 250C WACONOA SHORE DR. 250C	WREN DR. 349A WREN RD. 327D WREN ST. 190A WRIGHT ST. 328D	CENTRAL DR. 189B, 3128 CERA CLUB 151A CHAMBERLAIN AV. N. 287C	FREUDENBURG LN. 226D FRIDELL RD. 152B FRIENDLY C.C. 312A FRIENDSHIP LN. 168D	JOE SMITH 948 JOHNSON 171C JOHNSON RD. 74C-94B-187B
HICKORY AV. 246D HICKORY CIR, 366C HICKORY LN. 266A, 309B, 367B	LAKEWOOD CIR. 229C LAKEWOOD ACRES DR. 250D LAMAR AV. 246A	MILL ST. 287A MILLARD RD. 170D MILLER AV. 265B MILLER DR. 328A	PATTON 127C PATTON 127C PATTON DR. 327C PATTON PKWY, 265D	SAINT ELMO AV. 325A SAINT ELMO WY. 305C SAINT JAMES AV. 328C SAINT JOHN ST. 190C	5WAFFORD 168A 5WANEY ST. 287C 5WAN RD, 269B 5WANSDN 225A	WADE DR. 3278 WAFFORD ST. 348A WAHEELA AV. 326D WAKE DR. 346B	WYANDOT ST. 307A WYATI PL, 256C WYBODA CIR. 307C WYNDSOR DR. 189C	CHAMPION RD. 250A CHARBARR CIR. 331B CHARBELL ST. 188D CHARLEE LN. 189C	FRIENDSHIP RD. 152B FROST RD. 11B FRYE 171C FULLER RD. 331C	JOHNSON ST 130A JONES RD. 110C JONES CAP RD.68D-110C JOSEPH LN. 190C
HICKORY RD. 1898 HICKORY ST. 3264 345D-3464-347A HICKORY ST. N. 286D,	LAMAR ST. 348D, 371C LAMONT LN. 246A LANCASTER 246C LANCASTER AV. 245D	MILLER RD. 189C.249D MILLPORT RD. 347A MILL STREAM DR. 250B MILNE ST. 287C	PATTON CHAPEL RD. 304A PAULA LN. 246B, 366D PAULINE CIR. 309D	BAINT JOSEPH ST. 329C SAINT MARKS AV.N 308C SAINT MARKS AV.S.326A SAINT PAUL ST. 287D	5WANSON RIDGE RD. 310D 5WEET ST. 327B 5WEET N. 308C	WAKE ST. 346B WAKEFIELD LN. 186D WAKE ROBIN DR. 329C WAKILLA DR. 326B	WYNNWOOD RD. 327A "Y" YALE DR, 328C	CHATTANOOGA E. 290B CHELSEA LN. 190A CHER BETH CIR. 312A CHERRY ST. 293A	"G" GADD RD, 227AD GANAGAN RD, 205A GANS GANN RD, 188B	JOSEPHITER, 190C JULIAN RIDGE RD, 331A
287A. 3068 HICKORY ST. S. 3068-326A HICKORY HILL DR. 250A	LANCASTER CIR. 245D LANCASTER DR. 225C LANCE LN. 391A LANCELOT RD. 310B	MILTON ST. 287D MIMBRO LN. 327A MIMOBA 226B MIMOSA CIR. 269B	PAUL KERN LN. 246D PAUL MAR DR. 226D PAUL MAR DR. 226D PAW TR. 268D-269C PAWNEE TR. 308C	SAINT THOMAS ST. 329C SALEM RD, 345AD SALOMA ST. 263D SALUDA ST. 288A	5WEETBRIAR AV. 1278D 5WEETBRIAR AV.S. 1278 5WEETBRIAR CIR. 1278 SWEETLAND DR. 2658	WALDEN AV. 309A WALDEN CIR. 168B WALDEN WOOD I.N. 203D WALDON CIR. 168B	YIELDING RD. 251A YORK ST. 287B YORKSHIRE LN. 207C YORKSHIRE LN. 269A	CHERRY ST. E. 293A CHESHIRE LN. 291A CHESTER RD, N. 190A CHESTERFIELD LN. S.	GAMBLE RD. 154A GANN 171C GANN RD. 140C-188D	KAREN DR. 168D KATY KIM LN. 313C KELL LN. 184D KELL RD. 204B
HICKORY HOLLOW LN. 311A HICKORY NUT LN. 227D	LANCER LN. 331A LAND RD. 326D LANDAU RD. 244D LANDER AV. 324D	MIMOSA DR. 168C MIMISA TR. 269B MINEQLA 347B MINERAL AV. 368A	PAYNE RD, 309B PEACE ST. 190A, 265B PEACH RD. 268D	BAMUEL AV. 285B BAMUEL ST. 285B BANCTUARY RD. N. 329D SANCTUARY RD. S. 329C	SWOPE DR. 328C SWOPE RD. 328C SYCAMORE DR. 364C SYCAMORE ST. 328C	WALDRON ST. 324C WALKER 309C WALKER AV, 286D, 346A, 367A	YOUNG AV, 286A YOUNG RD, 88A,268C YOUNG ST, 306D YOUNGBLOOD DR, 366B	208D CHESTNUT LN. 208B CHICKAMAUGA AIR POR T 108D	GANN STORE RD, 243B GANNWAY RD, 131A GAP BOND RD, 116C GARD RD, 149B GARDEN FARM DR, 189C	KELLY'S FERRY RD. 303D KENNY 169D KEY-HULSE RD. 205D
HICKORY RIDGE DR291C HICKORY VALLEY RD. 289D-290A-309C HICKORY VALLEY RD. N. 250C	LANE 366A LANE DR. 225A LANIOR CIR. 3278 LANIOR ST. 3278	MINK PLACE DR. 269C MINNEKAHADA DR. 266C MINNEKAHADA PL. 266C MINNETTA LN. 225B	PEACH ST. 566A PEACH BLOOM DR. 307D PEACHTREE 306D PEACHTREE DR. 326D	SANDA LWOOD DR. 188D SANDA LWOOD HGTS, DR. 188CD SAND DUNES DR. 229B	SYLVAN 205D, 327C SYLVAN AV. 308A SYLVAN DR. 307B, 324D SYLVAN ST. 265D, 307B	WALKER RD. 1858, 2908, 345A, 348C WALL ST. 306A WALLACE LN. 366A	YOUNGTOWN RD. 263C-288B YUCGA DR. 347B YVONNE CIR. 365A	CHOC TAW AV. 2058 CHURCH ST. 71A, 169A-2928 CICERO TR. 3118	GASS RD. 75C GATES RD. 208A GEORGETOWN PIKE 1948-253C	KINGS RD. 2688 KINGSBORO ST. 169A KINGS POINT RD. 268A
N. 230C HICKORY VIEW LN. 309B HICKORY WOODS LN. 227D HICKS RD. 308C	LANOKA ST. 265D LANSDELL RD, E. 326D LANSING 286C LANTANA LN. 269B	MINNIE ST. 225A MINOR ST. 285B MIRIAM RD. 309D MISSING LINK ST. 346D	PEACHTREE ST. E. 346A PEACHTREE ST. W. 346A PEACHTREE TER, 326D PEAK ST. 2858 PEARL, 265D	SANDERS DR. 246R SANDERS RD. 324B SANDRA DR. 368B SAND SWITCH MILL RD.	SYLVIA CIR. 269C SYLVIA DR. 347C SYLVIA ST. 345D SYLVIA TR. 324B	WALLACE PL, 306B WALLACE ST, 306C, 366A WALLACE VILLE RD, 385D	-2* ZIEGLER 2858 ZIEGLER RD. 310C	CINDY DR. 112D CITICO AV. 286D CLARA DR. 209B CLARENDON LN. 190D	GEORGETOWN RD, 114D GERMANTOWN RD, 307D-327A GERMANTOWN RD,	KETTRELL RD. 204B KNOLLCREST DR. 251D KUNTZ RD. 204B
HIDDEN ACORN CT. 249A HIDDEN BROOK LN. 224B HIDDEN HARBOR RD.	LANTERN RIDGE LN. 291C LAPORTE DR. 207C LABA I.N. 269A	MISSION AV. 287C MISSION DR.S. 346BC MISSION TER. 307A MISSIONAIRE AV. 326D	PEARL AV. 383A PEARL 5T, 285B PECK DR. 328C	207D-227B SANDWOOD CIR. 250B SANFORD AV. 50BA SAN HSI DR. 326C	"T" TABITHA DR. 227C TACOA AV. 328A	WALNUT ST, 205A WALNUT RD. 189B WALNUT ST, 267B, 346A, 348D	ZORIN DR. 266A HAMILTON	CLARK RD. 250C CLAYTON 129D CLEARWATER RD, 209A CLIFF 130A	307D-327A	"L" LAKE CAROLYN LN.166D LAKE DEVELLER LN. 210A
229A HIDDEN YALLEY RD. 566C HIGGINS 187B	LARCHMONT AV. SOBC LARCHMONT AV. N. 204G LARCHMONT AV. S. 328A LAREDO AV. 327C	MISSIONAIRE AV. 8, 327D MISSION OAKS DR. 327C MISSION RIDGE OVAL 307C	PECKINPAUGH DR. 269C PEELE'S ST. 346A PEEPLE'S ST. 3-6A PEERLESS AV. 285B	SANTEELAH ST. 2468 SAPULPA ST. 288A SARAHLYNN LN. 367B SARASOTA DR. 247B	TACOA CIR. 328A TACOA ST. 246BC TAFT AV. 306C TAFT HWY. 184D,225C	WALNUT GROVE RD. 330A WALSH RD, 285A WALTER ST, 323B	COUNTY	CLIFF DR. 293D CLIFT 130C, 171C CLIFT CAVE RD. 130D CLIFT ELDRIDGE 151A	GLASS ST. 287A GLENFIELD LN. 290C	LAKESHORE DR. 73B LAKESIDE CIR. 190C LAKESIDE DR. 189D LAKESIDE RD. 172D
HIGGINS LN. 189C HIGGINS RD. 1872 HIGGS ST. 288A HIGH ST,285D, 366A, 370D	LAREDO CT. 327C LARK LN. 227C LARKIN AV. 308A LARKWOOD LN. 289D	MISSION RIDGE RD. 366AC, 385B MISSION VIEW AV. 327B MISSISSIPPI AV	PEGGY LN, 287D PEGRAM CIR. 367C PENN AV, 325A PENNAYLYANIA AV,207B PERIMETER DR. 309A	SARATOGA LN. 109D SASHA LN. 230C SAWYER Z65D SAWYER RD.	TAGGART DR. 227A TALATHA ST. 268C TALLADEGA AV. 309A	WALTHALL AV. 126C, 381A WALTON AV. 268D WANDA LN. 349C	1ST AV. 166D 1ST ST. 90D, 292B 2ND AV. 166D 2ND ST. 292B	CLIFT MILL RD. 130BD-131B CLIFTON BEND RD. 29D CLIPPER DR. 31B	GLOCESTER CT. 291A GLOVER LN. 253A GLYN DOWNING DR.292D	LAKESITE DR. 1908 LAKEVIEW CIR. 1508 LAKEWINDS DR. 213C LAKEWOOD AV. 190A
HIGHBURY DR. 207D HIGHCREST CT. 227C HIGHCREST DR. 217C HIGHCREST RD. 224D	LARRY DR. 308A LARRY LN. 327A LABRY ST. 347A LASLOMAS DR. 329A	244A B- 266C- 286A MITCHELL AV. 265B, 368A MITCHELL DR. 324D	PERIWINKLE LN. 229C PERRIN AV. 347C PERRY RD. 307B	1869 -2058, 2650 6AWYERS RD. 1660 SCARPSHIRE LN. 1648 SCENIC HWY. 3240	TALLADEGA DR. 309A TALL PINE TRAILER RD. 168B TALLENT RD. 365C TALLEY GIR. 367A	WANDO DR. 327B WAR ST. 286A WAREINGTON LN. 227C WARMICK 190A	JRD 130A 3RD AV. 106D 3RD ST. 286C, 292B 4TH AV. 326A	CLONTS RD. 334C CLUB DR. 232C COASTAL DR. 232A	GOLD POINT CIRCLE RD. 209D-244B GORDON ST. 150C	LAKEWOOD CIR. 191A LAKEWOOD DR. 73B LAMONT RD. 230C LANCER LN. 331A
HIGH DOWN CT. 244B HIGHLAND 326B HIGHLAND AV. 325B HIGHLAND CIR. 247A, 349C	LATIMORE ST. 307A LATTA AY, 266B LATTA ST. 267A LAURA ST. 287C	MUTCHELL LN. 368A MUTCHELL ST. 305B MIXON 265D MOCCASIN BEND RD.	PERRY ST. 309C PERSIMMON 287D PETER PAN ND. 3448 PETERS LN. 391A PETERSON 316D	SCENIC VIEW DR. 311A SCHMIDT LN. 346D SCHMIDT RD.346D-347C, 327D.384D	TALLEY CIR. 367A TALLEY LN. 365CD Talley RD. 307D-308A, 365C Talley Ter. 307D	WARMICK 190A WARNER LN, 327D WARREN DR, 104A, 366C WARREN SL, 304A WARREN SL, 347A	4TH ST. 292B 5TK ST. 292B 6TH AV. 326C 9TH ST. 285D	COBBLY KNOB 312AD COFFELT 208A COKE OVEN 149C COLEMAN 110B COLEMAN LN. 90D	GRAHAM RD. 109D GRAMBLE RD. 153A	LAPCRITE DR. 207C LASATA CT. 211D LASATA LN. 211D LASLEY LN. 112D
247A, 349C HIGHLAND DR.266C, 385A HIGHLAND DR, E. 349A HIGHLAND DR, W. 349A HIGHLAND RD, 247C	LAURALWOOD 327C LAUREL 307C LAUREL DR 246C LAUREL LN, 324BC	305A MOCCABIN COUNTY RD, 285A MOCKING NIRD DR, 329C	PETERSON JIDD PETERSON J30B-331A PETTY RD, 330B-331A PETTON DR. 208B PHELPS ST. 327C PHILLIPS DR. 367A	SCHOLFIELD AV. 324D SCHOOL DR. 227B SCHOOL ST. 285B, 287D, 325A 347A	TALLEY TER. 307D TAMARACK CIR, 327A TAMARACK TR, 327AC TAMPA 285B TANAUER CIR, 329C	WARKEN SI, 547A WARSHAM AV, 327B WARWICK AV, 19DA WARWICKSHIRE DR, 190B WASHINGTON CIR, 2491	20TH ST. 305B 23RD ST.E. 306C 34TH ST.E. 326A 38TH ST. 325B	COLLEGE 193A COLLEGE 193C-313A COLLEGE DR. 293C-313A COLLEGE TR. 313C COLLEGEDALE DR. 293D	GRASSHOPPER RD. 114D-135C	LAURA LN. 313D LAURBROW RD. 109D LAUREL ST. 185C LAURE ST. 168C
HIGHLAND ST.307B, 324B HIGHLAND TER.DR. 246D HIGHLAND WY. 247A	LAUREL ST. 185G-225B-244B LAUREL CREEK DR. 185C	MOCKING BIRD LN. 344B, 368A MOHAWK ST. 345B MOHAWK TR. 346B	PHILLS DR. 309D PHOENIX AV, 307B PHOENIX AV, 307B PHYLLLS LN, 325B PICKERING AV, 246C	SCHOONER CIR, 1940 SCHOONER BAY LN, 1248 SCOTT AV, 328C SCOUT LN, 228C	TANAKA TR. 329C TANFORAN 326D * TANGLEWOOD RD, 266A TARLTON AV. 325B	WASHINGTON RD. 346B, 366B WASHINGTON ST.	"A" "A" ST, 90D ACCESS RD, 169D	COLLEGE HILL RD, 313C COLLEGE VIEW CIR. 293C COLLETON LN, 190C	GRAY FRIAR RD. 336A GRAY FRIAR RD. 185A GRAYSTONE LN. 292B GREEN ACRES DR. 312A	LATTON DR. 313B LAYTON LN. 314A LEA RD. 329B LEA CREST LN. 209A
HIGHLAND PARK AV. N. 306B HIGHLAND PARK AV. 8. 306C HIGH POINT DR. 266A	LAURELWOOD CIR. 385C LAVERN DR. 309C LAVONIA AV. 246A LAWN 265D	MONTLAKE RD. 168C MONROE 327D MONROE ST. 287C MONT RD. 345B	PICKETT GULF RD, 187C PICTURE RIDGE RD311D PIEDMONT CIR, 246C PIED PIPER TR, 344A	SCOUT RD. 2019 SCRUGGS RD. 349A SEA COVE LN. 2468 SEA HAVEN DR. 2298	TARPON TR. 269A TAYLOR ST. 267AC TEAKWOOD DR. 269A TEEPEE DR. 269D	WATAUGA LN, N, 324D WATAUGA LN, S, 324D WATAUGA ST, 306C-326A WATER RD, 250A	ADKINS RD. 304A AIRBORT CONNECTOR RD. 309A ALABAMA RD.314D-334D	COLLINS LN. 190B COLLINS RD, 170B COLONIAL PKWY, 310E COLORADO ST. 189C	GREENFIELD RD. 172A GREEN GROVE AV. 189D	LEDFORD RD. 89D LEE HWY. 273D-309B LEE PIKE 72D-131B LECONTT RD. 10A-70P
HIGH POINT DR. 266A HIGHRIDGE CT. 265P HIGHRIDGE CT. 265P HIGHVIEW CIR. 266B	LAWERANCE ST. 347C LAWRLICE AD. 386A LAWS AV. 308C LAWSON PL. 265D	MONTCLAIR DR. 346D MONTCREST LIK. 230A MONTCREST CIR. 250A MONTCREST DR. 250A	PIERCE AV. 286D PIERCE RD. 3683 PIERCE ST. 366AB PIERE CIR. 286A	SEAMORE ST. 187D SEARLE ST. 261D SEBRINA LN. 227C SECOND AV. 166D	TELEPIE DX. 2000 TELEPHONE ST. 225BD TELEPHONE ST. 225BD TELETHA LN. 207A TENNESSEE AV.	WATER ST, 325B WATERHOUSE AV. 328C WATERRACE 326B	ALBEMARLE DR. 1900 ALLEGHENY DR. 3110 ALTAMOUNT RD. 266A ALTON PARK BLVDJ258 AMERICEF 10	COLUMBUS RD. 190C CONCORD RD.N. 309D CONCORD RD.S. 329B CONGRESS LN. 250D	GREEN POND RD, 150D-169AB GREENS RD, 90B GREEN SHANITY RD,	LEMING LN. 188D LEVI RD. 187C-207A LEVI GEM. RD. 206B LEWIS RD. 128C.293D LEWIS ST. 149C
HIGHVIEW DR. 246B HIGHWOOD DR. 247AC HILL CIR. 367A	LAWSON ST. 246D LAWTON ST. 246A LAYFIELD RD. 329C LAYNE RD. 168C	MONTEREY DR. 287D MONTGOMERY RD. 227C MONTVALE 225C MONTVIEW DR.	PIKE 226B-246A PINE 269C, 309A PINE AY, 324B PINE DR. 290A, 325A	SEDGEWOOD DR. 250A SEDMAN RD. 189B SELCER 187B SELLS DR. 327A	244A, 308C, 325C TENNESSEE ST, 346B, 391A	WATKING ST. 306D WATKING ST. E. 324B WATKING ST. W. 324B	AMBROSE LN. 189D AMNICOLA HWY. 2675-2668 AMOS RD. 273A	COOKSON RD. 93B COPELAND CEMETERY RD. 168C COPFINGER RD. 71B	GREEN'S LAKE RD. 327C GREEN'S LAKE RD. 327C GREEN VALLEY 190E GREENWOOD RD. 212D	LILLARD 112A LINDY LN, 188D LINWOOD CIR, 132A
HILL DR. 267A, 329C HILL RD. 226B HILL ST. 329C, 287C HILL ST. 283B KILLANDALE DR. 385C	LAZARD ST. 327D LAZENBY RD. 225D LEA RD. 329B LEA CREST LN. 209A	307AD-308C MONTE VISTA DR, 307D MONTYNE DR, 347C MOODY SAWYER RD.	PINE DR, 290A, 323A PINE RD. 168C PINE ST, 205D, 244B, 285D, 310D, 325A-345D- 346B-325A-345D-346B-	SELMA ST. S. 246C SEMICIRCLE DR. 246C SEMINOLE DRJ07A-327A SEMINOLE DR.8.	TEPEF DR. 268D TERESA DR. 347D TERMINAL RD. 265C	WATSON CIR. 370D WATSON RD. 247A WATSON ST. 305C, 324D WATTS AV. 109C	ANDERSON PIKE 204B-205C ANDERSON RD. 95A ANDERSON TER. 296A	CORRAL RD. 116 CORBETT RD. 1718 CORRAL 284D COTTER 2018	GRETCHEN CIR. 112A GRETCHEN CIR. 112A GRUFFIN ST. 71B GROSS RD. 111A GROSS RD. 111A	LISA LN. 112D LISA LYNN DR. 189C LITTLE BEND RD. 166B LLOYD SFRINGS RD. 13A
HILLBROOK 2278 HILLBROOK LN. 207D HILLCREST 307D	LEAFWOOD 227A LEAMON RD. 249B LEANN CIR. 248C LEARNING LN. 308A	227A MOON ST. 2878,366B MOONGATE DR. 291A MOORE DR. 366C	3468-3254-3450-3468- 3668-3854 PINE ST. E. 347A PINE ST. N. 3468 PINE BREEZE RD. 265D	326D-327A SEMINOLE CREST LN, 327A SEMMES 367B	TERRACE 346B TERRACE RD, N. 328A TERRANCE DR, 209A TERRA VERDE DR, 310C	WAUCHULA ST, 280A WAUHATCHLE PIKE 323B WAVERLY ST, 265D WAYNE AV, 285A	ANDY THOMAS RD. 33C ANN ST. 293A ANTLER LN. 250D APISON PIKE 292A-334A	COUNTRY VILLAGE DR. 272C COURTNEY LN. 206D COVE PL. 152C	GRUBB RD. 207D-227B GULF 186D GUNBARREL RD. 310C GUNBARREL RD. 310C	LOBLOLLY LN. 293E LOFTIS RD. 189C LOGGER LN. 188D LOMA CITA LN., 293C LONDON AV. 189B
HILLCREST DR. 250D, 346D HILLCREST RD. 208A, 266B	LEASIDE LN. 208D LEAVITT DR. 225A LEAVITT ST 305B LEAWOOD ST. E. 246A	MOORE LN. N. 308C MOORE RD. 30EA, 369A MOORE RD. N. 30BC MOORE RD. S. 3278	PINE BROW TR. 331C PINE BURR LN. 284B PINE CREST DR. 311A	SENECA 325A SENTINEL LN. 251C SEQUOIA DR. 10AC SEQUOYAH TER. 190C	TERRA VISTA DR. 269C TERRELL ST. 307B TERRI LN. 383A TERRY CT. 347D	WAYNE DR, 365D WEAVER ST. 328A WEBB CIR, 226B WEBB RD, 269A	APPIAN WY. 226D APPLE ST. 190A ARAPAHO DR. 111D ARBUTUS DR. 168D	COVE CLIFT RD. 130C COX LN. 149B CRABTREE RD. E, 189Dy	ACYPEY LN. 252D	LONDON LN, 533D-534C LONGVIEW RD, 189C LONNIE LN, 313C
HILLMONT LN. 227G HILL'N'DALE DR. 304A HILLS DR. 227B	LEAWOOD ST. W. 246A LECLERCO DR. 327A LEDFORD DR. 309D LEDFORD ST. 307B	MOORE ST. 508A MOOREMONT TER. 507B MOREVIEW RD. 529C MORGAN 227A	PINE FOREST 207C PINE GROVE DR. 310A PINE GROVE RD. 269AC PINE GROVE RD. E. 349C DINE GROVE RD. E. 349C	SEQUOYAH NUCLEAR PLANT ACCESS RD. 170A SERENA DR. 2098	TERRY I.N. 221C TERRY ST. 346B TESSIE LN. 227C TEXAS AV. 324D	WEEFS RD. 168A WEEKS ST. 245C WEIGELIA DR. 269D WELDON DR. 327A	ARMSTRONG RD. 131CD ARNAT DR. 128C ARROW DR. 2448 ASH 206C	CRANFIELD RD, 131 CRAWLEY RD, 140C	HALERD. 189D HALERT. 205D HALLET RD. 130C	LONNY LN. 313D LOOKOUT MOUNTAIN SCENIC HWY. 324D LOOP RD. 129D
HILLSBORD DR. 127A HILLSBORD RD. 147A HILLSDALE CIR. 250A HILLSIDE DR. 1078D	LTE AV. 324B-325C-346A, 383A LEE CIR. 367A LEE HWY. 305D	MORGAN AV. 306C MORGAN CIR, 367B MORGAN LN, 226B MORGAN LN, N, 206D	PINE GROVE RD. W. 349C PINEGROVE TR. 300D PINE HILL DR. 347C, 365C PINE HILL RD. 347C	SEVERN TR. 287D SEVIER ST. 188B SEWANEE DR. 328C SEWER ST. 266C	THAMES RD. 350A THELMETA AV. 330A THIRD AV. 166D THOMAS 266A	WELLINGTON DR. 291A WELLINGTON DR. 291A WELLINGTON LN. 227C WELLS ST. 265B-347A WELLTHOR CIR. 190B	ASHER 293D ASHLAND TER. 246B ASHLEY LN. 190D ASHLEY FOREST DR.	CREESMAN 190B CREST 132A CREST RD. 331D CREST RD. N. 307A	HAMBY RD. 1708, 1718 HAMMIL RD. 247D-325D HAMILTON 1698 HAMLET DR. 3318	LORA LN. 313C LORI LN. 207B LOST OAKS DR. 291C LOU LN. 149D
HILLSVIEW DR. 265A HILLTOP CIP. 365A HILLTOP DR. 349C, 385C HILLTOP RD. 226D	LEE PKWY, DR. 290C LEE ST. 327D LEE & GORDON RD. 363D	MORGAN LN, N, 206D MORGAN RD, 349A MORIN RD, 530B MORNINGSIDE DR, 168D, 506D	PINEHURST LN. 224D, 246A, 30BB PINELAKE DR. 250D	SEYMORE AV. 343A SHACKLEFORD RIDGE RD. 204C SEADOW LN. 18YA	THOMAS AV. 345C THOMAS DR. 347C THOMAS LN 227D-147B THOMAS LN. 227D, 347B	WELLTHOR CIR. 190B WELWORTH AV. 328C WENDY CIR. 170B WENDY TR. 344A WENTWORTH AV. 323C	ASHLINGER RD. 53A AYTES LN. 189C	CREST RD, 5. 326D CRESTMONT DR. 313C CRESTVIEW DR. 73B-246B	HAMPTON RD. 225C HANCOCK RD. 269CD HANNAH LN. 188D HARBOR RD. 151D	LOUISE LN. 273C LOVE LN. 191A. 208B LOVE LADY RD. 149D-170C
HILLTOP ST. 3278 HILLWOOD RD. 2870 HILTON DR. 3380 HIRAM AV. 2650	LEEMONT DR. 329B LEINBACH RD. 346B LELA LN. 330B LEMING LN. 208A	168D, 508D MORRIS DR. 349B MORRIS RD. 530D MORRIS HILL RD. 531A MORRISON ST. 324B	PINELAWN 308C PINELAWN DR. 208D PINELLAS LN, 327A PINE MANOR DR. 249D	SHADOW LN, 189A SHADOW BROOK LN, 269C SHADOW LAWN DR, 326D SHADOW RIDGE LN, 225C SHADOW OOD DR, 189A	THOMAS RD. 367A THOMAS RD. N. 367A THOMAS BT. 168A. 526B, 329C, 183A	WENTWORTH AV. 32%C WERNER ST. 246D WERLEY DR. 208B WESSEX LN. 311B	"8" "8" ST. 90D BACK VALLEY RD. 31D, 71C-130A	CRESTVIEW DR.N. 207C CRESTWOOD HARBOR RD. 132C CROMWELL RD. 288D	HARBOR HGTS, RD. 1908 HARDIN RD. 1338-134C HARMONY LN. 166C	LOVELL RD. 150A-169BD LOWER MILL RD. 208C LULLWATER RD. 265B LUPTON DR. 244D
UTCHCOCK RD. 340B UX50N AV. 427C UX50N PIKE 228B-247A-266C	LENORA RD. 318D LENOX CIR. 385C LEOTA DR. 349A LERCH 317D	MORRISON SPRINGS RD. 2458 MORTON CIR. 246D	PINE MARR CT. 207C PINE MARR DR. 207C PINE NEEDLES TR. 131A PINE RIDGE RD. 285B	SHADY CIR, 224B, 266C SHADY CIR, 224B, 266C SHADY CIR, N. 266C SHADY CIR, S. 266C SHADY DR, 327B	THOMPSON RD. 364D THOMPSON ST. 286A THORNE HILL LN. 227B THORNEON AV. 307D	WEST 305D WEST AV. 325B WEST ST. 346B,390B	BAILY AV, 306B Bainum Dr. 313B Baker 74C Bakewall Mount	CROSS TIMBERS CIR. 189A GUB TR. 208D CUMMINGS HWY. 303D	HARPER RD, 148C HARRIS 273C HARRIS ST. 169A HARRISON LN. 169A	LYNNETTE DR. 311A LYONS LN. 190B LYSTRA RD. 251A
11XSON RD. 286A 11XSON CANIP RD. 166D 10XSON MARINE RD.229C	LERCH 327D LERCH ST. 307D LERCY LN. 331A LESLIE AV. 328C LESLIE LN. 308A	MOSELEY CIR. 507C MOSES RD, 188D-208A MOSS AV, 303D-304C	PINE RIDGE TER. 2018 PINE TOP CT. 329C PINEVILLE RD. 245A PINEWAY LN. 347C	SHADY LN. 307A, 349C, 365C, 370D SHADY BRANCH DR.226B	THORNWOOD DR. 1880 THRASHER GIR, 191A THRASHER PIKE 166C-2098	WEST BROW TER, SOTC WESTCHESTER CIR.250A WESTEND AV. 303D WESTER ST., 267D	BAREWALL MOUNT RD, 49D BANKERD, 311C-331A BANKERD, 212BD BARBEERD, 170C	CUMMINGS RD. 303C-3258	HARRISON PIKE 249B HARRISON RD. 268B HARRISON BAY RD. 211AD	MAGIC MOUNTAIN DR. 331B
	LESLIE LN. 500A LESLIE DELL 509D	MOSS RD, 268D MOSS ST, 287D, 307B	PINEWAY 191C	SHADY CREST DR. 2268 Shady Fork RD, 310D	THRASHER TR. 192A	WESTERIA DR. 229C WESTGATE BD 20ED	BARBEE RD. 170C BARKER RD. 187A	DAISY AV. 149D	HARRISON HOTS. DR.	MAHAN GAP RD. 213A

·

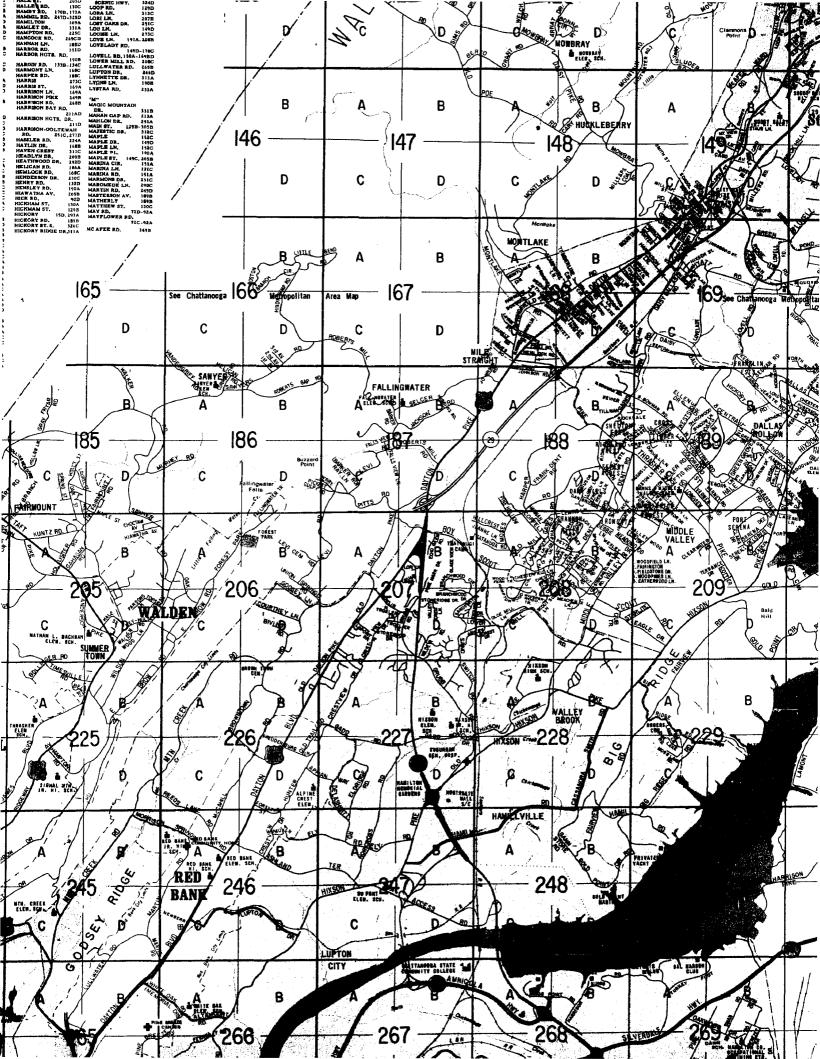


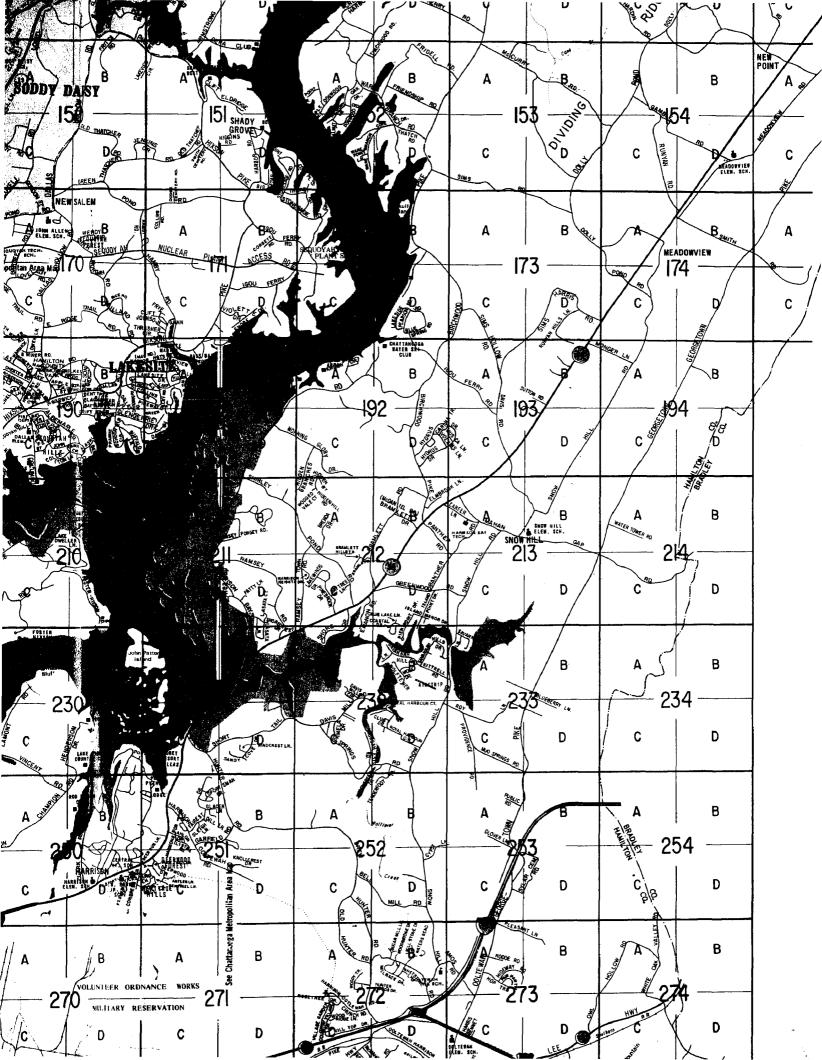
•



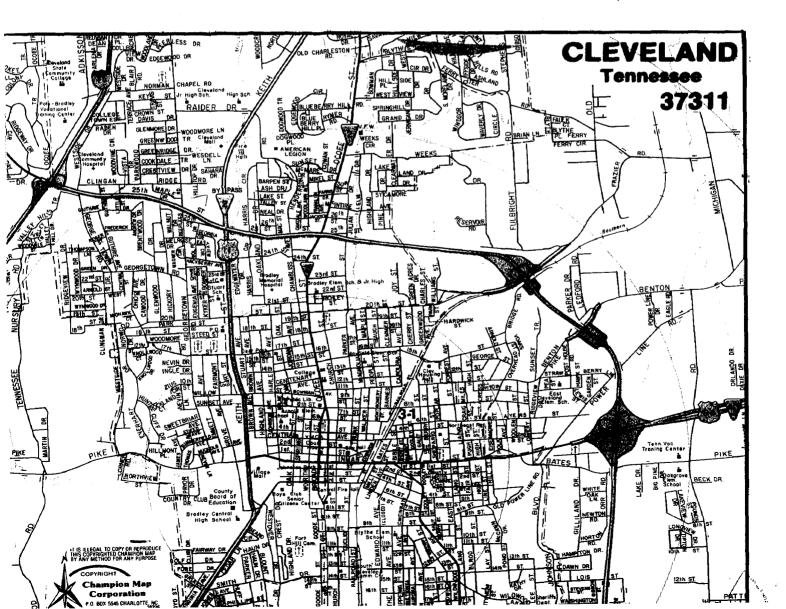
HILLSBORD RD. 347A HILLSDALE CIR. 250A HILLSDE DR. 307BD HILLSVIEW DR. 265A HILLTOP CIR. 364A	3248-325C-346A, 383A LEE CIR, 367A LEE HWY, 308D LEE PKWY, DR, 290C LEE ST, 327D	MORGAN AV. 3678 MORGAN LN. 2268 MORGAN LN. 2268 MORGAN LN. N. 206D MORGAN RD. 349A MORIN RD. 3308	PINE HILL AD. 347C PINE HILL AD. 347C PINEHURST CIR. 383A PINEHURST LN.	SEVIER ST. LOSS SEWARE DR. 328C SEWAR ST. 246C SEYMORE AV. 345A SHACKLEFORD RIDGE	THELMETA AV. 335A VELLENGTON DA. 471A AMERICAND TER. 2448 CREET 134A HAMMIL BO. 347D-325D LORI LA, 2 TREED AV. 165D VELLENGTON LA, 221C ARELAY D. 196D CREET TD. 31D HAMILTON 167A LORT OAKB DR. 2 TREED AV. 254D VELLENGTON LIN, 255D AV. ARELEY D. R. CREET BD., 31D HAMILTON 167A LORT OAKB DR. 2 THOMAS 244A V. 315C VELNGTE, 196D ASILEY TOREST DR. CREET BD., 31D HAMILTON 157 JUL N., 1 THOMAS AV. 31AC VELNGTE, 196D ASILEY TOREST BD., 32AD HAMILTON BD. 22AC LOUBE LA, 2 THOMAS AV. 31AC VELNGTE, 102A AMILNIGER RD. 34 CREET BD. 5, 31D HAMFOOR BD. 22AC LOUBE LA, 2 THOMAS AND, 34C VELNGTE, 102A AMILNIGER RD. 34 CREET BD. 5, 31D HAMFOOR BD. 22AC LOUBE LA, 2
HILL TOP DR. 349C, 385C HILL TOP DR. 220D HILL TOP ST. 327B HILL WOOD RD. 287D HILL TON DR. 287D HIR AW AV. 245D	LEE & CORDON RD. 363D LEEMONT DR. 329B LEINBACH RD. 346B LELA LN. 330B LEMING LN. 208A	MORNINGSIDE DR. 168D, 366D MORRIS DR. 349B MORRIS RD. 330D MORRIS HILL RD. 331A	PINELAKE DR. 250D PINELAWN 308C PINELAWN DR. 208D PINELLAS LN. 327A PINE MANOR DR. 289D	RD, 204C SHADOW LN, 169A SHADOW BROCK LN, 209C SHADOW LAWN DR, 326D SHADOW RIDGE LN, 225C	THOMAS LN 2370-1378 VENNY TR. 344 AVTES LN. 1940 CRESTVIEV DR. 1448 HANGAH LA. 1960LOVELADY RD. THOMAS LN 2370, 573 WENTWORTH AN 336C THOMAS SD.N. 357A VERNES ST. 3440 "55" ST. 500 CRESTVEOD HANGOT HANGON RD. 151D LOVELADI HD. THOMAS SD.N. 157A VERNES ST. 3440 "55" ST. 500 CRESTVEOD HANGOT HANGON RD. 1510 LOVE MILL AD. 141 THOMAS SD.N. 157A VERNES ST. 3460 "55" ST. 500 CRESTVEOD HANGON RD. 1520 LOVE MILL AD. 141 THOMAS SD.N. 157A VERNES ST. 3460 "55" ST. 500 CRESTVEOD HANGON RD. 1520 LOVE MILL AD. 141 THOMAS SD.N. 164A. VERNES ST. 3460 "55" ST. 500 CRESTVEOD HANGON RD. 1520 LOVE MILL AD. 141 THOMAS SD.N. 164A. 157A VERNES ST. 3460 "55" ST. 500 CRESTVEOD HANGON RD. 1520 LOVE MILL AD. 141 THOMAS ST. 164A. 157A VERNES ST. 3460 TRACK VALLEY ROLD. 150 LOVE
HITCHCOCK RD, 1808 HIXBON AV, 227C HIXBON PIKE 2228-247A-266C HIXBON RD, 286A	LENORA RD. 328D LENOX CIR, 385C LEOTA DR, 349A LERCH 327D LERCH ST. 307D	MORRISON ST. 324B MORRISON 9PRINOS RD. 245B MORTON CIR. 246D MORTON DR, 246D MOSELEY CIR. 307G	PINE MARR DR. 207C PINE NEEDLES TR. 331A PINE RIDGE RD. 285B PINE RIDGE TER. 265B	SHADOWOOD DR. 189A SHADY CIR. 224B, 266C SHADY CIR. N. 266C SHADY CIR. S. 266C SHADY CIR. S. 266C SHADY DR. 327B SHADY LN.	THONHEGON RD. 34-D WEST AV. 3055 BALLY AV. 3058 CROSS THARERS CH. HARPER RD. 444C LYNNETTE DD. THONHEGON RD. 34-D WEST AV. 3558 BALLY AV. 3558 CH. 1840 HARPER RD. 144C LYNNETTE DD. THONNER RULL DN. 2573 WEST AT. 3458.3508 BACKEN THONNER RULL DN. 2578 WEST AT. 3578 WEST AT. 3578 WEST AT. 3578 WEST AT. 3578 WEST AT. 35
HIXBON CANIP RD. 146D HIXBON MARINE RD.229C HOBBLEBUSH LN. 205C HOCTAW AV. 205R HOCCTAW AV. 205R HOCCAN RD. 344B-366A HOLDER RD. 2508	LEROY LN. 331A LESLIE AV. 328C LESLIE LN. 308A LESLIE DELL 309D LÉVI RD. 187C-2068	MOSES RD. 188D-208A MOSS AV. 303D-304C MOSS RD. 248D MOSS ST. 287D, 307B MOSS ST. 287D, 307B	PINEWAY 191C PINEWAY 191C PINEWOOD AV, 307A	JOTA, 349G, 365C, 370D SHADY BRANCH DR. 226B SHADY CREST DR. 226B SHADY FORK RD, 330D SHADY HOLLOW 250A	THARBER CIR. 191A WESTENDAY, 193D BANKER BD, 11(C-33)A 500-115 KARBIGN BD. 285B MAGIG MOUTAIN THARBER THE 191A WESTER BT. 187B BANKER BD, 137C "D" "197D HARBIGN BD. 211AD DLA THARBER TR. 191A WESTER BT. 250D BARKER BD, 137C "D" "197D HARBIGN HOTS DR. MARLON BD, 2 THARBER THE 191A WESTER BARKER BD, 137C BARKER BD, 137C "D" "197D HARBIGN HOTS DR. MARLON BD, 2 THARBER THE BARKER BD, 137C BARKER BD, 137C BARKER BD, 137C "D" "197D HARBIGN HOTS DR. MARLON BD, 2 THARBER THE BARKER BD, 137C BARKER BD, 137C BARKER BD, 137C "D"
HOLIDAY DR. 3280 HOLIDAY I.N. 2268 HOLIDAY HILLS CIR. 2690 HOLIDAY HILLS DR.2690	LEVI CEMETERY RD. 206B LEWIS ST. 307C, 385C LEWIS MINE RD. 205C LEXINGTON RD. 286A LIBERTY 286A	MOSSWOOD LN. JJIB MOTHER GOOSE TR. J44B MOTHER GOOSE VILLAGE J44B MOUNTAIN DR. J84A.	PINEWOOD DR. 290D, 347C PINEWOOD LN. 368A, 307A PINEWOOD TER. 307A	SHADY OAK DR. 291C SHADY WY, LN. 250A SHADY WOOD LN. 109C SHAKER LN. 141R MIALLOWFORD &D. 208D-310A	THRUGHUGO B. 2400 WESTINGE BD. 333, BARKER RAT LN. 197C DALSY FIKE RD. 1820 HARRIGN-OOLTEWAH MAJEFITC DR. THRUGHUGO DR. 2400 WESTING 24, JUNE 146, JARAKER STORE ROLING DALST BLUE DLN. 240C RD. 351G, 2110 MAPLE DR. THRUGHUGAIND 3400 WESTING 24, JUNE 146, JARAKER STORE ROLING DALDA BLUE DALLAS FL. 1903 HASSLER RD. 2240 MAJEL DR. THUNDERING DA 2400 WESTING PR. 1849 DALLAS RD. 2450 DALLAS RD. 2450 MALLAS RD. 2451 MAJEL DR. THUNDERING DALDA BLUE DALDA
HOLLAND DR. 3298 HOLLAND JOHNSON RD. 168C HOLLISTER 2050 HOLLOW LN. 1850	LIDERTY BELL LN. 229C LIGHTFOOT RD. 268C LIGHTFOOT MILL RD. 287B, 288AB LIGHTHOUSE DR. 229A	MOUNTAIN ST, 371C MOUNTAIN TER 144A MOUNTAIN TR, 227C MOUNTAIN ASH DR, 189A MOUNTAIN BAY DR, 219D	PINOAK DR. 308A PINOAK TER. 309 PIONEER DR. 304A PIONEER DR. 304A PIOPERS PATH 244B PIPPIN ST. 244C PIROLA ST. 325A	SHALLOW MARKIN, 229B SHALLOWMEADE LN, 311A SHAMBAUCH ST, 346C SHAMROCK CIR, 347C	THEFRANE LAN. 213C WESTVIEW AV. 107D BAUXITE RD. 313D TALLAS LAKE RD. 196A CHEATHWOOD DR. 232D MARDHA CIX. TIKINDA. 244C WESTVIEW DR. 189A, BAY HILL DR. 196C DALLAS LAKE RD. 196A DELICAN RD. 186A MARDHA CIX. TILLMAN 1845 WESTVIEW DR. 189A, BAY HILL DR. 196C DALLAS PORT RD. 191C MEMICOK RD. 186A MARDHA CIX. TIMBERLAKE DR. 227A WESTVIEW RD. 54A, 235D BAYLEW RD. 191A DANUBE DR. 311B MEMRY RD. 213C MARNONE DR. 213C
HOLLOW RD, 208A. 265D HOLLY DR, 346D HOLLY ST, 185C HOLLY ST, 266D-306B HOLLY ST, 5, 306D HOLLY CREST DR, 311A	LIGHT TOWER CIR, 229A LILAC AV. 303D LILAC LN, 308A LILLIAN DR. 346D LILLIAN LN, 287D	MOUNTAINBROOK CIR, 225A MOUNTAINBROOK LN. 225A MOUNTAIN COURT DR, 244A	PISCAH AV. 328A PITTS DIKE 187C PLANTATION DR. 28%P PLAXCO DR. 330C PLAZA 247A	SHAMROCK DR. 268C SHAMROCK LN. 208A SHAMRON DR. 208A SHANNON ST. 307B SHANDY LAKE DR. 304A SHAROY CIR. 266C, 347D	THABERLANDE DR. 1320 WESTWOOD AV. 266C BEENE 3T. 156A DAUGHERTYLM. 31C HAWATHAAV. 2035 RAAFEERON AV. THABERLANDE 137A WESTWOOD CT. 266C BELLAV. 224 DAVE BALLAD. 173D.131C HAWATHAAV. 2035 RAAFEERON AV. THABERLANDE 217A WESTWOOD DR. 235C BELLAV. 144D DAVES MILL CH. 31A HICKRAN ST. 13A MATTHEW ST. THABERLE DR. 250C WESTWOOD DR. 235C BELLAV. 247D BELLAV. 250C MILL CH. 31A HICKRAN ST. 13A MATTHEW ST. THABERLE DR. 250C WESTWOOD DR. 247D BELLAV. 247D BELLAV. 250C MILL CH. 31A HICKRAN ST. 13A MATTHEW ST.
HOLLY HILL RD. 191A HOLLY HILLS DR. 111A HOLLY HILLS LN. 311A HOLLYWOOD CIR. 307D HOLLYWOOD DR. 346D-348A	LIME ST, 350B LIME KILN RD, 350D LINCOLN LN, 286C LINCOLN ST, 287C, 324D LINDA LN, 347D, 369A LINDBERGH ST, 306C	MOUNTAIN COVE RD. 2248 MOUNTAIN CREEK RD. 226A-245C MOUNTAIN DALE LN.	PLAZA CIR. 304A PLAZA HILLS LN. 247A PLEASANT ST. 328C PLUM ST. 190A PLUMWOOD RD. 287D PLYMOUTH DR. 267D	SHARONDALE DR, 327B SHARP AV. 386D SHASHA LN. 230C SHAUFF PL, 325C SHAW AV. 309A	THAOPHY ELL CHE, 1904. STALLAND, C. BELL MILL RD, 233C DAYTON PREASAND MICKOAT RD, 1890. TAC. Thread Bell Che, 1940. Wherland Dt. 195C Bellvorr AV. 2310 DEBIE LR. 2018 MICKOAT RD, 2018 JAC MCATER D. 1 Thread Bell Che, 2018 MICHOAT RIDGE DAJIA. MCATER D. 1 Thread Bell Che, 2018 MICHOAT RIDGE DAJIA. MCATER D. 1 Thread Bell Che, 2018 MICHOAT RIDGE DAJIA. MCATER D. 1 Thread Bell Che, 2018 MICHOAT RIDGE DAJIA. MCATER D. 1 Thread Bell Che, 2018 MICHOAT RIDGE DAJIA. MCATER D. 1 THREAD BELL CHE, 2018 MICHOAT RIDGE DAJIA. MCATER D. 1 THREAD BELL CHE, 2018 MICHOAT RIDGE DAJIA. MCATER D. 1 THREAD BELL CHE, 2018 MICHOAT RIDGE DAJIA. MCATER D. 1 THREAD BELL CHE, 2018 MICHOAT RIDGE DAJIA. MCATER D. 1 THREAD BELL CHE, 2018 MICHOAT RIDGE DAJIA. MCATER D. 1 THREAD BELL CHE, 2018 MICHOAT RIDGE DAJIA. MCATER D. 1 THREAD BELL CHE, 2018 MICHOAT RIDGE DAJIA. MCATER D. 1 THREAD BELL CHE, 2018 MICHOAT RIDGE DAJIA. MCATER D. 1 THREAD BELL CHE, 2018 MICHOAT RIDGE DAJIA. MCATER D. 1 THREAD BELL CHE, 2018 MICHOAT RIDGE DAJIA. MCATER D. 1 THREAD BELL CHE, 2018 MICHOAT RIDGE DAJIA. MCATER D. 1 THREAD BELL CHE, 2018 MICHOAT RIDGE DAJIA. MCATER D. 1 THREAD BELL CHE, 2018 MICHOAT RIDGE DAJIA. MCATER D. 1 THREAD BELL CHE, 2018 MICHOAT RIDGE DAJIA. MCATER D. 1 THREAD BELL CHE, 2018 MICHOAT RIDGE DAJIA. MCATER D. 1 THREAD BELL CHE, 2018 MICHOAT RIDGE DAJIA. MCATER D. 1 THREAD BELL CHE, 2018 MICHOAT RIDGE DAJIA. MCATER D. 1 THREAD BELL CHE, 2018 MICHOAT RIDGE DAJIA. MCATER D. 1 THREAD BELL CHE, 2018 MICHOAT RIDGE DAJIA. MCATER D. 1 THREAD BELL CHE, 2018 MICHOAT RIDGE DAJIA. MCATER D. 1 THREAD BELL CHE, 2018 MICHOAT RIDGE DAJIA. MCATER D. 1 THREAD BELL CHE, 2018 MICHOAT RIDGE DAJIA. MCATER D. 1 THREAD BELL CHE, 2018 MICHOAT RIDGE DAJIA. MCATER D. 1 THREAD BELL CHE, 2018 MICHOAT RIDGE DAJIA. MCATER D. 1 THREAD BELL CHE, 2018 MICHOAT RIDGE DAJIA. MCATER D. 1 THREAD BELL CHE, 2018 MICHOAT RIDGE DAJIA. MCATER D. 1 THREAD BELL CHE, 2018 MICHOAT RIDGE DAJIA. MCATER D. 1 THREAD BELL CHE, 2 THREAD BELL CHE, 2 THREAD BELL CHE, 2 THREAD BELL CHE, 2 THREAD BE
HOLLYWOOD LN. 205A HOLMES RD. 309B HOLTZCLAW AV. 306G HOLTZCLAW AV. N. 306B HOME DR. 305D	LINDCREST CIR, 246C LINDEN ST. 346B LINDEN WY, 324A LINDEN HALL 246D LINDEN 4AV. 310C	MOUNTAIN RIDGE 245D MOUNTAIN SHADOWS DR, 311D MOUNTAIN VIEW CT. 301C	PLYMOUTH LN. BIGC POINDEXTER RD. 327A POINT PARK RD. 324B POINT PLEASANT 229A POINT SOUTH LN. 331A	SHAWNEE CIR. 308C SHAWNEE TR. 308C SHAWHAN RD. 308A SHAWHAN TER. 308A SHAWTEE LN, 230C SHEARER 164D	TOMBRAN V. 249C HUDERADG PIRES X. BEBN ANTHE RD. 3125 DEFRIES RD. 95A TOMBRAN AV. 327B DR. 2248 DEBN ANTHE RD. 137C DELLORA AVENUE TOWTOR. 347A WHISPERWOOT R. 200C DERWICKLAN, 312C DELLORA 207D TOPSIDE LN. 207D WHITAKER AV. 144C DE28 MOORE RD. 114A DENT RD. 185B-207B
HONEYSUCKLE DR. 328A HONEYSUCKLE TR. 368A	LINDSAY ST. 285D LINDY LN. 188D LINE ST. 307B LINER LN, 309C LINER ST. 346A LINER ST. N. 346A	MOUNTAIN-VIEW DR. 267D MOUNTAIN VIEW RD. 246A, 330D MOUNTAINWOOD DR. 227C	POLARA DR. 148A POLARIS DR. 217A POLK AV. 325BD POLK CR. 367A POLK LN. 167A POLK LN. 287C-106AC	SHEARER DR. 346C SHELBORNE DR. 268D SHELBY CIR. 206D, 327C SHELBY ST 567A SHELLY LN. 345D SHELLY N. 265D	TOWER ND. 220°C WHITE BIT. 1565 JOTA BIG CEDAR RD. 17°C DEFOT 87. 130A TOWER WAY. DE 2475 WHITE RAT. 1565 JOTA BIG CEDAR RD. 151 DETOUR RD. 71A TOWER WAY. 2276 WHITE RAL RD. 238A BIG CARE LN. 229C DEXTER LN. 312A TRAFACCAR LN. 357A WHITE RAL RD. 243A BIG CARE LN. 229C DEXTER RD. 313A TRAFACCAR LN. 357A WHITE RAL RD. 243A BIG CARE LN. 229C DETTE RD. 313A TRAFACCAR UNITE WHITE RAL RD. 243A BIG CARE LN. 229C DETTE RD. 313A TRAFACCAR UNITE WHITE RAL RD. 243A BIG CARE LN. 229C DETTE RD. 313A TRAFACCAR UNITE WHITE RAL RD. 243A BIG CARE LN. 229C DETTE RD. 313A
HOOD CIR. 366B HOOD RD. 344A-367B HOOKER DR. 324C HOOKER RD. 325BD HOOKER ST. 324B	LINK RD. 245C LINTON AV. 266D LISA DR. 266D LISA GATE LN. 309D LISA GATE LN. 309D	MOUNTAINWOOD LN. 227C MOUNT BELVOIR DR. 327A MOUNT REQUERO LN.	POLO FIELD RD. 264A POLYMER W. 309A POLYMER DR. 259C POLYMER EAST DR249C PONTIAC DR. 327D	SHELTON ST. 5. 1888 SHEPHERD RD. 289C SHEPHERD RD. E. 309A SHEPHERD VIEW DR. 290C	TRALLER PARK DR. WHITE SAME AND AND SAME SILL JONES BD. 333B DODDS 5T. 3360-326D 2 1980 WHITE SAME AND AND SAME SILL JONES BD. 333B DODDS 5T. 3360-326D DODDS CEMETERY RD. TRALS FOOD DR. 2488 WHITEND AT. 340B EILL RED RD. 241D DODSON AV. 197A TRALS FOOD DR. 2440 WHITEND AT. 340B EILL RED RD. 241D DODSON AV. 197A TRALS FOOD DR. 2440 WHITEND AT. 340B EILL RED RD. 241D DODSON AV. 197A TRALS FOOD DR. 2440 WHITEND AT. 340B EILL RED RD. 241D DODSON AV. 197A DDDSON AV. 197A
HOPE LN, 728C HORN DR, 189D HOUSELY RD, 168C HOUSER ST, 285B HOUSTON ST, 285D	LITTLE ST, 366B LITTLE RIDGE RD. 229C LIVE OAK LN. 30BA LIVINIA LN. 227C LLOYD LN. 224D LLOYD ST. 287B	2258 MOUNT VERNON AV. 266C MOUNT VIEW CIR. 364D MOUNT VIEW DR. 304A MYRTLE AV. 363D, 327D	POOLE 346D POPE DR, 287D POPLAR 169A, 226B-244B PORTER DR, PORTER DR, 269B PORTER DR, 250D PORTER DR, 250D	SHEPPARD AV. 307A SHERIDA LN. 250C SHERIDAN AV.266D,307C SHERIDAN CT. 286D SHERIDAN CT. 286D SHERIDAN ST. 287A	IRECTION DR. 24/2 WHITTEMOREST. 3700 ADVINS ON RD. 2400 DOGWOOD TR. 1100 TRENTO RL 259-254A WHITTEMOREST. 3700 ADVINS ON RD. 2400 DOGWOOD TR. 1100 TRENTO RL 259-254A WICKLEY 2500 BLACK WALKLY 70A DOLLY FOND RD. 244A, 239-254A WICKLEY 2500 BLACK WALKLY 71A DOLLY FOND RD. TREWNOT TS. 2550 WICKLEY 2500 BLACK WALKLY 71A DOLLY FOND RD.
HOWARD AV. 107D HOWARD CIR, 307D, 367A HOWARD DR. 367A HOWARD ADAIR RD, 249B HOWARD TAFT HWY. 387C	LOCKHART LN. 328C LOCKINGTON LN, 269C LOCKLOOSA DR. 347D LOCKSLEY CIR, 268D LOCKSLEY LN, 268D	MYRTLE ST. 306A-327A MULBERRY LN. 366C MULBERRY ST. 306D MULLIS ST. 347C MUNDY LN. 385D	PORTLAND ST. 287C PORT-VIEW CIR. 308D PORTVIEW PL. 307A POST AV. 325C POTTS RD. 289B PPOOLE AV. 245D	SHERRY CR. 246B SHERRY DR. 389A SHERRY DR. 345B SHERRY DR. N. 345B SHERRY DR. W. 345B SHERRY DR. W. 345B	TAINITY 247C WILESCORE ST. 366B BLANKENSHIP 148B TAINITAN D. 3100 WILESCORED'S ANALYSIN, 088B TOXISER TER, 207C WILCOX DIA 360.36A BLANKENSHIP 148B TAUAN DR. 207C WILCOX DIA 360.36A BLANKENSHIP 148B TAUAN DR. 207C WILCOX YODS K. 207C WILCOX DIA 3700 DIA 3
HOWELL 308C HOWELL AV, N. 308C HOWELL AV, S. 328A HOWELL RD, 308A HOWELL RD, 308A HOWELL RD, 2058	LOCKWOOD AV. 287B LOCKWOOD CIR, 246D LOCKWOOD DR. 246D LOCKWOOD DR. 247B LOCUST LN. 227B LOFTIS RD. 189C, 268C LOGAN AV. 346A	MUNRO RD. 2460 MURPHY RD. 269D, 185D MURRAY HILLS DR. 268BD MURRELL 225A MUSRET TR. 368A	PRADER RD. 328C-348A PRAIRIE CIR, N. 190A PRAIRIE CIR, S. 190A PRATER RD. 328C PREMIUM DR. 246D PRESTON AV. 307A	SHERWOOD 307C SHERWOOD DR. 307C, 328C SHERGLE RD. 324B SHIRLEY DR. 344D	TSATANUGA RD. 200A WILDER AV. 981A BLYTNES FERRY RD. TUA ACCESS RD. WILDER RD. 2440. 347C TIC-95D TUBS RD. 350C 247D WILDER RD. 267D, 363D TUBS RD. 363D WILDER RT. 1 467BC TUCKER RT. 245B WILDER V. 245A
HUDSON ST. 347A HUFF PL. 306C HUFFAKER ST. 325B HUGHES AV. 325B HULSEY ST. 245A	LOGAN RD. 384A LOGGER LN. 188B LOLITA 309D LOLLA RD. 269D LOMENICK DR. 346D	MYRA AV. 327A "N" NADICK LN. 189C NAKWISA DR. 309D NAKE RD. 168D	PRESTON CIR. 310A PRESTON ST. 246D PRESSWOOD DR. 248B PRICE CIR. 349D PRICE ST. 325C	SHIRL-JOLN, 327C SHOAL LN, 225C SHOAL BOARK RD, 245A SHOAL CREEK RD, 2443 SHOALS LN, 230C SHOLALS LN, 237A	TULIP AV. 194C WILDWOOD 227C TULIP AV. 194C WILDWOOD 227C TUNNEL 244D WILDWOOD 7. 244A 244C TUNNEL 194D WILDWOOD 7. 347B TUNNEL 194D WILDWOOD 7. 347B
	LOMENICK RD, 327B LONE HILL RD, 250A LONG 350D LONG ST, 383A LONG HOLLOW RD, 385B LONG STREET RD, 365B	NANCY DR. 384A NANCY LN, 349C Nandena Dr. 288C Napier Dr. 310A Narragansette AV,	PRIGMORE RD, 327D-347B PRIMROSE CT. 224B PRIMROSE LN-330D, 368A PRIMROSE WY, 224D PRINCE 327C	SHOLAR CT. 286D SHORE DR. 191A SHORE MANOR LN. 250A SHORE VIEW LN. 246B SHORE WOOD DR. 269C	TURKEVFOOT RD. WILKESATAT 1000 TURKEVFOOT RD. 1200-249A WILKESATATA 2440 TURKEVFOOT RD. 2400-249A WILKESATATATATATATATATATATATATATATATATATATAT
HUNTER TR. 226D HUNTERSVIEW RD. 226D HUNTINGTON CIR. 209A	LONGVIEW AV. 325A LONGVIEW DR. 228C, 346D LONGVIEW RD. 309B LONGVIEW ST. 189C LONGVIEW ST. 189C	246B NASON AV, 205D NASON DR, 347A NATCHEZ RD, 266C NATCHEZ RD, N, 266C NATCHEZ RD, N, 306B	PRINCESS TR. 344B	SHORT 346A-325C SHORT AV. 225B SHORT 6T. 268D, 326C, 346A, 370D 326C, 346A, 370D SHORT CREEK DR. 224D SHORT CREEK DR. 224D	TY-HE R. 296A WILLIAMS 100, 100C TYPER R. 296A WILLIAMS IN 346A TYPER R.D. 296A WILLIAMS IN 346A TYPER R.D. 296A WILLIAMS IN 346A
HUNTINGTON HEIGHTS DR. 191A	LONGWOOD ST. 383B LONSDALE DR. 307D LOOKAWAY TR. 268C LOOKOUT ST. 285D LOOKOUT HIGH ST. 304A	NAUTICAL CIR, 249D NAUTICAL WY, 269D NAVAJO AV, 307D NAVAJO DR, 307C NAWAKA 347B	PROVENCE RD. 309C PROVENCE ST. 307C PROVIDENCE 266C PUCKNER PL. 366B PUENTA ROCO 225B	SHORT TAIL SPRINGS RD. 231C SHOT HOLLOW RD. 240B SHUGART ST. 244A SHUMACK ST. 289C SHUREY ST. 391A	-H UMBARGER LN. 2014 WILLING XIN. 221C UMBARGER LN. 2014 WILLING XIN. 221C UNION AV. 3040, 311D WILLING XIN. 324C UNION AV. 3040, 311D WILLING XIN. 325C UNION AV. 3040, 311D WILLING XIN. 325C 3040 WILLING XIN. 325C 3040
330D HURST ST. 326D HURSTWOOD DR 246C	LOOKOUT LAKE RDJ04A LOOKOUT MOUNTAIN BLVD. J24B LOOKOUT MOUNTAIN PIKE S04D LOOKOUT MOUNTAIN	NEAL DR. 347C NEALS DR, 165C NEAS RD, 308A NEELEY RD, 211C NEIGHBORHOOD RD, 330C		SIDE DR. E. 326B SIDE DR. N. 309D SIDE DR. W. 326D SIDNEY ST. 305C SIENER LN. 287D	UNION SPIRATOR BLOGGE WILLOW AND BLOGGE AND
HYATT RD. 169B	SCENIC HWY. 344A LORI LN. 207A LOST OAKS DR. 291C LOTTIE LN. 320G LOUISE AV. 327B LOUISE DR. 249D	NELLUE 287D NELSON RD, 190B-309C NEW ST. 324C NEW AIRPORT RD, 288D NEWBERRY ST. E, 246C NEWBERRY ST. W, 246C	QUEENAIRE LN. 248D QUEEN ANN LN. 248D QUEEN MARY LN. 248D OUEEN MARY LN. 248D	SIERRA QUEBRADA 225B SIGNAL DR. 346D SIGNAL RD. 245A SIGNAL HILLS DR. 265A SIGNAL HILLS DR. 265A SIGNAL MOUNTAIN BLVD. 246ABD	
IDLEWILD DR. 307C IGOU GAP RD. 3098-310D-311C INDEPENDENCE LNJ09D INDIAN 127A	LOUISE ST. 265D LOUISIANA AV. 244A LOVE LN. 191A, 208BD LOVELADY RD. 169C-170C	NEWBY ST. 3058 NEWCASTLE LN. 291C NEWELL AV. 286D NEW HIXSON PIKE 227D NEW JERSEY AV. 2878	QUEENS RD. 268B QUNTIS LOOP 266D "R" RACKHAM RD. 226D	SIGNAL POINT RD, 244A SIGNAL POINT TR, 244A SIGNAL VIEW DR, 265C SIGNAL VIEW ST, 265B SILVER BOW LN, 224B	VALENIAN DIE VALD VALENIAN DIE VALD VALENIAN DIE VALD VALENIAN L. SACHBAL 1990
INDIAN SPRINGS RD. 349D INDIAN SPRINGS RD.	LOVELL AV.N. 308C LOVELL AV.S. 328A LOVELL RD. 169D LOVELLA DR. 349A LOVINGTON LN. 288A LOWELL ST. 245D	NEW KELLY FERRY RD. 303D NEWMAN AV. 347B NEWMAN DR. 366C NEWPORTDR. 327B NEW SCRUGOS RD. 349C	RADMOOR DR. 329B RADMOOR LN. 329B RAE TR. 284C	SILVERDALE HWY. 268C-269A SILVERDALE RD, 290D 250D SILVER FOX LN. 229C SIMONTON DR. 38JA SIMPSON AV. 245D	SUMMER TOWN
INGLENOOK DR. 307D INLET HARBOR LN. 269A INLET VIEW LN. 268B INMAN ST. 371C INNWOOD LN. 268D	LOWER BROW RD, 244D LOWER MILL RD, 208C LULA LAKE RD, 344A-364A LULLWATER RD, 265A LUNA LN, 308A	NEWTON ST. 287C NEW YORK AV. 287B NICKA7ACK RD. 384A NICKA7ACK RD. N. 384D NICKA7ACK RD. S. 384C NICKLIN RD. 329A	RAGNAR DR. 227A RAILROAD 5T, 391A RAINBOW CIR. 266C RAINBOW DR.	Sims DR. 245D-265B BIMS RD. 267D SENTINEL LN. 251C SIOUX TR. 346D SKILLERN DR. 228C SKYLARK TR. 266B	
INTERMONT CIR. 246D INTERMONT DR. 346D INTERMONT RD. 246D INVERNESS DR. 225C IRA HALL RD. 210C	LUNDY LN, 327D LUPTON RD, 246CD-247C LUWANA DR, 345B LYERLY ST, 306D, 324B LYLE 225A	NILE CIR. 345B NILINE RD. 225C NIMITZ ST. 268C NITUNA AV. 347B NOAH RD. 269D	RAMBLEWOOD DR. 250B RAMONA ST. 265D-268C RAMSEY 211C RAMSEY ST. 307A	SKYLINE DR. 225A, 265D, 309D SKYLINE PARK DR. 225A SKY VALLEY DR. 246B SKY VIEW CIR. 269C	B COM
IRONGATE DR. 2088 IRVIN RD. 269B IRVING ST. 324D ISBILL RD. 303D-304A ISLAND AV. 286A	LYLE CIR. 227A LYLE DR. 227A LYLE RD. 225A LYNCHBURG 325C LYNCREST DR. 3076 LYNCREST TER. 250A	NOAH ST. 287AB NOAH REID RD. 289B NOLIN LN. 308D NORCROSS RD. 247A NORMAL AV. 286A NORMAL AV. 286A	RANDALL COURT 189A RANDALL GLEN ST. 227AC RANDOLPH 306D	SKYVIEW ST. 264C SLATER RD. 328D SLAYTON 244A. SLAYTON S. 244A SLAYTON S. 244A SLAYTON S. 325C SLAYTON ST. 306A	223 SIGNAL MTN.
1VORY AV. 205D IVY ST, 306B - 307A, 347A, 366A	LYNDA CIR. 265A, 349D LYNDA DR. 265A LYNDON AV. N. 265B LYNDON AV. W. 265B LYNETTE CT. 311A LYNKURST DR. 286A	NORTH 328C NORTH AV. 276B, 348C, 364D NORTH DR. 307B NORTH ST. 287D, 371C	RANDOLPH CIR. 260C RANGER LN. 269D RANKIN ST. 309A RATHBURN CIR. 340C RAULSTON AV. 306B	SLEEPY HOLLOW RD, 246D SLEISH LN. 251A BLIGER CIR. 246A SLITTWOOD LN. 331A SMALL ST. 328D	
JACKSON DR. 250B JACKSON RD. 1878 JACKSON WY. 367B JACOBS RD. 366A JACODS RD. 190B	LYNN LN. 345D LYNN ST. 345D LYNNBROOK AV. 365D LYNNBROOK CIR. 227A LYNNBROOK CIR. 227A LYNN GROVE 347A	NORTH BRIER CIR. 288A NORTH BRIER LIN. 288A NORTH BROOK DR. 169C NORTH CLIFT 244B NORTH CLIFT 244B NORTH CRESTFIELD LN. 208A	RAYENCREST DR. 329B RAYENWOOD 246B RAYENWOOD 246B RAYENE RD. 244B-245A RAWLINGS ST. 287C BAY LN. 187C	SMITH RD. S. 328D SMITH ST. N. 328D SMITH ST. N. 328D SMITH MORGAN RD.170D SMOKERISE LN. 311C SMOKERISE LN. 311C SMOKEWOOD TR. 331A SMYRNA CT. 265D	
JAMES BLVD, 244AB JAMES CIR. 225C, 228D JAMES DR. 265C, 268D, 330C	LYNNHAVEN CIR. 227D LYNNHURST LN. 286A LYNNLAND TER, 328A LYNNLEN LN. 225B LYNNWOOD AV. 323C LYONS LN. 191A	NORTHERN AV. 2058 NORTHERN CT. 227D NORTHERN HILLS RD. 227B NORTHOATE CIR. 247A NORTH GLEN DR. 227C	RAY JO CIR. 331A RAYMOND CT. 309D READ AV. 305BD READS LAKE ED. 225D READS LN. 2006	SNOOPY LN. #190A 8NOW ST. 285B SOCIAL CIR. 246C SOLAR DR. 247A SOLONON LN. 306B	A service and and a service an
JAMES LN. Z68B JAMES ST. Z65C JAMES TOWN RD. 249D JAMIR LN. 229B JAN DR. 369A	LYSTRARD, 251A LYTLESE, 286A "M" MABEL 5T, 285D-286C	NORTH HILL LN. 227G NORTH LAND LN. 269A NORTHMONT RD. 207D NORTHMOP ST. 247G NORTHMOP ST. 247A	REBEL RD.E. 327D REBEL RD.E. 347C REBEL RD.W. 347C RED ST. 306A RED BUD AV. 369A	SOMERVILLE AV. 2858 SOMERVILLE ST. 2858 SONGA DR. 265C BOUTH AV. 3078,364D SOUTH DR. 244A SOUTH BT. 244B	
JANE CT. 224D JANET DR. 368A JANET LN. 368A JANET RD. 368B JANE MANOR CIR. 168B	MABRY PL. 246A MACHINE BT. 305D MACKAY DR. 310D MACKEY AV. 330B MACK SMITH RD, 318AD, 348BC	NORTHSHORE DR. 249C NORTHSIDE DR. 309D NORTHUMBERLAND LN. 291C NORTHLDR.W. 244B NORTHVIEW AV. 327B	REDBUD DR. 369A REDDING RD. 246C RED FOX LN. 229C REDLANDS DR. 246C, 269C RED GAK DR. 246C RED ROAK DR. 246C	SOUTH TR. 327B SOUTH ACCESS RD. 268D SOUTH ACCESS RD. 267B SOUTH CREEK RD. 267B SOUTH CRESTFIELD LN. 206A SOUTHERN ST. 267A	
JAPONICA ST. 384A JARNIGAN AV. 286A JARNIGAN RD. 310A JARVIS AV. 307B JASON DR. 327B	MACNICHOL LN. 330B MADISON ST. 306AC MADONNA AV. 326B MAE DELL RD. 309B MAGIC MOUNTAIN DR. 331B	NURTHVIEW AV. 52/6 NURTHVIEW AV. 285A NORTHWAIND DR. 285A NORTHWOODS DR. 227A NORTHWOODS VIEW 227A	RED RIDING RD. 344A RED ROBIN LN. 330D REDWOOD DR. 330D REECE ST. 366A REED LN. 364D REED S BRIDGE RD. 357D	SOUTHGATE 367A SOUTH LAKE DR. 349D SOUTH YEW ST. 245C SPADEWOOD LN. 250B SPANN CT 769B	
JAYS MILL RD. 388AC JEAN 288A JEANAGA TR. 288C JEANNE LN, 208A, 329A JEFFERSON ST.	MAGNATE LN. 269D MAGNOLIA ST306A, 347A MAHALA LN, 289D MAHLON DR, 351A MAIDEN DR, 327C	NORWOOD AV, 246A NOTRE DAME AV, 327B NOTRE DAME AV, 327B	REES AV, 328A REEEVES AV, 327C REGAL 246C REGENT LN, 190A REID CIR. 311A	SPARKS 6T. N. 370D SPARKS 6T. N. 370D SPEARS 8T. S. 390B SPEARS AV. 265D SPELMAN 309A SPELMAN 309A	
JEFFERY DR. 311A JEFFERY LN, 325D JENKINB RD, 3108D, 330A, 366C JENKINB GRAY RD, 330A	MAIN ST. 305A-306A-307AC MAKER 346D MALCOLM LN. 224D MALETTE RD. 289D MALINTA LN. 269C	OAK 226D, 309A OAK AV, 206A, 287B OAK AV, 327B, 330D	RENEZET DR. 269BD REPUBLIC LN. 229C RESIN LN. 347C RETIG RD. 205A REVERE CIR. 309D REVINGTON ST. 287D	SPENCER CIR. 345B SPENCER 8T. 205C, 349D SPORTSMAN DR. 231C SPRAYNER TER. 324D SPRIGG ST. 327B	
JENNIFER DR. 311A JENNINGS LN. 328D JERSEY FIKE 284D-289A JERSE CONNER LN. 309B JESSE CONNER RD. 309B JEWELL RD. 250C	MANA LN, 327C MANCHESTER DR, 246D MANNING ST, 283B, 324C MANNING ST, 2, 285B MANNING ST, W, 245B	OAK LN. 221A OAK PL. 307A OAK ST. 185C, 206C, 244B, 286C, 30Ab-307A, 324D	REVOLUTIONARY LN, 229C REYNOLDS DR, 368B RHODA LN, 268B RHODES RD, 310C	SPRING 205D, 328C SPRING RD, 265D SPRING ST, 145C, 225BD, 285B, 265A, 285D, 346B, 366B SPRING CREEK RD, 328A	TITIBILLEGAL TO COPY OR REFROOMCE BY ANY METHOD FOR ANY PURPOSE
JEWELL ST. 363D JEWISH CEMETERY RD, 265B JOACK LN, 227C JOCE CIR, 345B	MANOR DR. 307D MANUFACTURER'S RD. 785A MAPLE 327A, 269C MAPLE AV. 524B MAPLE LN.	330D, 1468 - 347A, 365C OAK ST. E. 346A OAK ST. W. 366AB OAK BURR DR. 284B	RICARDO LN. 190C RICHARD AV. 247D RICHARDSON ST. 324B RICHLAND DR. 198B RICHLAND DR. 198B RICHMOND CIR. 347B RICHMOND ST. 346A	SPRINGCREST DR. 1888 SPRINGDALE 1050 SPRINGFIELD RD. 1688C SPRINGFIELD ST. 168A SPRING GARDEN LN.	Champion Map
JOCELYN DR. 269D JODY LN. 310A	327A, 347D, 367B MAPLE RD, 267B	GARDALE AV. 328C GAREN TR. 330B GAR FOREST IN 3884	RICKY DR. 308A RICKY DR. 308A RIDDLE ST. 347C	SPRING LAKE RD. 347B	Corporation O

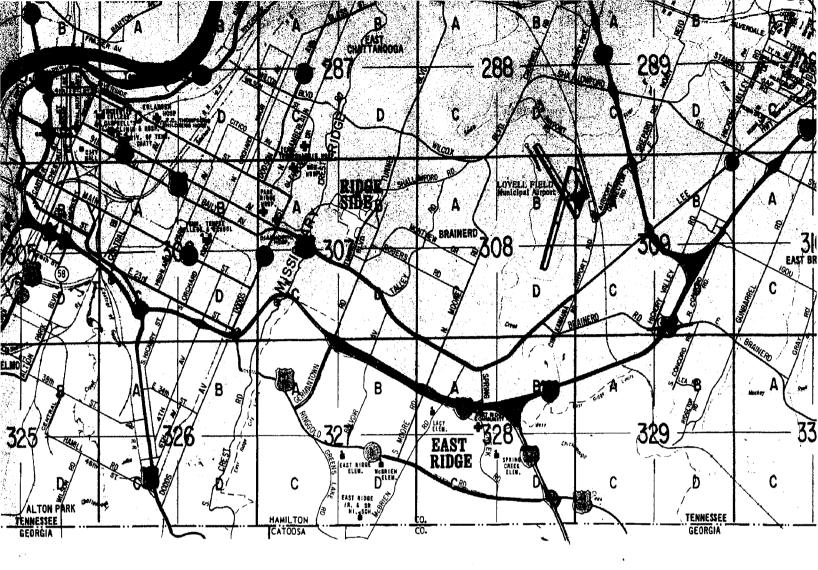
. -.





					SPRUCE ST. JOAN, HOA				· Party Block British		
JOHNSON DR. 1 JOHNSON RD.168C, 38	547C	MARGARET LN. 5878 MARGARITE 3264	OAKTREE DR. 2448	RIDGE BAY DR. ZIDAC	SPRUCE ST. N. 244B		REVISED 1985	合的科学和文化			
364D, 3	3850	MARGIE ST. 2864	DAKWOOD AV. 246C	RIDGECREST 249A RIDGECREST DR. 267B	SPRUCE ST.S. 244B SPURLING DR. 208B			自己的法律的法律		N J V	10 march 10 m
JOHNSON ST. JOHNSON PIKE AV.	3050 325a	MARIA ST. 208/ MARIETTA ST. 2380	OAKWOOD AV. N. 347A	REDUEFIELD CIR. 327C	STAGG RD. 226D			1.49 46 19 19 19 19	1.10	INTE	
JOHNSTON AV.	2.86 D	MARLION DR. 5090		RIDOĽLAKE RD. 229A RIDOĽLAND RD.	STALLION LN. 250C STANCIL RD. 348A				A7	× h /	
JOHNSTON TER. 3	247C	MARILYN CIR. 5710	268D, 269AC	365C-384B	STANDINES DR. 268A	Δ		A		Le Provincia de Composition de Compo	
	364C	MARIMONT ST. 3090 MARINA DR. 2484	OAKWOOD LN. 266C	RIDUEMONT DR. 287C BIDUE POINT RD. 229C	STANLEY DR. 349A STANLEY ST. 306B	~				1 1 1 1 1 1 1	
JOHNER HOT	30A	MARION 3180	OCALA DR 7478	AIDGEROCK DR. 229C	STARBOARD DR. 248B				X	$\nu \nu$	1.11
	346 B 287 D	MARION CIR. 2460 MARION ST. 3660	OCEE AV. 288D	RIDGE SHADOW CT. 229C	STARLITE 208D		2/			r / /	
JONI CIR.	247A	MARK CIR. 384E	OCCELAT. ZETAB	RIDGESIDE RD. 307B RIDGETOP DR. 329B	STATE ST. 126C STATE LINE RD.			1		ر متر من ا	2000
JOSELIN LN.	246C 190C	MARK DR. 3481 MARK LN. 2891	OCONECHEE CIR. 246D	RIDGE TR. RD.1698 - 170C	225D-327D-328D		283 - 🟭 🔨			.	
JOSE PH TER.	90C	MARKET 309A	OCONECHEE IK. 246D	RIDGE TR, RD, E. 190AB RIDGEMOORE DR. 225A	STRAWBERRY LN. 2478			Pan Ger	T 79 . III		15
JOYCE AV. 2	160	MARKET ST. 2851 MARKET ST. N. 2851	Q (LELL ST. 324C	RIDOEVALE AV. 307B			72	I GM	.) <i>s</i> / 79 00		197 C.
	145D 288C	MARKET ST. N. 2851 MARK TWAIN CIR, 2880	O'GRADY RD. 284C	RIDGEVIEW CIR.	STANDIFER GAP RD. 289D-290D		i A ≊ A3		V 7 🔳		SI 12
JUBILEE DR. 3	SORD	MARKLOW DR 226D-2270		228B, 349C RIDGEVIEW RD. 228C	STANFIELD ST. 287C	^	6	177 P	AC In the ATT when the		
	349D 267C	MARLBORD AV. 327BC MARMONS DR. 251/	OHIO 257A	RIDGEWAY 307C		C	/ U	6	Karata 📕 🔤 🖓 🖓 🖓		
JUDY'S LN.	:84D	MARGMEDE LN. 2900	OHIO AV. 244A	RIDGEWAY AV. 245A RIDGEWAY DR. 226D				Co. Avalar			
	346A 330C	MARPORT DR. 2871	OKLAWAHA AV. 347D	RIDGEWAY TER. 245C			- I - A S S S	a 4	N		
	207B	MARSH LN. 227		RIDGEWOOD 265B RIDGEWOOD ST,	ь. К		이 이 이 이 아이가 있는 것이 아이가 있었다. 이 아이가 있는 것이 아이가 있었다. 것이 아이가 있는 것이 아이가 있었다. 것이 아이가 있는 것이 아이가 있었다. 것이 아이가 있는 것이 아이가 있는 것이 아이가 있는 것이 아이가 있는 것이 아이가 있었다. 것이 아이가 있는 것이 아이가 않아. 것이 아이가 있는 것이 아이가 않아. 것이 아이가 있는 것이 아이가 있는 것이 아이가 있었다. 것이 아이가 있었다. 것이 아이가 있었다. 것이 아이가 있었다.	9 NY 12	1)- 🔲 🔪	1XI 2000 (c) 1	
JULIAN RIDGE RD.	331A	MARSHALL AV. 226	3 3269	265B, 345B	1-	1	المسر ا	>		\mathbb{P}	
	289D 329A	MARTHA AV. 328/ MARTIN RD. 2450-367/		RIGGINS DR. 389D	1						
	327C	MARTIN ST. 287	OLD BRITAIN CIR. 291C	RIGHTON LN 269C RIGHTWAY AV. 306C	4	1 1		than I li	•		
		MARVIN LN. 344. MARY LN. 347D, 385	OLD CAR LINE RD, 146D	RINGCOLD 306D	1				지원 이 지 않는		3 11
KAMIN RD.	228A	MARY ST. 366.	A	RINGGOLD RD. 327D RIVER 249B	1.	8	1 1		189 4 - 1997 - 1997		
	1680	MARY ANNA DR. 327	OLD COUNTY PD 170D	RIVER ST. Z85BC	i7	2		LIPY SA 7			
	330C 307B	MARY HALL LN. 269 MARYLAND 325	OLD CURTAIN POLE	RIVERBEND 227C RIVERBEND RD. 283B	14	1 200	B 🖬	Dia Ag			
KATHRYN CT.	311C	MARYLAND AV. 244	B AD. 286B OLD DALLAS RD. 266C	RIVER CHASE RD. 229C	- 44					CD WASCAS	
	284D 330C	MARYLAND CIR, 326D. 327	OLD DAYTON 201C	RIVERCREST DR. 266B	50	67				HENTAR	
KEERLE ST.	328C	MARYLAND DR, 327	B OLD DRITED TIME	RIVER FRONT PRWY. 285C	٠	12	TIFTONIA				
REITH ST.	285B 184D	MARYLAND ST. 265 MARYLIN 308	OLD DIXIE HWY. 349A	RIVERGLADE DR. 250A	, T	Kama .	707		r 9, 1000		
	2046	MARY AGNES DR. 145	D OLDE MILL LN. 208C	RIVER HILLS CIR. 266B RIVER HILLS DR. E. 276B							~~~~~~~~~~~~~~~~~~~~~~~~~~~~~~~~~~~~~~
KELLEY ST. N.	306B	MARY DUPREE DR. 309	OLD FERRY RD. 1010	RIVER HILLS DR. S. 266B	: 1			L/1888 A. (PAT369/			(58
	306 D 364 D	MASON DR. 265D, 327 MASON HILL DR. 389	A OLD CERVILLED	RIVER HILLS DR. W. 266B		7 🔨		MAX SCH	1.1		
KELLY RD.	310B	MASSENGALE RD, 303	B OLD OF REAL OF THE	RIVERMONT DR. 266B	ł					S. 1 1 1 2	
KELLY ST. Kelly's ferry rd	346C	MASSENGULL RD. 349 MASSEY RD. 344		RIVERMONT PL. 266B	i.	- · · ·	YG COMINGS	all and have			Y #
241A, 30	03C D	MASTERS CT. E. 228	B OLD HIRSON PIKE	RIVER OAKS RD. 250D RIVER POINT RD. 244A		<u> </u>		1 ST / T 1988	No. of Concession, Name		/ 📐 🌱 🛛
RELSEY DR.	3478	MASTERS I.N. 228	OLE HOMESTEAD DR.	RIVERSIDE AV. 285A				Y/ / > 200	FALLS		
	331C 1078	MASTERS RD. 228 MASTERSON AV. 189	M - 383A	RIVERSIDE DR. 286CD	i f	i (W/// \$1			
KEMP OR.	308C	MATHES LN. 244	OLD LAFAYETTE RD. 367A	RIVERSIDE LN. 267C RIVERVIEW AV. 266D	1'			In ANATON	2 DOGA		
	28713	MATLOCK 205 MATTHEWS DR. 328	" OFD HOULDOL WRYP	RIVERVIEW RD. 268AD	I	No		CHEMANDOON			1500
KENMOOR DR.	3298	MAUDE ST. 286		RIVERVIEW OAKS RD, 286B	i	- All and the second se	MINGS SI				Sold I
KENNOOR LN. KENNOOR TER.	329B 329B	MAULDETHERD, 246 MAXWELL 207	OLD MISSION RD, 108C	RIVER VISTA DR. 286A	1		A Rell			J. EL	HORY
KENNER ST	226D	MAXWELL RD, 328	C OLD GER PD 2471	RIVERWINDS LN. 229B ROANOKE AV. 287C	1	¥				Rallwe	- E 30 1
KENNINGTON HILLS	2088.	MAY CIR. 227 MAY RD. 190	C OLD PINEVILLE RD265C	BOBBIN ANN LN. 167B	i i						
	169.0	MAY RD. 190 MAY ST. 285B, 286B, 146		ROBBINS AV. 287C		∧ //					/ ₽
	247C	MAYER ST. 225	C 304 D, 326 B. 327A	ROBERSON RD. 140A ROBERTA DR. 345D	1	- Ay N	9/1				
	2852) 2853)	MAYFAIR AV, 3270.328 MAYFAIR AV, N. 328	OLD SCRUGGS RD, 349A	ROBERTA ST. 347A							'/\#
KENT DR.	3etC	MAYFAIR AV. S. 328	A OLD STAGE PD. 1946	ROBERTE, LEE ST. 367A ROBERTS 170A		0.5%2322					1 13
KENTON DR. KENTUCKY AV.	327B	MAYFIELD LN. 227 MAYWOOD LN. 269	0 2419	ROBERTS DR. J67A	1				A AN AN AR		フヘビゼ I
24421.	3250	MCAFEE RD. 347	C OLD WAUHA" CHIE	ROBERTS RD. 248B ROBERTS ST. 306B			CAL FH-A	Same I	1 68 31 1 1 38		
KENWOOD AV.	3080	MCARTHURST, 288	A 19KE 304D-305C	RONGRISSI, 1878	1	- /				s s	
	308C 269D	MCBRIEN RD, 327 MCCAHULL RD,	OLIVEST. 287AC	ROBERTS MILL RD, 167C	1					87 37	
KERR ST. 3050.	347C	221 B. 241		ROBIN CIR, 365D ROBIN DR, 290C			- Ⅰ//////、▲選		MIN	T 7	
	331C 311A	MCCALL RD, 328D, 344 MCCALLIE AV. 285	014511 414 205/5	ROBIN DR. 290C ROBIN LN, 290C, 566D	1						: } n
	244P	MCCALLIE AV. 285 MCCALLIE LN. 344	OMALEE CIR, 308P	ROBINHOOD TH.					5 8 8 8 8 8) / U
KEY HULSE BD,	205D	MCCALLIE PL. 307	O'NEAL PD. 247A O'NEAL ST. 30/A	244H, 344B ROBINSDALE LN. 246A		1					
KEY WEST AV.	148A	MUCARTYRD, 288 MCCLEAN ST. 205	ONTARIOST.W. 265B	ROBINSON 306C	7		$H^{\uparrow}/ \rightarrow m$		8 (66)		AL TON PA
KILDARE AV.	265B	MCCLURE TER. 200.	A ONYX DR. 227A	ROBINSON DR. 310A BORINWOOD DR. 269C						A	ALIONI
KILMER	307A	MCCONNELL LN, 307.	A OOLETEWAH RD. 371C	ROBINWOOD DR. 269C	r .		HAMILTON				TENNESSEE
									T WALKE	R CO.	GEORGIA






Map of



Hamilton County, TN Including: Cleveland • Collegedale

Including: Cleveland • Collegedale Ft. Oglethorpe • Lakesite Lookout Mountain • Red Bank • Rossville Signal Mountain • Soddy Daisy • Walden




Map of

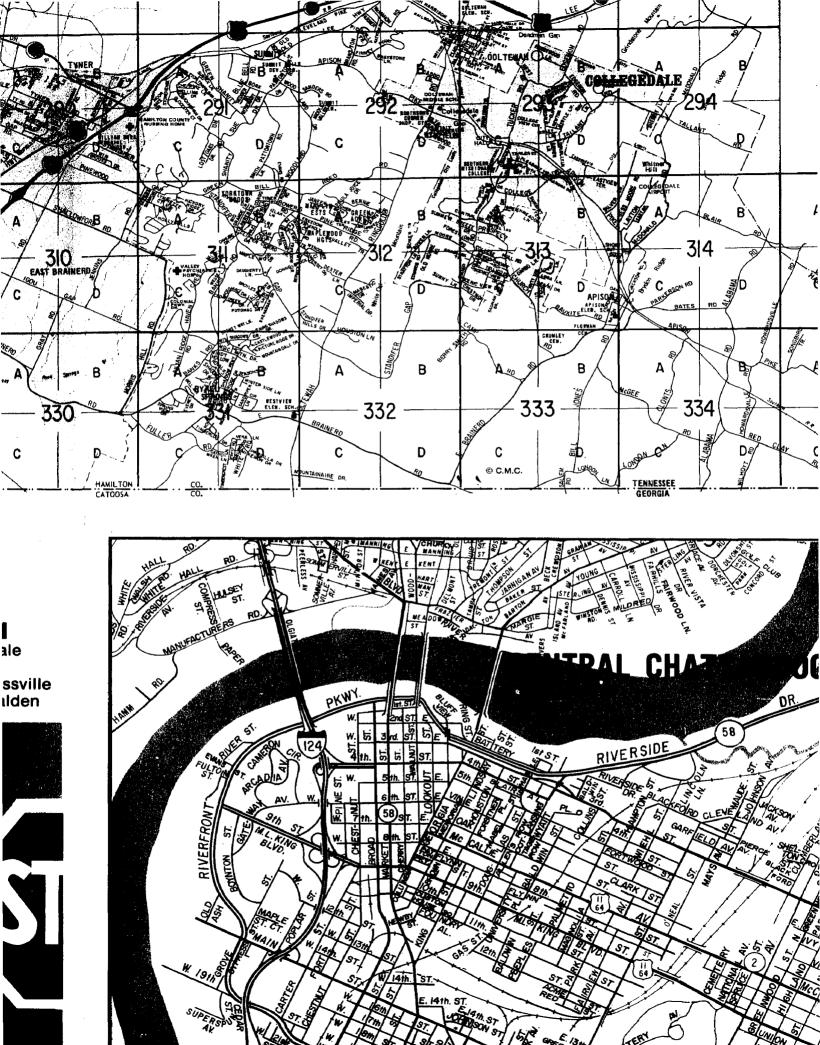


Hamilton County, TN Including: Cleveland . Collegedale

Including: Cleveland • Collegedate Ft. Oglethorpe • Lakesite Lookout Mountain • Red Bank • Rossville Signal Mountain • Soddy Daisy • Walden



.

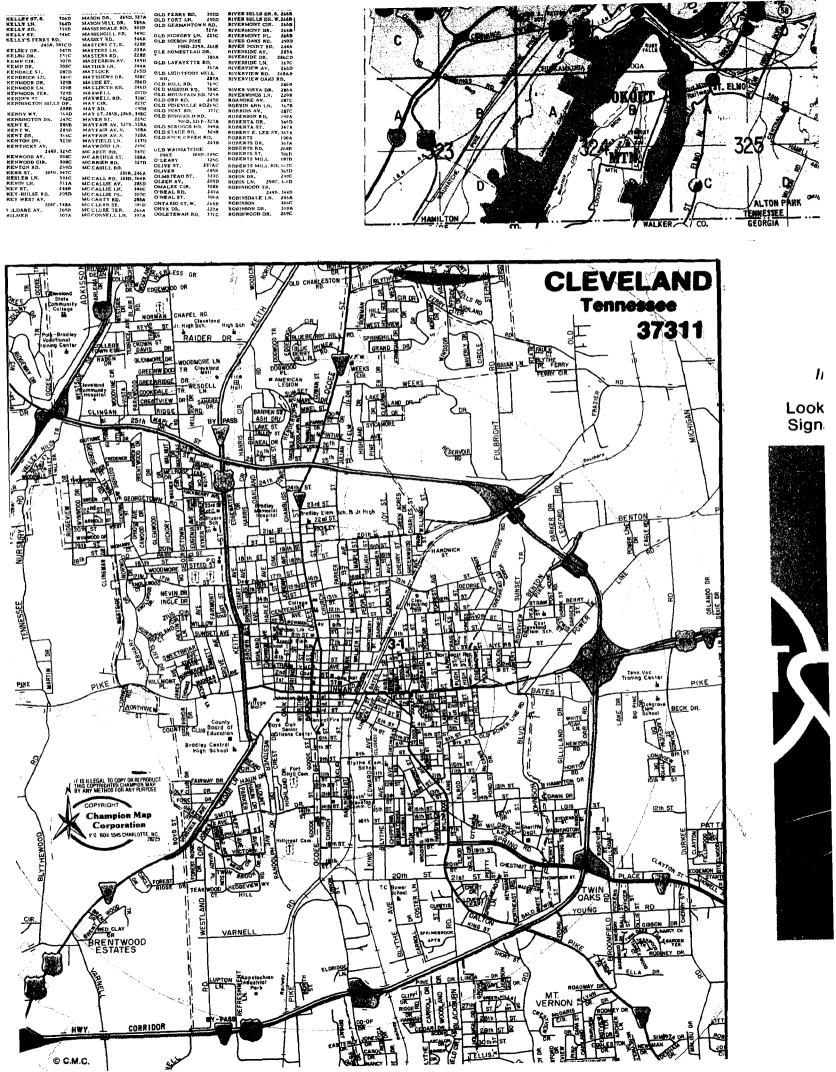


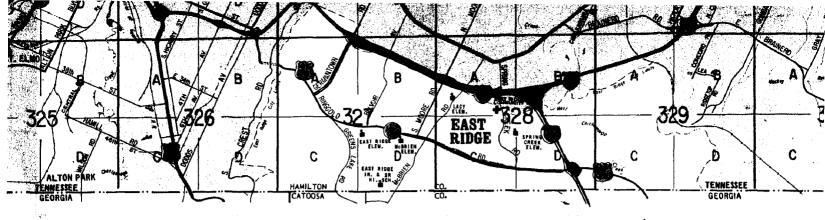
TER

13m

·

·






Map of



Hamilton County, TN Including: Cleveland • Collegedale

Ft. Oglethorpe • Lakesite Lookout Mountain • Red Bank • Rossville Signal Mountain • Soddy Daisy • Walden





1001 Market Street Chattanooga, Tennessee 37402 Telephone (615) 756-2121 Map of



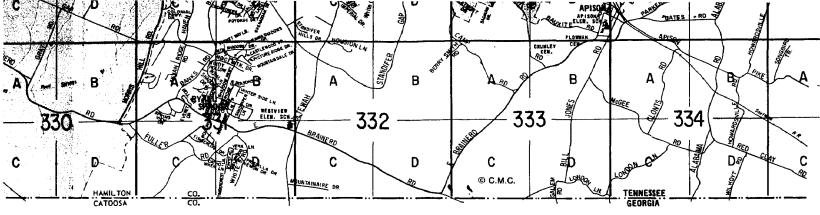
Hamilton County, TN Including: Cleveland . Collegedale Ft. Oglethorpe . Lakesite

Lookout Mountain • Red Bank • Rossville Signal Mountain • Soddy Daisy • Walden

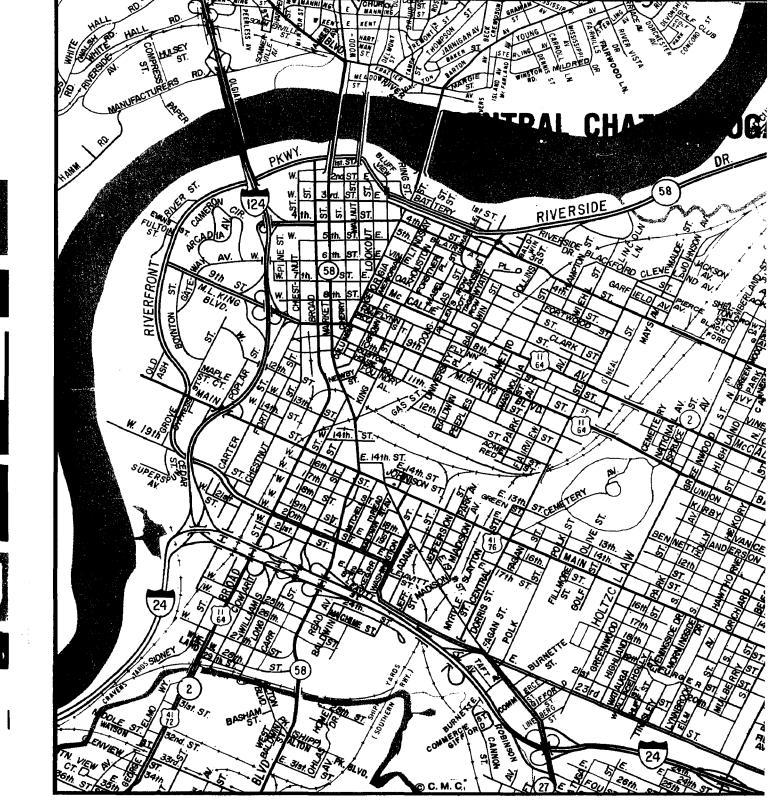


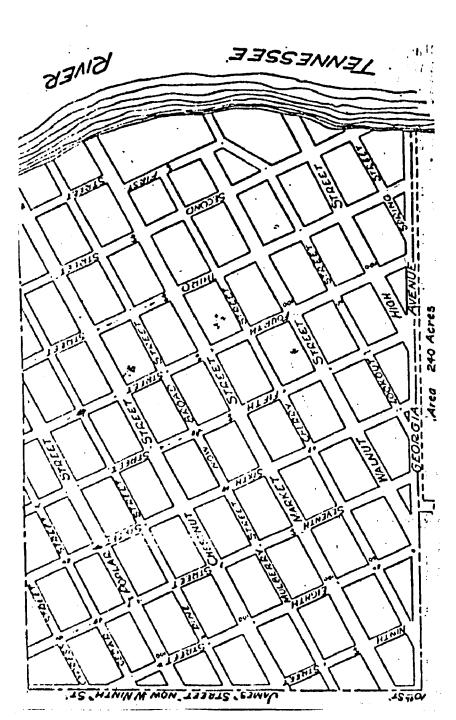


1001 Market Street Chattanooga, Tennessee 37402 Telephone (615) 756-2121







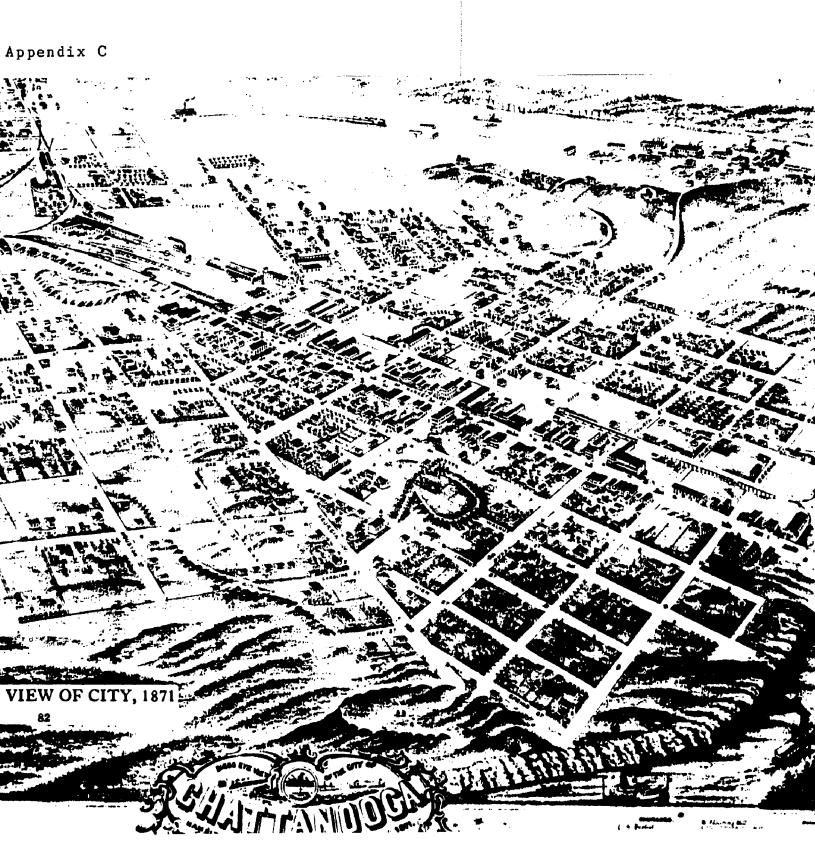


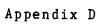
a xibnsqqA

.

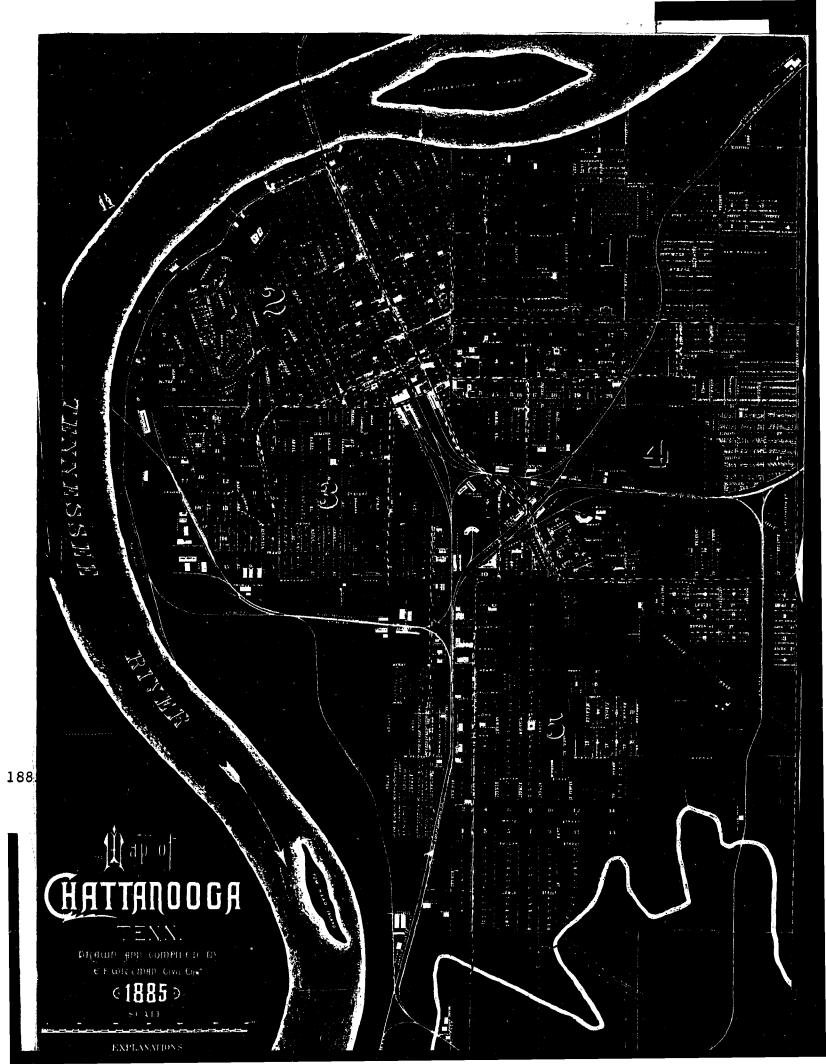
Appendix C











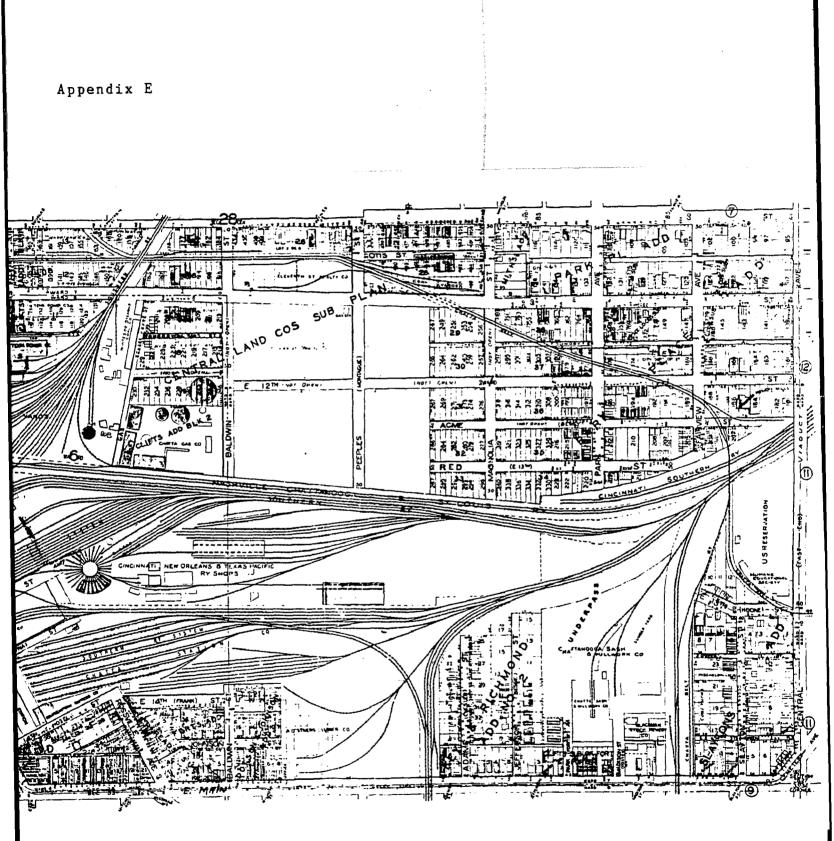
· · · · ·

·



Appendix E

1928 plat map



.

·

WORKS CITED

- "Actor Clift's Father Guest at Civitan Club." <u>Chat-</u> <u>tanooga Times</u> 31 Dec. 1955: 3.
- Acts of the State of Tennessee Passed at the First Session of the Twenty-Seventh General Assembly for the Years 1847-8. Jackson: Gates and Parker, 1848.
- Allen, Penelope Johnson. "Leaves from the Family Tree . . Callaway." <u>Chattanooga Times</u> 10 March 1935: 12.
- ---. "Leaves from the Family Tree . . . Cleage." Chattanooga Times 21 Jan. 1943: 6.
- ---. "Leaves from the Family Tree . . . Hooke." Chattanooga Times 1 April 1934: M6.
- ---. "Leaves from the Family Tree . . . Johnson." Chattanooga Times 12 April 1936: M6.
- ---. "Leaves from the Family Tree . . . Whiteside." Chattanooga Times 3 June 1934: 7.
- Algeo, John. "From Classic to Classy: Changing Fashions in Street Names." <u>Names</u> 26 (1978): 80-95.
- "Amnicola--Riverfront Hearing Monday." <u>Chatta-</u> <u>nooga News-Free Press</u> 24 May 1968: 5.
- Armstrong, Zella. "Cameron Hill Government Should Be Located on Reservoir." <u>Chattanooga News-Free</u> <u>Press</u> 12 April 1957: 10.
- ---. "Col. Clift Acquired Early Properties from State for One Cent Per Acre." <u>Chattanooga News-Free</u> Press 5 Sept. 1955: 3.
- ---. <u>Notable Southern Families</u>. 6 vols. Baltimore: Genealogical Pub. Co., Inc. 1974.
- ---. "Sight [sic] of Reynolds Ramsey's Home to be Marked." <u>The Lookout</u> 1 April 1933: 4.

- ---. <u>The History of Hamilton County and Chattanooga</u>, <u>Tennessee</u>. 2 vols. Chattanooga: Lookout Pub. Co., 1931.
- Atlas of the City of Chattanooga, Tennessee from Official Records, Private Plans, and Actual Surveys. Philadelphia: G. M. Hopkins, C. E., 1889.
- "Biographical Sketches of the 100 Men Who are Esteemed and Have Done Much for Chattanooga.," <u>Chatta-</u> <u>nooga Times</u>, souvenir ed. 8 Dec. 1892: 2-7.
- "Boyce Street Preserved Name of One Pioneer Chattanoogan." <u>Chattanooga Times</u> 10 July 1912: 8.
- Brading, Arthur G. "Looking Backward." <u>Chatta-</u> nooga Times 20 Dec. 1966: 8.
- Brown, J. P. "These Men Were Outstanding in History of Cherokee Nation." <u>Chattanooga Times</u> 18 Sept. 1938, sec. 3: 7A.
- Bryant, Margaret M. "After 25 Years of Onomastic Study." <u>Names</u> 24 (1976): 30-55.
- Case, Halbert B., ed. <u>Charters, Municipal Laws and</u> Ordinances of the City of Chattanooga from 1838 to 1882. <u>Chattanooga: Commercial Job</u> Office, 1882.
- Chancery Court Minutes: 1864-1866. Nashville: The Tennessee Historical Records Survey, 1940.
- "Charles A. Leavitt." <u>Chattanooga Times</u> 7 May 1930: 3.
- Chattanooga Chamber of Commerce Manual. Chattanooga: n.p., 1897.
- "Chattanooga Choo-Choo Returns Home on Track 29." <u>Chattanooga News-Free Press</u> 30 May 1973, sec. supplement: 1.
- Chattanooga City Directory 1880. Chattanooga: Norwood, Kline, and Co., 1880.
- <u>Chattanooga City Directory 1923</u>. Chattanooga: Connelly Directory Co., 1923.
- Chattanooga City Directory 1922. Chattanooga: Connelly Directory Co., 1922.

- "Chattanooga Grows up out of Wilderness by the Bend of a River." <u>Chattanooga Times</u> 20 Sept. 1938: 10-13.
- "Chattanooga in Mourning." <u>Chattanooga Times</u> 27 April 1916: 1.
- "Chattanooga: The Future Great Iron Manufacturing City of the South." <u>Daily Times</u> 28 Feb. 1873: 2.
- <u>Chattanooga Up-to-Date</u>. Chattanooga: Chattanooga Printing and Engraving Co., 1908.
- <u>City Directory of Chattanooga and Suburbs</u>. Chattanooga: G. M. Connelly and Co., Pub., 1904.
- City Directory of Chattanooga and Suburbs. Chattanooga: G. M. Connelly, Pub., 1907.
- <u>City Directory of Chattanooga and Suburbs 1899</u>. [Chattanooga]: G. M. Connelly and Co., Pub., 1899.
- City Directory of Chattanooga and Suburbs. N.p.: G. M. Connelly, Publisher, 1907.
- City Directory of Chattanooga, Tennessee 1897. Chattanooga: G. M. Connelly, 1897.
- "City is Shocked over Passing of Commoner." <u>Chat-</u> <u>tanooga Times</u> 27 July 1925: 3.
- "City Reverses, Renamed Ninth Street for King." <u>Chattanooga Times</u> 15 July 1981: A1.
- "Clift Land Suit Finally Settles." <u>Chattanooga</u> <u>Times</u> 5 Jan. 1956: 3.
- Collins, J. B. "City with Plans." <u>Chattanooga</u> <u>News-Free Press</u> 17 Jan. 1962: 23.
- Cook, Ada George. "Bottleneck Broken Early Last Night." <u>Chattanooga News</u> 7 May 1926: 1-2.
- Courtney, Richard Sterling. <u>The History of the First</u> <u>Baptist Church from 1840 to July 24, 1966</u>. ts. Clipping File. Chattanooga-Hamilton County Bicentennial Library.
- Cravens, Jesse. "Robert Cravens--Pioneer and Manufacturer." <u>Chattanooga Times</u> 6 April 1911: 8.
- "C. D. Clark is the Lucky Man." <u>Chattanooga Times</u>. 18 Dec. 1894: 1-2.

- Davidson, Levette J. "Street Name Patterns in Denver." <u>Names</u> 2 (1954): 46-50.
- "Death Claims Thedore Richmond." <u>Chattanooga Times</u> 17 May 1916: 3.
- "Death Comes to Z. C. Patten at 'Ashland.'" <u>Chatta-</u> <u>nooga Times</u> 21 March 1925: 1.
- "Death of a Pioneer." <u>Chattenooga Times</u> 26 Jan. 1908: 3.
- "Death of One of Chattanooga's Oldest Citizens." <u>Chattanooga Times</u> 23 March 1889: 2.
- Deed Book D, 1838-1841. [Nashville]: The Tennessee Historical Records Survey, 1937.
- Deed Book Indexes for Hamilton County, 1799-1928. 41 vols. Manuscripts Collection. Local History Dept., Chattanooga-Hamilton County Bicentennial Library.
- Deed Book of Hamilton County. 151 vols. Manuscript Collection. Local History Dept., Chattanooga-Hamilton County Bicentennial Library.
- Diary of Miss Josephine H. Hooke: Aug. 30, 1863-April 29, 1864. [Nashville]: The Tennessee Historical Records Survey, 1938.
- Dictionary of American Biography. Ed. Allen Johnson and Dumas Malone, et.al. 11 vols. New York: Charles Scribner's Sons, 1931.
- Directory: Chattanooga Public Schools, 1921-1922. Chattanooga: n.p., n.d.
- Directory of Chattanooga, Tennessee 1885. Chattanooga: C. W. Norwood and Co., 1886.
- Directory of Chattanooga, Tennessee, 1886-7. Chattanooga: Norwood, Connelly and Co., Pub., 1887.
- Directory of Chattanooga, Tennessee 1890. Chattanooga: Connelly and Fais, 1890.
- Directory of Chattanooga 1895. Chattanooga: Connelly and Fais, Pub., 1895.
- East Tennessee: Historical and Biographical. Chattanooga: A. D. Smith and Co., 1893.

- Exum, Kinchen. "Chattanooga Plat, 1839." <u>Chatta-</u> nooga News-Free Press. 3 Aug. 1969: 3.
- ---. Personal Interview. 15 Sept. 1986.
- "F. T. Hampton is no More." <u>Chattanooga Times</u> 20 Oct. 1907: 3.
- "Family Record from the Ochs Family Bible." ms. Family File. Chattanooga-Hamilton County Bicentennial Library.
- Fannin, A. B. Letter to T. Fort. 20 Sept. 1812. Fort (Tomlinson) Family Papers. Chattanooga-Hamilton County Bicentennial Library.
- ---. Letter to T. Fort. 23 Sept. 1812. Fort (Tomlinson) Family Papers. Chattanooga-Hamilton County Bicentennial Library.
- Fannin, M. L. Letter to Tomlinson Fort. 26 Sept. 1824. Fort (Tomlinson) Family Papers. Chattanooga-Hamilton County Bicentennial Library.
- Fonde, Major Henry. Letter. <u>Chattanooga Times</u> 20 Dec. 1908: 1.
- Fort, Kate Haynes. <u>Memoirs of the Fort and Fannin</u> Families. Chattanooga: MacGowan and Cooke Co., 1903.
- Fort, Louise. "Spring Water Subject of Nostalgic Memories." <u>Chattanooga Times</u> 15 Jan. 1950: 29.
- Fort, Louise and Keith Fort. "Elegant Ghosts of East Terrace Being Driven Underground by Bulldozers." <u>Chattanooga Times</u> 20 July 1959: 3.
- "Forts That Once Bristled Here." <u>Chattanooga Times</u> 18 Sept. 1939: 10.
- Frank, Judy. "South Market Gets Honorary Designation 'Choo-Choo Boulevard.'" <u>Chattanooga Times</u> 29 July 1982: B1.
- "Funeral Services for Mrs. Kate Foster Wiehl." <u>Chattanooga Times</u> 6 Feb. 1934: 3.
- Gaston, Kay. "A Walk through Fort Wood." <u>Chatta-</u> <u>nooga News-Free Press</u> 29 Oct. 1979: L1.
- "Georgia Loses Latest Effort to Block City." <u>Chat-</u> <u>tanooga News</u> 22 May 1926: 1.

- Gibson, Springer. "Bulldozers Work on Cameron Hill." Chattanooga Times 14 March 1964: 1.
- ---. "CHA to Open Bids Sept. 6 for New Gateway Streets." Chattanooga Times 15 Aug. 1961: 2.
- ---. "94 Feet of Cameron Hill Appears Sure to Come Off." Chattanooga Times 20 April 1962: 1.
- Govan, Gilbert. "Of Books and Writers." <u>Chattanooga</u> <u>Times</u> 28 Nov. 1965: 14.
- ---. "Over my Shoulder." <u>Chattanooga Post</u> 28 Nov. 1968: 4.
- Govan, Gilbert E. and James W. Livingood. <u>The Chat-</u> <u>tanooga Country 1540-1976: From Tomahawks to</u> <u>TVA.</u> 3rd ed. Knoxville: Univ. of Tenn. Press, <u>1977</u>.
- Gray, Randall. "Past, Present, Merge at Patten Parkway." <u>Chattanooga News-Free Press</u> 8 Feb. 1981: Gl.
- Hale, Will T. and Dixon L. Merritt. <u>A History of</u> <u>Tennessee and Tennesseans</u>. 8 vols. Chicago: The Lewis Pub. Co., 1913.
- Hargrove, Z. B. Letter to Dr. Tomlinson Fort. 31 Dec. 1838. Fort (Tomlinson) Family Papers. Chattanooga-Hamilton County Bicentennial Library.
- Hatcher, Geoge Edmund. "Feat Thrilled City in 1884." Chattanooga Times 18 Nov. 1934: M1.
- ---. "Park Dedication in '95." <u>Chattanooga Times</u> 9 Sept. 1938: 4D.
- Heiner, Paul A. <u>Chattanooga: Yesterday and Today</u>. 4 vols. Chattanooga: Heiner Printing Co., 1965.
- "Historic Points in and around the City of Chattanooga." <u>Chattanooga Times</u> 18 Sept. 1895: 3.
- History of Tennessee from the Earliest Time to the Present; Together with an Historical and Biographical Sketch of Hamilton County, Besides a Valuable Fund of Notes, Original Observations, <u>Reminiscences, Etc., Etc.</u>. Nashville: The Goodspeed Pub. Co., 1887.
- History of the Sixth Circuit: A Bicentennial Project. N.p.: n.p., [1977?].

the second s

- Hixson, Fred. "Group in 1819 Met in Tavern, Set up County." <u>Chattanooga Times</u> 18 Sept. 1938: 16.
- Hooke, Robert. Letter to Mrs. Chas. R. Hyde. 3 Sept. 1915. Clipping File. Chattanooga-Hamilton County Bicentennial Library.
- Houts, Buddy. "Whiteside Street 'Mystery' Solved--Its Broad Street." <u>Chattanooga News-Free Press</u> 28 Jan. 1968: 65.
- "In Ye Good Olden Time." <u>Chattanooga Times</u> 19 Jan. 1908: 4.
- Jackson, Sarah Evelyn. "Place-Names in Ashe County, North Carolina." <u>Names</u> 26 (1978): 96-105.
- Jones, Joseph. "Street-Names of Palo-Alto, California." <u>American Speech</u> 7 (1932): 273-77.
- "Judge Clark is No More." <u>Chattanooga Times</u> 16 March 1908: 1-2.
- "Judges Portraits are Unveiled Here." <u>Chattanooga</u> <u>Times</u> 23 March 1948: 2.
- Kelley, Margaret. "Unveiling a Jewel of a House." Chattanooga News-Free Press 10 Feb. 1980: K8.
- Lake, Zeke. "Chattanooga's Harlem--On 9th Street." Chattanooga Times 20 Sept. 1952: M1-2.
- ---. "On East Ninth: It's a Fancy Thoroughfare Now." <u>Chattanooga Times</u> 4 Oct. 1942: M2.
- Lauderdale, Charles J. <u>The Lauderdales of Scotland</u> <u>and American 1056-1936: We are One</u>. Joplin, Mo: Gahagan Printing Co., 1937.
- "Leavitt--George Elmendorf." <u>Chattanooga Times</u> 21 May 1930: 3.
- Leighly, John. "New England Town Names Derived from Personal Names." <u>Names</u> 18 (1970): 155-174.
- Livingood, James W. <u>A Hisotry of Hamilton County</u> <u>Tennessee</u>. Memphis: Memphis State Univ. Press, 1981.
- McDonald, Emily. "Interested Groups Joining Forces and Dreams to Revive, Revitalize and Preserve Fort Wood." <u>Chattanooga Times</u> 9 May 1976: D9.

- McGehee, Charles Stuart. "E. O. Tade's Freedman's Education, and the Failure of Reconstruction in Tennessee." <u>Tennessee Historical Quarterly</u> 43 (1984): 376-389.
- ---. Personal Interview. 23 Dec. 1986.
- ---. "Wake of the Flood: A Southern City in the Civil War, Chattanooga, 1838-1873." Dissertation University of Virginia, 1985.
- McGuffey, Chas. D. <u>Standard History of Chattanooga</u>, <u>Tennessee</u>. Knoxville: Crew and Dorey, 1911.
- Minutes of the Board of Aldermen, Oct. 7, 1865-Jan. 2, 1869. Bound ms. Manuscript Collection. Local History Dept., Chattanooga-Hamilton County Bicentennial Library.
- <u>Miscellaneous Directory of Chattanooga, Tennessee 1889</u>. [Chattanooga]: n.p., n.d.
- Milton, Alice W. Personal Interview. 16 Sept. 1986.
- Mitchell, Carolyn. "Historic Community Home for City's Famous." <u>Chattanooga Times</u> 7 June 1980: Bl.
- ---. "Urban Renewal for Cameron Hill Called Big Mistake." <u>Chattanooga Times</u> 26 Sept. 1986; B1.
- Moore, John Trotwood, ed. <u>Tennessee: The Volunteer State</u>, 1769-1923. Chicago: S. J. Clarke Pub. Co., 1923.
- Morgan, Barney. "Fort Wood--Area that Wouldn't Die." Chattanooga Times 7 June 1980: B1.
- "Necrology: Some Citizens of Chattanooga in 1878 Who Have Died." <u>Chattanooga Times</u> 1 July 1903, annual supp., 23.
- "New Names of Streets Published First Time." <u>Chattanooga</u> <u>Times</u> 2 Jan. 1923: 4.
- 1986 Chattanooga Tennessee City Directory. Chattanooga: Rothberger Directory Co., 1986.
- "No More Blair's Alley." <u>Chattanooga News-Free Press</u> 14 Feb. 1966: 3.
- Ordoubadian, Reza. "Rutheford County Onomastics: A Bicentennial Reminiscence." <u>The Proceedings of</u> <u>the Third Lacus Forus, 1976</u>. Ed. Robert J. DiPietro and Edward L. Blansitt, Jr. Columbus, S. C.: Hornbeam Press, Inc., 1976.

- "Parkway's Name to Honor Patten." <u>Chattanooga Times</u> 26 April 1944: 3.
- Parham, Lou L. <u>Parham's First Annual Directory of the</u> <u>City of Chattanooga</u>. Knoxville: Whig and Register Steam Print, 1871.
- Patten, Cartter. <u>Signal Mountain and Walden's Ridge</u>. 2nd ed. Signal Mountain: Walden's Ridge Historical Assoc., 1976.
- Patten, Elizabeth B. <u>A History of Summertown</u>. ts. Chattanooga-Hamilton County Bicentennial Library, 30 Aug. 1953.
- ---. "Chattanooga." <u>Chattanooga: The Hills of Home</u>. Comp. The Garden Club of Lookout Mountain, Inc. privately printed, 1976, 106-27.
- "Patten Estate Buys Keystone for Park Site." <u>Chatta-</u> <u>nooga Times</u> 20 July 1929: 5.
- Patty, Nell Cooke. "Cadets of 1884 Get Three Cheers and a Tiger at Tschopik's Garden." <u>Chattanooga</u> <u>News</u> 18 July 1925: 3.
- "Pierce Leavitt." <u>Chattanooga Times</u>. 28 Jan. 1927: 3.
- Pillsbury, Richard. "The Street Name System of Pennsylvania before 1820." <u>Names</u> 17 (1969): 214-222.
- Plat Book of Greater Chattanooga District. Ann Arbor: Chadwick Map Pub. Co., 1928.
- <u>Plat Book of the City of Chattanooga, Tennessee and</u> <u>Vicinity</u>. Philadelphia: G. M. Hopkins, 1914.
- Pound, Jerome B. <u>Memoirs of Jerome B. Pound</u>. [Chattanooga]: <u>Chattanooga News</u>, 1949.
- Real Estate Plat Book of the City of Chattanooga and Vicinity. Philadelphia: G. M. Hopkins, 1904.
- Register of the Hill's Hotel. Manuscript Collection. Local History Dept., Chattanooga-Hamilton County Bicentennial Library.
- Schawacker, Erwin W., Jr. "Street and Road Names in Chester County, Pennsylvania." <u>American Speech</u> 43 (1968): 40-50.
- "Seizure of Unionist Blackford Here Recalled." <u>Chattanooga News-Free Press</u> 12 July 1981: G1.

- Shepherd, Judge Lewis. "Grotesque War Operations Known as the 'Clift' Wars." <u>Chattanooga Times</u> 17 Dec. 1911, sec. 4: 10.
- ---. "Interesting Scraps of Early Municipal History." Chattanooga Times 7 April 1912, sec. 4: 9.
- Spence, John. "Memorial Plaque is Unveiled Today." <u>Chattanooga Times</u> 22 Feb. 1950: 1.
- Stewart, George R. "A Classification of Place-Names." <u>Names</u> 2 (1954): 1-13.
- ---. <u>American Place-Names</u>. New York: Oxford Univ. Press, 1970.
- ---. Names on the Globe. New York: Oxford UP, 1975.
- ---. <u>Names on the Land</u>. New York: Random House, 1945.
- "Stores Sold on Parkway." <u>Chattanooga News-Free Press</u> 6 June 1973: Al.
- Stout, S. H. "Outline of the Organization of the Medical Department of the Confederate Army and Department of Tennessee." <u>Tennessee Historical Quarterly</u> 16 (1957): 55-82.
- "Supreme Court Writ Halts Opening of Broad Street after Sensational Start." <u>Chattanooga Times</u> 7 May 1926: 1, 3B.
- Surveyor's Book of Hamilton County, Tennessee 1826-1852. Tennessee-Hamilton County Archives: Deed Books. Chattanooga-Hamilton County Bicentennial Library.
- "Uniformity in House Numbers." <u>Chattanooga Times</u> 25 Aug. 1920: 7.
- Van Dyke, Thomas Nixon. "Excerpts from the Autobiography of Thomas Nixon Van Dyke." ts. W. F. McCarron papers. Local History Dept., Chattanooga-Hamilton County Bicentennial Library.
- Vaughn, Elizabeth Lindsay. "Happening to See." <u>The Lookout</u> 4 Aug. 1939: 5.
- "Vivid Story of Siege of Chattanooga Related by Grandma Key to Children." Undated article. Clipping File. Chattanooga-Hamilton County Bicentennial Library.
- Webster, Susie McCarver. <u>Historic City--Chattanooga</u>. [Chattanooga]: privately printed, 1915.

- Wells, Emma M. "Some Early Chattanooga History." <u>The Lookout</u> 31 May 1924: 7-8.
- "West Side Officially Renamed--Winner Gives UC Prize." Chattanooga Times 21 Nov. 1959: 1.
- "Who's the Richest of the Rich? Forbes List Tells." Chattanooga Times 14 Oct. 1986: C10.
- Wiltse, "Chattanooga and Notable Chattanoogans." Chattanooga Times 11 Aug. 1918: 17.
- ---. <u>History of Chattanooga</u>. Bound ts. 2 vols. Chattanooga-Hamilton County Bicentennial Library, 1916.
- ---. "Notable Chattanoogans." <u>Chattanooga Times</u> 1 Sept. 1918: 21.
- Wilson, John. <u>Chattanooga's Story</u>. Chattanooga: <u>Chattanooga News-Free Press</u>, 1980.
- Wooldridge, John. <u>History of Nashville, Tennessee</u>. Nashville: Methodist Episcopal Church, South, Barbee and Smith Agents, 1890.
- "Z. C. Patten Dies at Age 84 after Life of Service." <u>Chattanooga News</u> 21 March 1925: 1.